

ADOT SCENIC ROADS PROGRAM



PARKWAYS, HISTORIC & SCENIC ROADS PROGRAM






PARKWAYS, HISTORIC & SCENIC ROADS PROGRAM

- Program part of state law since 1982 (ARS 41-512 -- ARS 41-518)
- Program administered by ADOT
- Parkways, Historic & Scenic Roads Advisory Committee (PHSRAC)



PHSRAC COMMITTEE

- 6 appointed by the Governor
 - Represent various counties
- 5 from state agencies
 - Arizona State Parks
 - Arizona Historical Society
 - Office of Tourism
 - Tourism Advisory Council
 - ADOT
- Review requests to establish or designate
 - Make recommendations to the State Board
 - Recommend continuation or deletion




PROCEDURES FOR STATE DESIGNATION

For Parkways, Historic and Scenic Roads in Arizona


Steps include:

- Request, review, documentation, recommendation, implementation, establishment and maintenance review
- Rating process




PARKWAYS, HISTORIC & SCENIC ROADS

- 26 state-designated routes
- Must be uniquely scenic or historic
- Preserve & protect features and resources that define it's character, interest and appeal




QUALITIES FOR SCENIC DESIGNATION

- Vividness
 Memorable visual impression
- Intactness
 Extent landscape is free from visual encroachment
- Unity
 Cohesive unique unified experience




QUALITIES FOR HISTORIC DESIGNATION

- Impact of the Route
 Contribution to the cultural heritage
 of the area
- Historical Contribution
 Significance of exploration,
 settlement &/or development of
 region
- Proximity
 Consider both physical &/or visual access
- Uniqueness
 Relative scarcity or abundance of a given type of historic resource



QUALITIES FOR PARKWAY DESIGNATION

- Meets both Scenic Road and Historic Road criteria
- Controlled access
 - One mile minimum distance
- Space available for:
 - Interpretive area
 - Parking & visitor facilities



ARIZONA SCENIC ROADS MAP









NATIONAL SCENIC BYWAYS PROGRAM

- Began in1991
- Administered by the Federal Highway Administration (FHWA)
- First designations 1996






NATIONAL SCENIC BYWAYS INTRINSIC QUALITIES

Six categories:

- Archaeological
- Cultural
- Historic
- Natural
- Recreational
- Scenic


Must have "regional or national significance"





SIX INTRINSIC QUALITIES

- Scenic
 Beauty, whether natural or human-made
- Natural
 Minimal human disturbance of the natural ecological features
- Historic
 Landscape, buildings, structures
 or other visual evidence of the
 past



SIX INTRINSIC QUALITIES

- Cultural
 Visual evidence of the unique customs, traditions, folklore, or rituals of a currently existing human group
- Archaeological
 Visual evidence of the unique customs, traditions, folklore, or rituals of a no-longer existing human group
- Recreational
 The road corridor is used for recreation



NATIONAL DESIGNATION


- National Scenic Byway
 Has 1 or 2 of the 6 Intrinsic
 Qualities
- All-American Road
 Has 2 or 3 of the 6 Intrinsic
 Qualities
 Be a "Destination Unto Itself"
 Has one-of-a-kind features



NATIONAL SCENIC BYWAYS PROGRAM


For National Designation:

- Nomination application approximately every 3 years
- State designation by the DOT
- Completed Corridor Management Plan




WHAT IS A CORRIDOR MANAGEMENT PLAN?

- A "grass roots" level participation project in which local desires and issues are documented to serve as a planning guide for a statedesignated scenic or historic road
- Includes a vision, inventory, interpretation, summation




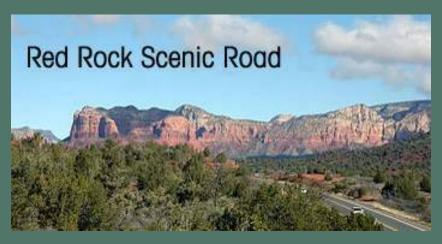
NATIONAL SCENIC BYWAYS BENEFITS

- Economic Development
- Tap into local, State, Federal, Regional, and National Partnerships
- Community Pride & Cooperation
- Eligible for Grant Funding if Available



ALL-AMERICAN ROAD Red Rock Scenic Road










ALL-AMERICAN ROAD Historic Route 66









NATIONAL SCENIC BYWAY

Coronado Trail Scenic Road







NATIONAL SCENIC BYWAY Sky Island Parkway










NATIONAL SCENIC BYWAY

Kaibab Plateau – North Rim Parkway









ADOT SCENIC ROADS WEBSITE

- Contains guidance on local and national designations
- Contains downloads including application components, maps, and completed Corridor Management Plans
- Website: <u>www.azdot.gov/scenicroads</u>

