# **Appendix C** Public Scoping Meeting Comments

Comment Forms Email Comments Online Comments Telephone Comments Additional Comments Received Outside Scoping Period

## Public Scoping Meeting INTERSTATE 10 AND STATE ROUTE 210

Phase II

Thank you for attending today's meeting. Please take a few minutes to complete this comment form to help the study team better understand your views and opinions on the Interstate 10 (I-10) and State Route 210 (SR 210) Design Concept Report and Environmental Assessment.

#### 1. Please check all that apply:

- Area Resident/Property
   Owner along SR 210
- Area Business Owner/ Employee along SR 210
- Representing a group along
   SR 210:
- Area Resident/Property Owner along I-10
- Area Business Owner/Employee along I-10

□ Representing a group along

- □ Commuter
- □ Agency/Jurisdiction:
- □ Other:

### 2. Purpose statement for the project:


The purpose of the extension of SR 210 and improvements to I-10 are as follows:

I-10:

- Extend SR 210 south to a connection with I-10 to create an alternate route into Tucson's business district/downtown
- Improve I-10 traffic interchange functionality through interchange reconstruction, reconfiguration, removals or additions
- Increase I-10 capacity to meet future travel demands
- Improve local destination access

Do you support the purpose of the project?
Yes Not the
Please explain: Hope to eliminate Concester levident
and well prove the needs for the
fature
□ No
Please explain:







The second	
	Public Scoping Meeting
	INTERSTATE 10 AND STATE ROUTE 210 - Phase II
	3. What environmental concerns do you have regarding the proposed improvements to SR 210 and
	I-10? (check all that apply)
	Air Quality
	(Archeological and Historic)
	Habitat Connectivity     Public Parks/Recreation
	Hazardous Materials     Title VI/Environmental Justice
	4. What are the most important factors to consider when selecting the proposed roadway
	improvements? (check all that apply)
	Accessibility and     Expandability/Flexibility     Social and Economic Conditions     Convenience     Integration into Existing     The Existing
	Constructability Relocation/Land Acquisition
	Environmental Impacts:     Project Cost
	Dus I Safety and Security
	5. Have you attended a previous I-10/SR 210 meeting or provided comments regarding the project?
	□ Yes 🕺 No
	6. Did you have any problems understanding the study materials?
	□ Yes 🖉 No
1	If yes, what needs to be improved?
	7. On a scale of 1–5, did this meeting help you understand the study? (Please circle one)
	1 Not helpful 2 Somewhat helpful 3 Helpful 4 Very helpful 5 Extremely helpful
	Please return completed comment form to the sign-in table or by email or online.
	All comments must be received by 5 p.m. on March 21, 2017.
	Mail: ADOT c/o I-10 and SR 210 Study 101 N. 1st Avenue, Suite 1950 Fax: 602-385-1620
	Phoenix, AZ 85003
	Email: i10SR210Study@hdrinc.com       Online: www.azdot.gov/i10SR210study

Phase II

## Public Scoping Meeting INTERSTATE 10 AND STATE ROUTE 210

Thank you for attending today's meeting. Please take a few minutes to complete this comment form to help the study team better understand your views and opinions on the Interstate 10 (I-10) and State Route 210 (SR 210) Design Concept Report and Environmental Assessment.

### 1. Please check all that apply:

- Area Resident/Property
   Owner along SR 210
- Area Business Owner/ Employee along SR 210
- Representing a group along
   SR 210:
- Area Resident/Property Owner along I-10
- Area Business Owner/Employee along I-10

□ Representing a group along

- Commuter
- □ Agency/Jurisdiction:
- □ Other:

### 2. Purpose statement for the project:

The purpose of the extension of SR 210 and improvements to I-10 are as follows:

1-10:

- Extend SR 210 south to a connection with I-10 to create an alternate route into Tucson's business district/downtown
- Improve I-10 traffic interchange functionality through interchange reconstruction, reconfiguration, removals or additions
- Increase I-10 capacity to meet future travel demands
- Improve local destination access

Do you support the purpose of the project?

🖉 Yes

Please explain: 7	FC IMPRO	E NECESSARY	THROUGH
THIS ARE.D.			
🗆 No			
Please explain:			







	0? (check all that apply)		you have regarding the propo	~	5
	Air Quality Biological Resources		Land Use Neighborhood and Community	120	Visual Resources (Aesthetics, Line of Sight)
	Cultural Resources		Considerations		Water Resources
20 <del></del>	(Archeological and Historic)	ø	Noise		Other
	Habitat Connectivity		Public Parks/Recreation		
	Hazardous Materials		Title VI/Environmental Justice		
	hat are the most important provements? (check all that		ors to consider when selecting oly)	the	proposed roadway
	Accessibility and		Expandability/Flexibility		Social and Economic Condition
	Convenience		Integration into Existing		Traffic Impacts
X	Capacity		Neighborhood		User Experience
X	Congestion	M	Private Property Impacts/		Other
X	Constructability		Relocation/Land Acquisition		0
	Environmental Impacts:		Project Cost Safety and Security		(d
	Yes	Ø	0/SR 210 meeting or provided c	omr	nents regarding the project
	<b>d you have any problems u</b> Yes	nder 🖾	No		
	Yes	×			
□ If y  7. On	Yes yes, what needs to be impro	Ø oved	No ? y help you understand the stud	l <del>y? (</del>	Please circle one)
□ If y  7. On	Yes yes, what needs to be improved a scale of 1–5, did this mee Not helpful 2 Somewhat Please return completed	I oved	No I? J help you understand the stuc	l <del>y? (</del> nelp	Please circle one) ful 5 Extremely helpful y email or online.
□ If y  7. On	Yes yes, what needs to be improved a scale of 1–5, did this mee Not helpful 2 Somewhat Please return completed All comments in Mail: ADOT c/o I-10 and Si 101 N 1st Augure S	⊠ poved eting at he com mus R 210	No Provide the stand the study Provide the sign of t	l <del>y? (</del> nelp or b h 21	Please circle one) ful 5 Extremely helpful y email or online. , 2017.

Phase II

## Public Scoping Meeting **INTERSTATE 10 AND STATE ROUTE 210**

Thank you for attending today's meeting. Please take a few minutes to complete this comment form to help the study team better understand your views and opinions on the Interstate 10 (I-10) and State Route 210 (SR 210) Design Concept Report and Environmental Assessment.

### 1. Please check all that apply:

- □ Area Resident/Property **Owner along SR 210**
- Area Business Owner/ Employee along SR 210
- □ Representing a group along SR 210:
- □ Area Resident/Property Owner along I-10 □ Area Business Owner/Employee
- Commuter
- □ Agency/Jurisdiction:
- along I-10 □ Representing a group along

□ Other:

#### 2. Purpose statement for the project:

The purpose of the extension of SR 210 and improvements to I-10 are as follows:

I-10:

- Extend SR 210 south to a connection with I-10 to create an alternate route into Tucson's business district/downtown
- Improve I-10 traffic interchange functionality through interchange reconstruction, reconfiguration, removals or additions
- Increase I-10 capacity to meet future travel demands
- Improve local destination access

### Do you support the purpose of the project?

🖾 Yes Ne Men1 -Please explain: X No Please explain: er.HA I-10; I-19 to Kolb Road and SR 210; Golf Links Rd. to I-10 ADOT Project No. 010 PM 260 H7825 01L Federal Highway Administration

Federal Project No. 010-E(210)A

	1.21					
				Public S	SCO	oping Meeting
		INTE	1251	TATE 10 AND STATE	RC	DUTE 210 – Phase II
		hat environmental concern 0? (check all that apply)	s do	you have regarding the propo	sed	improvements to SR 210 and
		Air Quality	Ø	Land Use		Visual Resources (Aesthetics,
the state		<b>Biological Resources</b>	$\boxtimes$	Neighborhood and Community		Line of Sight)
		Cultural Resources		Considerations		Water Resources
4		(Archeological and Historic)	図	Noise		Other
		Habitat Connectivity		Public Parks/Recreation		8
		Hazardous Materials		Title VI/Environmental Justice		
Contraction of the		nat are the most important provements? (check all tha		ors to consider when selecting	the	proposed roadway
		Accessibility and		Expandability/Flexibility		Social and Economic Conditions
		Convenience		Integration into Existing	Ø	Traffic Impacts
		Capacity		Neighborhood		User Experience
		Congestion	Ø			Other
		Constructability		Relocation/Land Acquisition		
10 M		Environmental Impacts:	X	Project Cost		
		0 <del></del>		Safety and Security		8
	5. Ha	ve vou attended a previou	s I-10	)/SR 210 meeting or provided o	omi	ments regarding the project?
		Yes		No		
		daara kana amaana kiisaa a				
		you nave any problems u Yes		standing the study materials?		
Ā	_		Ø	No		
	lf y	es, what needs to be impro	oved	?		
	-					
						t <u></u> t
	7. Or	a scale of 1–5, did this mee	eting	help you understand the stud	ly? (	Please circle one)
	1	Not helpful 2 Somewha	at he	lpful 3 Helpful 4 Very h	nelp	ful 5 Extremely helpful
	N. S. T. K.S.					Se refer assument in the set of the set of the
		Please return completed	com	ment form to the sign-in table	or b	y email or online.
		All comments	musi	t be received by 5 p.m. on Marc	h21	, 2017.
		Mail: ADOT c/o I-10 and S	R 210	) Study		
		1		F	-385	-1620
		Email: i10SR210Study@ho	drinc	.com 🗾 Online: v	www	.azdot.gov/i10SR210study

Phase II

## Public Scoping Meeting INTERSTATE 10 AND STATE ROUTE 210

Thank you for attending today's meeting. Please take a few minutes to complete this comment form to help the study team better understand your views and opinions on the Interstate 10 (I-10) and State Route 210 (SR 210) Design Concept Report and Environmental Assessment.

### 1. Please check all that apply:

- Area Resident/Property
   Owner along SR 210
- Area Business Owner/ Employee along SR 210
- Representing a group along
   SR 210:
- Area Resident/Property Owner along I-10
- Area Business Owner/Employee along I-10

□ Representing a group along

- Commuter
- □ Agency/Jurisdiction:
- □ Other:

### 2. Purpose statement for the project:

The purpose of the extension of SR 210 and improvements to I-10 are as follows:

I-10:

- Extend SR 210 south to a connection with I-10 to create an alternate route into Tucson's business district/downtown
- Improve I-10 traffic interchange functionality through interchange reconstruction, reconfiguration, removals or additions
- Increase I-10 capacity to meet future travel demands
- Improve local destination access

### Do you support the purpose of the project?

🕅 Yes	2	I had a sol
Please explain: Ve a.W.G. I-ID	from King to past	Alvenon. CMORNIM + EVENTING
Jeany traffic	Almost all Day or	Alvenn from 1-10 to
connection	with Golf Links.	
<ul> <li>No</li> <li>Please explain:</li> </ul>	KAren	WAS Very
		Helpfull
×		





-							
	Public Scoping Meeting						
	INTERSTATE 10 AND STATE ROUTE 210 - Phase II						
	3. What environmental concerns do you have regarding the proposed improvements to SR 210 and [-10? (check all that apply).						
	Air Quality       Image: Land Use       Visual Resources (Aesthetics, Line of Sight)         Biological Resources       Neighborhood and Community Considerations       Water Resources         Cultural Resources       Noise       Other         Habitat Connectivity       Public Parks/Recreation       Image: Cultural Justice         Hazardous Materials       Title VI/Environmental Justice       Image: Cultural Justice						
	4. What are the most important factors to consider when selecting the proposed roadway improvements? (check all that apply)						
	Accessibility and Convenience <ul> <li>Expandability/Flexibility</li> <li>Social and Economic Conditions</li> <li>Traffic Impacts</li> <li>Traffic Impacts</li> <li>User Experience</li> <li>Other</li> <li>Constructability</li> <li>Environmental Impacts:</li> <li>Project Cost</li> <li>Safety and Security</li> </ul>						
	<ul> <li>5. Have you attended a previous I-10/SR 210 meeting or provided comments regarding the project?</li> <li>Pes</li> <li>No</li> <li>6. Did you have any problems understanding the study materials?</li> </ul>						
	Yes If yes, what needs to be improved?						
	7. On a scale of 1–5, did this meeting help you understand the study? (Please circle one) 1 Not helpful 2 Somewhat helpful 3 Helpful 4 Very helpful 5 Extremely helpful						
	Please return completed comment form to the sign-in table or by email or online. All comments must be received by 5 p.m. on March 21, 2017.						
	Mail: ADOT c/o I-10 and SR 210 Study         Fax: 602-385-1620           Phoenix, AZ 85003         Phoenix, AZ 85003						
	Email: i10SR210Study@hdrinc.com Online: www.azdot.gov/i10SR210study						

## Public Scoping Meeting INTERSTATE 10 AND STATE ROUTE 210

Phase II

Thank you for attending today's meeting. Please take a few minutes to complete this comment form to help the study team better understand your views and opinions on the Interstate 10 (I-10) and State Route 210 (SR 210) Design Concept Report and Environmental Assessment.

### 1. Please check all that apply:

- Area Resident/Property
   Owner along SR 210
- Area Business Owner/ Employee along SR 210
- Representing a group along
   SR 210:
- Area Resident/Property Owner along I-10
- Area Business Owner/Employee along I-10

Representing a group along

- CommuterAgency/Jurisdiction:
  - -----
- □ Other:

### 2. Purpose statement for the project:

The purpose of the extension of SR 210 and improvements to I-10 are as follows:

I-10:

- Extend SR 210 south to a connection with I-10 to create an alternate route into Tucson's business district/downtown
- Improve I-10 traffic interchange functionality through interchange reconstruction, reconfiguration, removals or additions
- Increase I-10 capacity to meet future travel demands
- Improve local destination access

#### Do you support the purpose of the project?

1 Yes mentioned above Please explain: No Please explain:





	Subject of the second state environmental concerns do you have regarding the proposed improvements to SR 210 and L-10? (check all that apply)         Air Quality       Land Use       Visual Resources (Aesthetics, Line of Sight)         Biological Resources       Neighborhood and Community Considerations       Water Resources         Cultural Resources       Noise       Other         Habitat Connectivity       Public Parks/Recreation       Made
「「「「「「「「」」」」	<ul> <li>Hazardous Materials</li> <li>Title VI/Environmental Justice</li> <li>What are the most important factors to consider when selecting the proposed roadway improvements? (check all that apply)</li> <li>Accessibility and</li> <li>Expandability/Flexibility</li> <li>Social and Economic Conditions</li> <li>Convenience</li> <li>Integration into Existing</li> <li>Traffic Impacts</li> <li>Capacity</li> <li>Neighborhood</li> <li>User Experience</li> <li>Constructability</li> <li>Private Property Impacts/</li> <li>Constructability</li> <li>Environmental Impacts:</li> <li>Project Cost</li> <li>Safety and Security</li> </ul>
	<ul> <li>5. Have you attended a previous I-10/SR 210 meeting or provided comments regarding the project?</li> <li>Yes</li> <li>No</li> <li>6. Did you have any problems understanding the study materials?</li> <li>Yes</li> <li>No</li> <li>If yes, what needs to be improved?</li> </ul>
	<ul> <li>7. On a scale of 1–5, did this meeting help you understand the study? (Please circle one)</li> <li>1 Not helpful 2 Somewhat helpful 3 Helpful 4 Very helpful 5 Extremely helpful</li> <li>Please return completed comment form to the sign-in table or by email or online. All comments must be received by 5 p.m. on March 21, 2017.</li> <li>Mail: ADOT c/o I-10 and SR 210 Study</li> </ul>
	Initial: Abort Got Fround Sh 210 Study         101 N. 1st Avenue, Suite 1950         Phoenix, AZ 85003         Email: i10SR210Study@hdrinc.com         Online: www.azdot.gov/i10SR210study

Phase II

## Public Scoping Meeting INTERSTATE 10 AND STATE ROUTE 210

Thank you for attending today's meeting. Please take a few minutes to complete this comment form to help the study team better understand your views and opinions on the Interstate 10 (I-10) and State Route 210 (SR 210) Design Concept Report and Environmental Assessment.

### 1. Please check all that apply:

- Area Resident/Property
   Owner along SR 210
- Area Business Owner/ Employee along SR 210
- Representing a group along
   SR 210:
- Area Resident/Property Owner along I-10
- Area Business Owner/Employee along I-10
- Representing a group along
   I-10:

9	Commuter -		_
	Agency/Jurisd	iction:	

Other:			
Cor	STRU	UTE	N
CO	IPA	N94	

### 2. Purpose statement for the project:

The purpose of the extension of SR 210 and improvements to I-10 are as follows:

- Extend SR 210 south to a connection with I-10 to create an alternate route into Tucson's business district/downtown
- Improve I-10 traffic interchange functionality through interchange reconstruction, reconfiguration, removals or additions
- Increase I-10 capacity to meet future travel demands
- Improve local destination access

#### Do you support the purpose of the project?

Ves Please explain:	WE	NEBO	TO	BE -R	BADY	FOR
						TUCSON.
I CUST	ON	TO	I-10	CLOUST	BOUND	) @
ALVERN	on,	And	TII	SA	VERY	DANGEROUS
DN - IZI $\Box$ No	AMP.					
Please explain:						





State of		Public S RSTATE 10 AND STATE	Scoping Meeting
		is do you have regarding the propo	
	I-10? (check all that apply)	is do you have regarding the propo	sed improvements to 5K 210 and
	□ Air Quality	Land Use	Visual Resources (Aesthetics,
	Biological Resources	Neighborhood and Community	Line of Sight)
	Cultural Resources	Considerations	Water Resources
	(Archeological and Historic)	□ Noise	□ Other
	Habitat Connectivity	Public Parks/Recreation	
	Hazardous Materials	□ Title VI/Environmental Justice	
	4. What are the most important	factors to consider when selecting	the proposed roadway
	improvements? (check all tha		, the proposed roddway
	<ul> <li>Accessibility and</li> </ul>	Expandability/Flexibility	Social and Economic Conditions
	Convenience	Integration into Existing	Traffic Impacts
	Capacity	Neighborhood	User Experience
		Private Property Impacts/	□ Other
	Constructability	Relocation/Land Acquisition	
	Environmental Impacts:	Project Cost	
		Safety and Security	
	5 Have you attended a previou	s I-10/SR 210 meeting or provided o	comments regarding the project?
		No No	in projecti
		nderstanding the study materials?	
	□ Yes	D No	
	If yes, what needs to be impre	oved?	
	7. On a scale of 1–5, did this me	eting help you understand the stud	dy? (Please circle one)
	1 Not helpful 2 Somewhat	at helpful 3 Helpful 4 Very I	helpful 5 Extremely helpful
	•		
	Please return completed	comment form to the sign-in table	or by email or online.
		must be received by 5 p.m. on Marc	
	Mail: ADOT c/o I-10 and S 101 N. 1st Avenue, S	F (03	-385-1620
	Phoenix, AZ 85003		
		dring com	1
	Email: i10SR210Study@h	online:	www.azdot.gov/i10SR210study

## Public Scoping Meeting INTERSTATE 10 AND STATE ROUTE 210

Phase II

Thank you for attending today's meeting. Please take a few minutes to complete this comment form to help the study team better understand your views and opinions on the Interstate 10 (I-10) and State Route 210 (SR 210) Design Concept Report and Environmental Assessment.

### 1. Please check all that apply:

- Area Resident/Property Owner along SR 210
- Area Business Owner/ Employee along SR 210
- Representing a group along
   SR 210:
- Area Resident/Property Owner along I-10
- Area Business Owner/Employee along I-10

Representing a group along

- Commuter
- □ Agency/Jurisdiction:
- □ Other:

### 2. Purpose statement for the project:

The purpose of the extension of SR 210 and improvements to I-10 are as follows:

1-10:

- Extend SR 210 south to a connection with I-10 to create an alternate route into Tucson's business district/downtown
- Improve I-10 traffic interchange functionality through interchange reconstruction, reconfiguration, removals or additions
- Increase I-10 capacity to meet future travel demands
- Improve local destination access

### Do you support the purpose of the project?

□ Yes

Please explain: RE-EXAM GOLF LINK ALVERMON SECTION TO MOVE ROAD WAY CLOSER TO RAIL ROAD RACKS SO THE BOILDINGS NORTH OF TECHNIN DRIVE DO NOT NEED

□ No

Please explain: \_







	Public Scoping Monting
	Public Scoping Meeting INTERSTATE 10 AND STATE ROUTE 210 – Phase II
	3. What environmental concerns do you have regarding the proposed improvements to SR 210 and I-10? (check all that apply)
	<ul> <li>Air Quality</li> <li>Biological Resources</li> <li>Cultural Resources (Archeological and Historic)</li> <li>Land Use</li> <li>Visual Resources (Aesthetics, Line of Sight)</li> <li>Water Resources</li> <li>Other</li> </ul>
	Image: Matrix Connectivity     Image: Public Parks/Recreation       Image: Hazardous Materials     Image: Title VI/Environmental Justice
	4. What are the most important factors to consider when selecting the proposed roadway improvements? (check all that apply)
	<ul> <li>Accessibility and Convenience</li> <li>Accessibility and Convenience</li> <li>Integration into Existing Neighborhood</li> <li>Capacity</li> <li>Congestion</li> <li>Private Property Impacts/ Relocation/Land Acquisition</li> <li>Social and Economic Conditions</li> <li>Traffic Impacts</li> <li>User Experience</li> <li>Other</li> </ul>
	<ul> <li>Environmental Impacts:</li> <li>Project Cost</li> <li>Safety and Security</li> <li>Safety and Security</li> </ul> 5. Have you attended a previous I-10/SR 210 meeting or provided comments regarding the project?
	Yes INO
	6. Did you have any problems understanding the study materials?            ☐ Yes             ☐ Yes             If yes, what needs to be improved?
and the state of the	7. On a scale of 1–5, did this meeting help you understand the study? (Please circle one) 1 Not helpful 2 Somewhat helpful 3 Helpful 4 Very helpful 5 Extremely helpful
	Please return completed comment form to the sign-in table or by email or online. All comments must be received by 5 p.m. on March 21, 2017.
	Mail: ADOT c/o I-10 and SR 210 Study         Fax: 602-385-1620           Phoenix, AZ 85003         Fax: 602-385-1620
	Email: i10SR210Study@hdrinc.com Online: www.azdot.gov/i10SR210study

Phase II

## **Public Scoping Meeting INTERSTATE 10 AND STATE ROUTE 210**

Thank you for attending today's meeting. Please take a few minutes to complete this comment form to help the study team better understand your views and opinions on the Interstate 10 (I-10) and State Route 210 (SR 210) Design Concept Report and Environmental Assessment.

### 1. Please check all that apply:

- □ Area Resident/Property Owner along SR 210
- □ Area Business Owner/ Employee along SR 210
- □ Representing a group along SR 210:
- Area Resident/Property Owner along I-10 Area Business Owner/Employee
- □ Commuter
- □ Agency/Jurisdiction:
  - along I-10

Representing a group along

□ Other:

### 2. Purpose statement for the project:

The purpose of the extension of SR 210 and improvements to I-10 are as follows:

1-10:

- Extend SR 210 south to a connection with I-10 to create an alternate route into Tucson's business district/downtown
- Improve I-10 traffic interchange functionality through interchange reconstruction, reconfiguration, removals or additions
- Increase I-10 capacity to meet future travel demands
- Improve local destination access

#### Do you support the purpose of the project?

□ Yes

Please explain:	
D No	
Please explain: Doint Want to noise by pellution, only	loose property value. Increased people not Living in the avez or this.
state Will agree with	this





art a						
	Public Scoping Meeting					
	INTERSTATE 10 AND STATE ROUTE 210 - Phase II					
	3. What environmental concerns do you have regarding the proposed improvements to SR 210 and I-10? (check all that apply)					
	□ Air Quality Land Use Visual Resources (Aesthetics,					
	□ Biological Resources □ Neighborhood and Community Line of Sight)					
	Considerations Water Resources Water Resources					
	(Archeological and Historic)					
	│ □ Habitat Connectivity □ Public Parks/Recreation					
	Hazardous Materials 🛛 Title VI/Environmental Justice					
	4. What are the most important factors to consider when selecting the proposed roadway					
	improvements? (check all that apply)					
	Accessibility and     Accessibility					
	Convenience Integration into Existing Traffic Impacts					
	Capacity Neighborhood CK User Experience					
	Congestion Private Property Impacts/					
	Environmental Impacts:					
	Safety and Security					
	5. Have you attended a previous I-10/SR 210 meeting or provided comments regarding the project?					
	I Yes					
	6. Did you have any problems understanding the study materials?					
	□ Yes □ No					
	If yes, what needs to be improved?					
	7. On a scale of 1–5, did this meeting help you understand the study? (Please circle one)					
	1 Not helpful 2 Somewhat helpful 3 Helpful 4 Very helpful 5 Extremely helpful					
	Please return completed comment form to the sign-in table or by email or online.					
	All comments must be received by 5 p.m. on March 21, 2017.					
	Mail: ADOT c/o I-10 and SR 210 Study					
	101 N. 1st Avenue, Suite 1950 Fax: 602-385-1620					
	Phoenix, AZ 85003					
	Email: i10SR210Study@hdrinc.com Online: www.azdot.gov/i10SR210study					

## Public Scoping Meeting INTERSTATE 10 AND STATE ROUTE 210

Phase II

Thank you for attending today's meeting. Please take a few minutes to complete this comment form to help the study team better understand your views and opinions on the Interstate 10 (I-10) and State Route 210 (SR 210) Design Concept Report and Environmental Assessment.

- 1. Please check all that apply:
  - Area Resident/Property
     Owner along SR 210
  - Area Business Owner/ Employee along SR 210
  - Representing a group along
     SR 210:
- Area Resident/Property Owner along I-10
  - Commuter
  - □ Agency/Jurisdiction:
- Area Business Owner/Employee along I-10

□ Representing a group along

□ Other:

### 2. Purpose statement for the project:

The purpose of the extension of SR 210 and improvements to I-10 are as follows:

I-10:

- Extend SR 210 south to a connection with I-10 to create an alternate route into Tucson's business district/downtown
- Improve I-10 traffic interchange functionality through interchange reconstruction, reconfiguration, removals or additions
- Increase I-10 capacity to meet future travel demands
- Improve local destination access

Do you support the purpose of the project?

🖾 Yes

Please explain: \_

□ No

Please explain: \_\_\_\_

I-10; I-19 to Kolb Road and SR 210; Golf Links Rd. to I-10 ADOT Project No. 010 PM 260 H7825 01L Federal Project No. 010-E(210)A







February 2017

	Public Scoping Meeting
	INTERSTATE 10 AND STATE ROUTE 210 – Phase II
and the second	3. What environmental concerns do you have regarding the proposed improvements to SR 210 and I-10? (check all that apply)
	□ Air Quality
	Cultural Resources Considerations Water Resources Water Resources
	(Archeological and Historic)
	□ Habitat Connectivity □ Public Parks/Recreation
	□ Hazardous Materials □ Title VI/Environmental Justice
	4. What are the most important factors to consider when selecting the proposed roadway improvements? (check all that apply)
	Accessibility and 🛛 Expandability/Flexibility 🔲 Social and Economic Conditions
	Convenience 🛛 Integration into Existing 🖾 Traffic Impacts
- 4	□ Capacity Neighborhood □ User Experience
	□ Congestion □ Private Property Impacts/ □ Other
	Constructability     Relocation/Land Acquisition
	Environmental Impacts:     Project Cost
	Safety and Security
	5. Have you attended a previous I-10/SR 210 meeting or provided comments regarding the project?
	X Yes
	6. Did you have any problems understanding the study materials?
	□ Yes
	If yes, what needs to be improved?
	1
	7. On a scale of 1–5, did this meeting help you understand the study? (Please circle one)
	1 Not helpful 2 Somewhat helpful 3 Helpful 4 Very helpful 5 Extremely helpful
	Please return completed comment form to the sign-in table or by email or online.
	All comments must be received by 5 p.m. on March 21, 2017.
	Mail: ADOT c/o I-10 and SR 210 Study         Fax: 602-385-1620           Phoenix, AZ 85003         Fax: 602-385-1620
	Email: i10SR210Study@hdrinc.com Online: www.azdot.gov/i10SR210study

## Public Scoping Meeting INTERSTATE 10 AND STATE ROUTE 210

Phase II

Thank you for attending today's meeting. Please take a few minutes to complete this comment form to help the study team better understand your views and opinions on the Interstate 10 (I-10) and State Route 210 (SR 210) Design Concept Report and Environmental Assessment.

### 1. Please check all that apply:

- Area Resident/Property
   Owner along SR 210
- Area Business Owner/ Employee along SR 210
- Representing a group along
   SR 210:
- Area Resident/Property Owner along I-10
- Area Business Owner/Employee along I-10
- Representing a group along
   I-10:
- □ Commuter
- □ Agency/Jurisdiction:

2		

### 2. Purpose statement for the project:

The purpose of the extension of SR 210 and improvements to I-10 are as follows:

- Extend SR 210 south to a connection with I-10 to create an alternate route into Tucson's business district/downtown
- Improve I-10 traffic interchange functionality through interchange reconstruction, reconfiguration, removals or additions
- Increase I-10 capacity to meet future travel demands
- Improve local destination access

### Do you support the purpose of the project?

K Yes	
Please explain	E Propose building A FOUR LANG FE GROUND LEU- ROAD CONNECTING ON THE SOUTH TURSON SIDE OF THE CONNECTING 6TH AVENUE, PARK AVENUE AND THE
FRONTAGE	ROAD CONVERTING ON THE SOUTH TUCSON SIDE OF THE
Freeway	CONNECTING 6TH AVENUE, PARK AVENUE AND THE
BENSON	Hiway. THE purpose OF THIS is TO ENHANCE
Commerce	P IN THE Area.
□ No	
Please explain	r
<u></u>	
-	







<ul> <li>Air Quality</li> <li>Biological Resources         <ul> <li>Cultural Resources</li> <li>Archeological and Historic)</li> <li>Habitat Connectivity</li> <li>Hazardous Materials</li> </ul> </li> <li>4. What are the most important f improvements? (check all that</li> <li>Accessibility and Convenience</li> <li>Capacity</li> <li>Congestion</li> <li>Constructability</li> <li>Environmental Impacts:</li> </ul> <li>5. Have you attended a previous         <ul> <li>Yes</li> </ul> </li> <li>6. Did you have any problems un Yes</li> <li>If yes, what needs to be improvious</li>	口 口 actu app 図 回 口 口	bly) Expandability/Flexibility Integration into Existing Neighborhood Private Property Impacts Relocation/Land Acquisit Project Cost Safety and Security	stice • <b>lecting</b> • ion	the	Social and Economic Condition Traffic Impacts User Experience Other
<ul> <li>Cultural Resources (Archeological and Historic)</li> <li>Habitat Connectivity</li> <li>Hazardous Materials</li> <li>What are the most important f improvements? (check all that</li> <li>Accessibility and Convenience</li> <li>Capacity</li> <li>Congestion</li> <li>Constructability</li> <li>Environmental Impacts:</li> <li>Yes</li> <li>Did you have any problems units</li> <li>Yes</li> </ul>	口 「 actu app 図 回 I-10	Considerations Noise Public Parks/Recreation Title VI/Environmental Ju ors to consider when se oly) Expandability/Flexibility Integration into Existing Neighborhood Private Property Impacts Relocation/Land Acquisit Project Cost Safety and Security	stice • <b>lecting</b> • ion	the	Water Resources Other proposed roadway Social and Economic Condition Traffic Impacts User Experience Other
<ul> <li>(Archeological and Historic)</li> <li>Habitat Connectivity</li> <li>Hazardous Materials</li> <li>4. What are the most important fimprovements? (check all that</li> <li>Accessibility and Convenience</li> <li>Capacity</li> <li>Congestion</li> <li>Constructability</li> <li>Environmental Impacts:</li> <li>5. Have you attended a previous</li> <li>Yes</li> <li>6. Did you have any problems union</li> <li>Yes</li> </ul>	□ actu app ☑ □ □	Public Parks/Recreation Title VI/Environmental Ju ors to consider when se oly) Expandability/Flexibility Integration into Existing Neighborhood Private Property Impacts Relocation/Land Acquisit Project Cost Safety and Security	lecting	the	<b>proposed roadway</b> Social and Economic Conditior Traffic Impacts User Experience Other
<ul> <li>Hazardous Materials</li> <li>4. What are the most important fimprovements? (check all that a convenience)</li> <li>Accessibility and Convenience</li> <li>Capacity</li> <li>Congestion</li> <li>Constructability</li> <li>Environmental Impacts:</li> <li>5. Have you attended a previous</li> <li>Yes</li> <li>6. Did you have any problems union of the second second</li></ul>	iactu app ⊠ □ □	Title VI/Environmental Ju ors to consider when second by) Expandability/Flexibility Integration into Existing Neighborhood Private Property Impacts Relocation/Land Acquisit Project Cost Safety and Security	lecting		Social and Economic Condition Traffic Impacts User Experience Other
<ul> <li>4. What are the most important fimprovements? (check all that Accessibility and Convenience</li> <li>Capacity</li> <li>Capacity</li> <li>Congestion</li> <li>Constructability</li> <li>Environmental Impacts:</li> <li>5. Have you attended a previous</li> <li>Yes</li> <li>6. Did you have any problems un President Accessibility</li> </ul>	- acta app ⊠ □ □ I-10 ■	ors to consider when se bly) Expandability/Flexibility Integration into Existing Neighborhood Private Property Impacts Relocation/Land Acquisit Project Cost Safety and Security	lecting		Social and Economic Condition Traffic Impacts User Experience Other
<ul> <li>improvements? (check all that</li> <li>Accessibility and Convenience</li> <li>Capacity</li> <li>Congestion</li> <li>Constructability</li> <li>Environmental Impacts:</li> <li>5. Have you attended a previous</li> <li>Yes</li> <li>6. Did you have any problems units</li> <li>Yes</li> </ul>	app 図 図 口 I-10 図	bly) Expandability/Flexibility Integration into Existing Neighborhood Private Property Impacts Relocation/Land Acquisit Project Cost Safety and Security	/ ion		Social and Economic Condition Traffic Impacts User Experience Other
Convenience Capacity Congestion Constructability Environmental Impacts: S. Have you attended a previous Yes Constructability Field Yes Constructability Field Yes Constructability Field Yes Field Y	図 口 口 I-10 図	Integration into Existing Neighborhood Private Property Impacts Relocation/Land Acquisit Project Cost Safety and Security	ion		Traffic Impacts User Experience Other
<ul> <li>Capacity</li> <li>Congestion</li> <li>Constructability</li> <li>Environmental Impacts:</li> <li><b>5. Have you attended a previous</b></li> <li>Yes</li> <li><b>6. Did you have any problems un</b></li> <li>Yes</li> </ul>	□ □ I-10 ⊠	Neighborhood Private Property Impacts Relocation/Land Acquisit Project Cost Safety and Security <b>//SR 210 meeting or pro</b>	ion		User Experience Other
<ul> <li>Congestion</li> <li>Constructability</li> <li>Environmental Impacts:</li> <li><b>5. Have you attended a previous</b></li> <li>Yes</li> <li>6. Did you have any problems units</li> <li>Yes</li> </ul>	口 口 I-10 図	Private Property Impacts Relocation/Land Acquisit Project Cost Safety and Security <b>//SR 210 meeting or pro</b>	ion		Other
<ul> <li>Constructability</li> <li>Environmental Impacts:</li> <li><b>5. Have you attended a previous</b></li> <li>Yes</li> <li><b>6. Did you have any problems un</b></li> <li>Yes</li> </ul>	口 口 I-10 図	Relocation/Land Acquisit Project Cost Safety and Security //SR 210 meeting or pro	ion		
<ul> <li>Environmental Impacts:</li> <li>5. Have you attended a previous</li> <li>Yes</li> <li>6. Did you have any problems unit</li> <li>Yes</li> </ul>	□ I-10 ⊠	Project Cost Safety and Security //SR 210 meeting or pro		omr	
<ul> <li>5. Have you attended a previous</li> <li>Pes</li> <li>6. Did you have any problems un</li> <li>Pes</li> </ul>	□ I-10 ⊠	Safety and Security	vided co	omr	
<ul> <li>Yes</li> <li>6. Did you have any problems un</li> <li>Yes</li> </ul>	I-10	/SR 210 meeting or pro	vided co	omr	
		standing the study ma No	terials?		nents regarding the project
7. On a scale of 1–5, did this meet 1 Not helpful 2 Somewhat		an the state of the second state of the stat		200 - 200 200 - 200	Please circle one) ful 5 Extremely helpful
Please return completed c All comments m		ment form to the sign-i be received by 5 p.m. o			
Mail: ADOT c/o I-10 and SR 101 N. 1st Avenue, Su Phoenix, AZ 85003	210	Study	<b>ax:</b> 602-		

Phase II

## Public Scoping Meeting INTERSTATE 10 AND STATE ROUTE 210

Thank you for attending today's meeting. Please take a few minutes to complete this comment form to help the study team better understand your views and opinions on the Interstate 10 (I-10) and State Route 210 (SR 210) Design Concept Report and Environmental Assessment.

### 1. Please check all that apply:

- Area Resident/Property
   Owner along SR 210
- Area Business Owner/ Employee along SR 210
- Representing a group along
   SR 210:
- Area Resident/Property Owner along I-10
- Area Business Owner/Employee along I-10

□ Representing a group along

V	Commuter	

- □ Agency/Jurisdiction:
- □ Other:

### 2. Purpose statement for the project:

The purpose of the extension of SR 210 and improvements to I-10 are as follows:

I-10:

- Extend SR 210 south to a connection with I-10 to create an alternate route into Tucson's business district/downtown
- Improve I-10 traffic interchange functionality through interchange reconstruction, reconfiguration, removals or additions
- Increase I-10 capacity to meet future travel demands
- Improve local destination access

#### Do you support the purpose of the project?

Ves Yes

LONG	OVERDUE;		
7. 11.			
]   No lease explain:			







	Public Scoping Meeting INTERSTATE 10 AND STATE ROUTE 210 – Phase II					
	3. What environmental concerns do you have regarding the proposed improvements to SR 210 and I-10? (check all that apply)					
「「「「「「「「」」」」	<ul> <li>Air Quality</li> <li>Biological Resources</li> <li>Neighborhood and Community Considerations</li> <li>Noise</li> <li>Noise</li> <li>Noise</li> <li>Other</li> <li>Habitat Connectivity</li> <li>Public Parks/Recreation</li> <li>Title VI/Environmental Justice</li> </ul> 4. What are the most important factors to consider when selecting the proposed roadway					
というないのであるのであるという	improvements? (check all that apply)       Accessibility and Convenience       Expandability/Flexibility       Social and Economic Conditions         Accessibility and Convenience       Integration into Existing Neighborhood       Traffic Impacts         Capacity       Neighborhood       User Experience         Congestion       Private Property Impacts/ Relocation/Land Acquisition       Other         Environmental Impacts:       Project Cost       Safety and Security					
	<ul> <li>5. Have you attended a previous I-10/SR 210 meeting or provided comments regarding the project?</li> <li>□ Yes</li> <li>C No</li> <li>6. Did you have any problems understanding the study materials?</li> <li>□ Yes</li> <li>□ Yes</li> <li>□ No</li> </ul>					
「対地」「「「「「「「「「」」」	If yes, what needs to be improved?					
	Please return completed comment form to the sign-in table or by email or online. All comments must be received by 5 p.m. on March 21, 2017. Mail: ADOT c/o I-10 and SR 210 Study 101 N 1st Avenue Suite 1950					
	101 N. 1st Avenue, Suite 1950         Phoenix, AZ 85003         Email: i10SR210Study@hdrinc.com     Pax: 602-385-1620  Phoenix, AZ 85003  Online: www.azdot.gov/i10SR210study					

Phase II

## Public Scoping Meeting INTERSTATE 10 AND STATE ROUTE 210

Thank you for attending today's meeting. Please take a few minutes to complete this comment form to help the study team better understand your views and opinions on the Interstate 10 (I-10) and State Route 210 (SR 210) Design Concept Report and Environmental Assessment.

### 1. Please check all that apply:

- Area Resident/Property
   Owner along SR 210
- Area Business Owner/ Employee along SR 210
- Representing a group along
   SR 210:
- Area Resident/Property Owner along I-10
- Area Business Owner/Employee along I-10

Representing a group along

🖾 Commuter

□ Agency/Jurisdiction:

□ Other:

### 2. Purpose statement for the project:

The purpose of the extension of SR 210 and improvements to I-10 are as follows:

I-10:

- Extend SR 210 south to a connection with I-10 to create an alternate route into Tucson's business district/downtown
- Improve I-10 traffic interchange functionality through interchange reconstruction, reconfiguration, removals or additions
- Increase I-10 capacity to meet future travel demands
- Improve local destination access

#### Do you support the purpose of the project?

Please explain: THE SUMFACE	e street	3 Such AS	VALENAA	IFRE O.	reputience y
Please explain: THE SUMFACE BIC I-10 15 SO CHO	WDED. I	FEEL THAT	- IF I-10,	GETS 1-	nfiguets
THE SUFFACE STREEP					
□ No					
Please explain:					







	Public	Scoping Meeting					
INT	ERSTATE 10 AND STAT	E ROUTE 210 – Phase II					
3. What environmental concerns do you have regarding the proposed improvements to SR 210 and I-10? (check all that apply)							
<ul> <li>Air Quality</li> <li>Biological Resources</li> </ul>	<ul><li>Land Use</li><li>Neighborhood and Communit</li></ul>	<ul> <li>Visual Resources (Aesthetics,</li> <li>Line of Sight)</li> </ul>					
<ul> <li>Cultural Resources</li> <li>(Archeological and Historic)</li> </ul>	Considerations	<ul> <li>✓ Water Resources</li> <li>✓ Other</li> </ul>					
Habitat Connectivity	<ul> <li>Public Parks/Recreation</li> </ul>						
<ul> <li>Hazardous Materials</li> </ul>	□ Title VI/Environmental Justice	MONE WHATEVER MAKES ME COMMUTE FASBRESSAFER- IS BETTER					
	nt factors to consider when selecti						
improvements? (check all th	32 🖾 Expandability/Flexibility	Social and Economic Conditions					
Convenience	<ul> <li>Integration into Existing</li> </ul>	□ Traffic Impacts					
Capacity	Neighborhood	<ul> <li>User Experience</li> </ul>					
Congestion	<ul> <li>Private Property Impacts/ Relocation/Land Acquisition</li> </ul>	□ Other					
Constructability	Project Cost						
Environmental Impacts:	□ Safety and Security						
5. Have you attended a previou	us I-10/SR 210 meeting or provided	d comments regarding the project?					
□ Yes	K NO						
6. Did you have any problems	understanding the study material	s?					
□ Yes	`⊠ No						
If yes, what needs to be imp	proved?						
7. On a scale of 1–5, did this meeting help you understand the study? (Please circle one)							
7. On a scale of 1–5, did this meeting help you understand the study? (Please circle one) 1 Not helpful 2 Somewhat helpful 3 Helpful 4 Very helpful 5 Extremely helpful QA AFTER THE PRESENTATION WAS USELEDS BLC NOTHING WAS AUSHERED WE WERE JUST							
Q/A AFIER THE P	RESENTATION WAS USE	LESS B/C NOTHING MIS AUSLICKE					
Please return complete All comments	d comment form to the sign-in tab s must be received by 5 p.m. on Ma	arch 21, 2017.					
Mail: ADOT c/o I-10 and 101 N. 1st Avenue, Phoenix, AZ 85003	Suite 1950 Fax: 6	02-385-1620					
Email: i10SR210Study@l		e: www.azdot.gov/i10SR210study					
		Page 2					

Phase II

## Public Scoping Meeting INTERSTATE 10 AND STATE ROUTE 210

Thank you for attending today's meeting. Please take a few minutes to complete this comment form to help the study team better understand your views and opinions on the Interstate 10 (I-10) and State Route 210 (SR 210) Design Concept Report and Environmental Assessment.

### 1. Please check all that apply:

- Area Resident/Property
   Owner along SR 210
- Area Business Owner/ Employee along SR 210
- Representing a group along
   SR 210:
- Area Resident/Property Owner along I-10
- Area Business Owner/Employee along I-10

Representing a group along

Commuter	

- □ Agency/Jurisdiction:
- □ Other:

### 2. Purpose statement for the project:

The purpose of the extension of SR 210 and improvements to I-10 are as follows:

I-10:

- Extend SR 210 south to a connection with I-10 to create an alternate route into Tucson's business district/downtown
- Improve I-10 traffic interchange functionality through interchange reconstruction, reconfiguration, removals or additions
- Increase I-10 capacity to meet future travel demands
- Improve local destination access

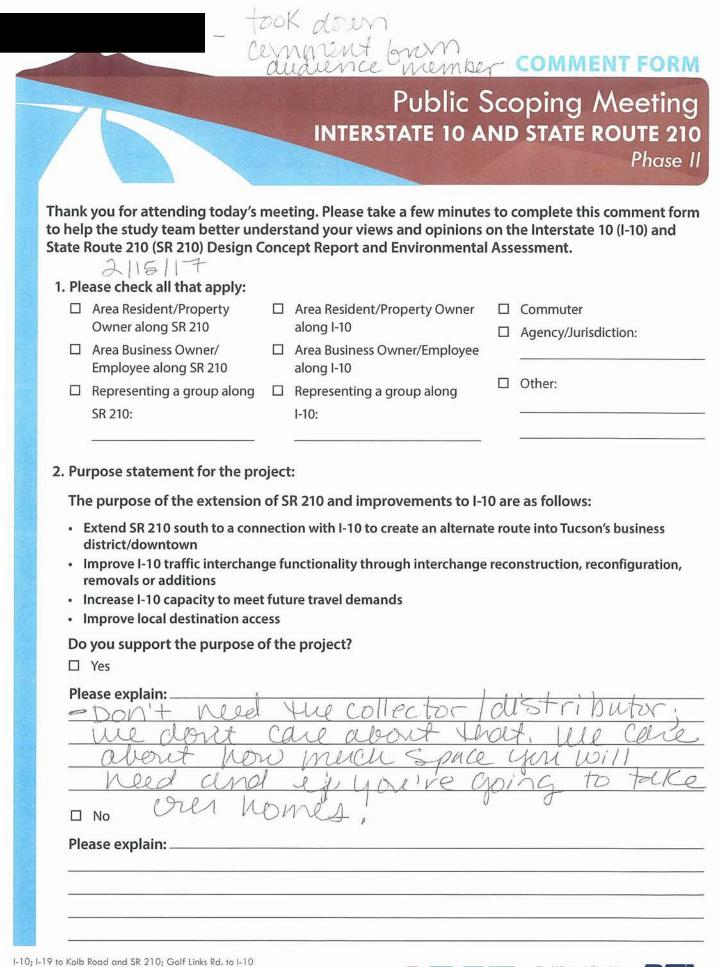
### Do you support the purpose of the project?

ease expla	- By improving	free flow a	re lanes will	cause lots c
		ill or someth	ing to reduc	e noises.
n the	manager at J	ack in the box	on I-10 au	d Valencia.
No				
ease expla	n:			



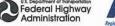


		Public Scoping /	Neeting
	INTE	STATE 10 AND STATE ROUTE 210	) – Phase II
	3. What environmental concern I-10? (check all that apply)	o you have regarding the proposed improvemen	ts to SR 210 and
	<ul> <li>Air Quality</li> <li>Biological Resources</li> <li>Cultural Resources</li> </ul>	<ul> <li>Land Use</li> <li>Neighborhood and Community</li> <li>Considerations</li> <li>Visual Resour</li> <li>Line of Sight)</li> <li>Water Resour</li> </ul>	
	<ul><li>(Archeological and Historic)</li><li>Habitat Connectivity</li><li>Hazardous Materials</li></ul>	<ul> <li>Noise □ Other</li> <li>Public Parks/Recreation</li> <li>Title VI/Environmental Justice</li> </ul>	
	4. What are the most important improvements? (check all that	ctors to consider when selecting the proposed ro oply)	adway
	<ul> <li>Accessibility and Convenience</li> <li>Capacity</li> </ul>		
	<ul> <li>Congestion</li> <li>Constructability</li> <li>Environmental Impacts:</li> </ul>	<ul> <li>Private Property Impacts/          D Other         Relocation/Land Acquisition         Project Cost         <ul> <li>Project Cost</li> <li>D Other</li> <li>D Other</li> <li>D Other</li> <li>D Other</li> <li>D Other</li> </ul> </li> </ul>	
		Safety and Security	
	<ol> <li>Have you attended a previou</li> <li>Yes</li> </ol>	10/SR 210 meeting or provided comments regard No	ing the project?
	<ul> <li>6. Did you have any problems u</li> <li>Pes</li> <li>If yes, what needs to be impr</li> </ul>	erstanding the study materials? No ed?	
TANK S			
	7. On a scale of 1–5, did this me 1 Not helpful 2 Somewh	ng help you understand the study? (Please circle on nelpful 3 Helpful 4 Very helpful 5 Extra	one) emely helpful
		mment form to the sign-in table or by email or on st be received by 5 p.m. on March 21, 2017.	line.
	Mail: ADOT c/o I-10 and S 101 N. 1st Avenue, S Phoenix, AZ 85003		
	Email: i10SR210Study@h	nc.com Online: www.azdot.gov/i10	SR210study



ADOT Project No. 010 PM 260 H7825 01L

Federal Project No. 010-E(210)A



3. What environmental concern I-10? (check all that apply)	s do	you have regarding the propo	sed	improvements to SR 210 and
□ Air Quality	0.10	Land Use		Visual Resources (Aesthetics,
Biological Resources	ġ.	Neighborhood and Community Considerations		Line of Sight) Water Resources
<ul> <li>Cultural Resources (Archeological and Historic)</li> </ul>		Noise		Other
□ Habitat Connectivity		Public Parks/Recreation	Ц	Other
Hazardous Materials		Title VI/Environmental Justice		
4. What are the most important		사람이 같이 가지 않는 것 같아요? 이 이 것 같아요? 이 이 가지 않는 것 같아? 이 가지 않는 것 같아? 것 것 같아? 것 것 같아?	the	proposed roadway
improvements? (check all that Accessibility and		Expandability/Flexibility		Social and Economic Conditions
Convenience		Integration into Existing		Traffic Impacts
Capacity	-	Neighborhood		User Experience
Congestion		Private Property Impacts/		Other
Constructability		Relocation/Land Acquisition		
Environmental Impacts:		Project Cost		
		Safety and Security		
5 Have you attended a previous	s I-10	/SR 210 meeting or provided c	omr	nants regarding the project/
5. Have you attended a previous		VSR 210 meeting or provided c	omr	nents regarding the project?
□ Yes		No	omr	nents regarding the project?
<ul><li>Yes</li><li>6. Did you have any problems up</li></ul>	□ nder	No standing the study materials?	omr	nents regarding the project?
<ul> <li>Yes</li> <li>6. Did you have any problems up</li> <li>Yes</li> </ul>	□ nder □	No standing the study materials? No		
<ul> <li>Yes</li> <li>6. Did you have any problems up</li> <li>Yes</li> </ul>	□ nder □	No standing the study materials?		
<ul> <li>Yes</li> <li>6. Did you have any problems up</li> <li>Yes</li> </ul>	□ nder □	No standing the study materials? No		
<ul> <li>Yes</li> <li>6. Did you have any problems up</li> <li>Yes</li> </ul>	□ nder □	No standing the study materials? No		
<ul> <li>Yes</li> <li>6. Did you have any problems up</li> <li>Yes</li> </ul>	□ nder □	No standing the study materials? No		
<ul> <li>Yes</li> <li>6. Did you have any problems up</li> <li>Yes</li> </ul>	nder	No standing the study materials? No ?		
<ul> <li>Yes</li> <li>6. Did you have any problems up</li> <li>Yes</li> <li>If yes, what needs to be impro</li> </ul>	nder D oved	No standing the study materials? No ?	ly? (I	Please circle one)
<ul> <li>Yes</li> <li>6. Did you have any problems up Yes</li> <li>If yes, what needs to be impro</li> <li>7. On a scale of 1–5, did this meet</li> </ul>	nder D oved	No standing the study materials? No ?	ly? (I	Please circle one)
<ul> <li>Yes</li> <li>6. Did you have any problems up Yes</li> <li>If yes, what needs to be impro</li> <li>7. On a scale of 1–5, did this meet</li> <li>1 Not helpful 2 Somewhat</li> </ul>	oved	No standing the study materials? No ?	ly? (I nelpt	Please circle one) ful 5 Extremely helpful y email or online.
<ul> <li>Yes</li> <li>6. Did you have any problems up Yes</li> <li>If yes, what needs to be impro</li> <li>7. On a scale of 1–5, did this meet</li> <li>1 Not helpful 2 Somewhat</li> </ul>	oved	No standing the study materials? No ?	ly? (I nelpt	Please circle one) ful 5 Extremely helpful y email or online.
<ul> <li>Yes</li> <li>6. Did you have any problems up any prob</li></ul>	eting	No standing the study materials? No ?	ly? (I nelpt	Please circle one) ful 5 Extremely helpful y email or online.
<ul> <li>Yes</li> <li>6. Did you have any problems und Yes</li> <li>If yes, what needs to be improved in the second secon</li></ul>	eting at he	No standing the study materials? No ? help you understand the stud lpful 3 Helpful 4 Very h ment form to the sign-in table t be received by 5 p.m. on Marc O Study	ly? (l nelpt or b h 21	Please circle one) ful 5 Extremely helpful y email or online. , 2017.
<ul> <li>Yes</li> <li>6. Did you have any problems up Yes</li> <li>If yes, what needs to be improved in the second second</li></ul>	eting at he	No standing the study materials? No ? help you understand the stud lpful 3 Helpful 4 Very h ment form to the sign-in table t be received by 5 p.m. on Marc O Study	ly? (l nelpt or b h 21	Please circle one) ful 5 Extremely helpful y email or online. , 2017.

Phase II

## Public Scoping Meeting INTERSTATE 10 AND STATE ROUTE 210

Thank you for attending today's meeting. Please take a few minutes to complete this comment form to help the study team better understand your views and opinions on the Interstate 10 (I-10) and State Route 210 (SR 210) Design Concept Report and Environmental Assessment.

### 1. Please check all that apply:

- Area Resident/Property
   Owner along SR 210
- Area Business Owner/ Employee along SR 210
- Representing a group along
   SR 210:
- Area Resident/Property Owner along I-10
- Area Business Owner/Employee along I-10

□ Representing a group along

- 🕅 Commuter
- □ Agency/Jurisdiction:
- □ Other:

### 2. Purpose statement for the project:

The purpose of the extension of SR 210 and improvements to I-10 are as follows:

I-10:

- Extend SR 210 south to a connection with I-10 to create an alternate route into Tucson's business district/downtown
- Improve I-10 traffic interchange functionality through interchange reconstruction, reconfiguration, removals or additions
- Increase I-10 capacity to meet future travel demands
- Improve local destination access

### Do you support the purpose of the project?

🕅 Yes	
Please expla	ain: Longoverque. I-10 is obsolete east of 56th
Needt	orepand all the way to Vail if developens
aregoi	no to be allowed to continue to build out there
Alvealli	you can only go the speed limit west of Haagneton.
Then to	cappic gets too congested to go speed mit.
🗆 No	
Please expla	ain:





I-10? (check all that apply)	s do	you have regarding the propo	sed	improvements to SR 210 and
🖾 Air Quality		Land Use		Visual Resources (Aesthetics,
Biological Resources		Neighborhood and Community		Line of Sight)
△ Cultural Resources	_	Considerations		Water Resources
(Archeological and Historic)		Noise		Other
Habitat Connectivity		Public Parks/Recreation		
Hazardous Materials		Title VI/Environmental Justice		·
4. What are the most important improvements? (check all that		NYA 20	the	proposed roadway
Accessibility and		Expandability/Flexibility		Social and Economic Conditions
Convenience		Integration into Existing	风	Traffic Impacts
🖾_ Capacity		Neighborhood		User Experience
		Private Property Impacts/		Other
	1223	Relocation/Land Acquisition		
Environmental Impacts:		Project Cost		3
	Ø.	Safety and Security		
5. Have you attended a previous	1		omr	nents regarding the project?
Yes	ß	No		
6. Did you have any problems u	nder	standing the study materials?		
Yes		No		
		7		
If yes, what needs to be impro	oved			
	oved			
	oved			
	oved			
If yes, what needs to be impro			L.2 /I	
If yes, what needs to be impro 7. On a scale of 1–5, did this mee	eting	ı help you understand the stud		
If yes, what needs to be impro	eting	ı help you understand the stud		
If yes, what needs to be impro 7. On a scale of 1–5, did this mee	eting	ı help you understand the stud		
If yes, what needs to be impro-	eting at he com	ı help you understand the stud	nelpt or b	ful 5 Extremely helpful y email or online.

Phase II

## **Public Scoping Meeting INTERSTATE 10 AND STATE ROUTE 210**

Thank you for attending today's meeting. Please take a few minutes to complete this comment form to help the study team better understand your views and opinions on the Interstate 10 (I-10) and State Route 210 (SR 210) Design Concept Report and Environmental Assessment.

#### 1. Please check all that apply:

- □ Area Resident/Property Owner along SR 210
- □ Area Business Owner/ Employee along SR 210
- □ Representing a group along SR 210:
- Area Resident/Property Owner along I-10
- □ Area Business Owner/Employee along I-10

□ Representing a group along

- □ Commuter
- □ Agency/Jurisdiction:
- □ Other:

### 2. Purpose statement for the project:

The purpose of the extension of SR 210 and improvements to I-10 are as follows:

1-10:

- Extend SR 210 south to a connection with I-10 to create an alternate route into Tucson's business district/downtown
- Improve I-10 traffic interchange functionality through interchange reconstruction, reconfiguration, removals or additions
- Increase I-10 capacity to meet future travel demands
- Improve local destination access

### Do you support the purpose of the project?

	Yes
	Please explain: 1-10 needs to be widened to accommadate
	traffic: I'm Not sure it needs the distributes etc
	Coulds
	X No
	Please explain: SR 210 docon + parz uny much traffic
H.	to cause down down to a high prosty for
	that many people, Most of the Iraffic of SE210
	aloes EAST on Gull Links hat south on Alughon
(.	2 Elosd control - Julian wash just south of 1-10 At
1-10:1-191	Roboth Road and SR 210; Golf Links Rd. Rollo to 26 they to 1-10 at AI Unantin
ADOT Proj Federal Pr	o Kolb Road and SR 210; Golflinks Rd. 16110 ect No. 010 PM 260 H7825 011 oject No. 010-E(210)A
February 2	

INTE	Public RSTATE 10 AND STATE	Scoping Meeting
	s do you have regarding the prop	
<ul> <li>Air Quality</li> <li>Biological Resources</li> <li>Cultural Resources (Archeological and Historic)</li> <li>Habitat Connectivity</li> <li>Hazardous Materials</li> </ul>	<ul> <li>Land Use</li> <li>Neighborhood and Community Considerations</li> <li>Noise</li> <li>Public Parks/Recreation</li> <li>Title VI/Environmental Justice</li> </ul>	<ul> <li>Visual Resources (Aesthetics, Line of Sight)</li> <li>Water Resources</li> <li>Other</li> <li>March by Stem, Schools</li> </ul>
4. What are the most important improvements? (check all tha	factors to consider when selecting	g the proposed roadway
<ul> <li>Accessibility and Convenience</li> <li>Capacity</li> <li>Congestion</li> <li>Constructability</li> <li>Environmental Impacts:</li> </ul> 5. Have you attended a previous <ul> <li>Yes</li> </ul> 6. Did you have any problems us <ul> <li>Yes</li> </ul>	<ul> <li>Expandability/Flexibility</li> <li>Expandability/Flexibility</li> <li>Integration into Existing Neighborhood</li> <li>Private Property Impacts/ Relocation/Land Acquisition</li> <li>Project Cost</li> <li>Safety and Security</li> <li>Safety and Security</li> <li>Safety and Security</li> <li>Safety and Security</li> <li>No</li> <li>No</li> <li>No</li> <li>No</li> </ul>	2
1 Not helpful 2 Somewhat	eting help you understand the stu at helpful 3 Helpful 4 Very comment form to the sign-in table must be received by 5 p.m. on Mar	helpful 5 Extremely helpful
Mail: ADOT C/01-10 and S         101 N. 1st Avenue, S         Phoenix, AZ 85003         Email: i10SR210Study@he	uite 1950 Fax: 602	2-385-1620 www.azdot.gov/i10SR210study

## Public Scoping Meeting **INTERSTATE 10 AND STATE ROUTE 210**

Phase II

Thank you for attending today's meeting. Please take a few minutes to complete this comment form to help the study team better understand your views and opinions on the Interstate 10 (I-10) and State Route 210 (SR 210) Design Concept Report and Environmental Assessment.

### 1. Please check all that apply:

- □ Area Resident/Property Owner along SR 210
- □ Area Business Owner/ Employee along SR 210
- Representing a group along SR 210:
- □ Area Resident/Property Owner along I-10
- □ Commuter
- □ Agency/Jurisdiction:
- along I-10 Representing a group along

Area Business Owner/Employee

Other:

### 2. Purpose statement for the project:

The purpose of the extension of SR 210 and improvements to I-10 are as follows:

I-10:

- Extend SR 210 south to a connection with I-10 to create an alternate route into Tucson's business district/downtown
- Improve I-10 traffic interchange functionality through interchange reconstruction, reconfiguration, removals or additions
- Increase I-10 capacity to meet future travel demands
- Improve local destination access

### Do you support the purpose of the project?

Yes Please explain: I Intrest in	Better Flow of Tocsor area to	- Traffic	- Safer a	on Kamps.	Increas
	ncrease the to decrease				
No Please explain:					







_	
	Public Scoping Meeting
	INTERSTATE 10 AND STATE ROUTE 210 - Phase II
	3. What environmental concerns do you have regarding the proposed improvements to SR 210 and
AUL -	I-10? (check all that apply)
	<ul> <li>□ Air Quality</li> <li>□ Land Use</li> <li>□ Visual Resources (Aesthetics, Line of Sight)</li> </ul>
	Cultural Resources Considerations Water Resources Water Resources
	(Archeological and Historic)
	□ Habitat Connectivity □ Public Parks/Recreation
	□ Hazardous Materials □ Title VI/Environmental Justice
	4. What are the most important factors to consider when selecting the proposed roadway
	improvements? (check all that apply)
	Accessibility and 🛛 Expandability/Flexibility 🗆 Social and Economic Conditions
	Convenience   Integration into Existing
	Capacity Neighborhood 🗆 User Experience
	Congestion  Private Property Impacts/ Constructability Relocation/Land Acquisition Other
	Environmental Impacts:     Impacts:     Safety and Security
100	5. Have you attended a previous I-10/SR 210 meeting or provided comments regarding the project?
	□ Yes DQ No
	6. Did you have any problems understanding the study materials?
	□ Yes DQ No
	If yes, what needs to be improved?
	· · · · · · · · · · · · · · · · · · ·
	7. On a scale of 1–5, did this meeting help you understand the study? (Please circle one)
0,000	1 Not helpful 2 Somewhat helpful 3 Helpful 4 Very helpful 5 Extremely helpful
	Please return completed comment form to the sign-in table or by email or online.
	All comments must be received by 5 p.m. on March 21, 2017.
	Mail: ADOT c/o I-10 and SR 210 Study
	101 N. 1st Avenue, Suite 1950 Fax: 602-385-1620
	Phoenix, AZ 85003
	Email: i10SR210Study@hdrinc.com Online: www.azdot.gov/i10SR210study

## Public Scoping Meeting INTERSTATE 10 AND STATE ROUTE 210

Phase II

Thank you for attending today's meeting. Please take a few minutes to complete this comment form to help the study team better understand your views and opinions on the Interstate 10 (I-10) and State Route 210 (SR 210) Design Concept Report and Environmental Assessment.

#### 1. Please check all that apply:

- Area Resident/Property
   Owner along SR 210
- Area Business Owner/ Employee along SR 210
- Representing a group along
   SR 210:
- Area Resident/Property Owner along I-10
- Area Business Owner/Employee along I-10

□ Representing a group along

- Commuter
- □ Agency/Jurisdiction:
- □ Other:

#### 2. Purpose statement for the project:

The purpose of the extension of SR 210 and improvements to I-10 are as follows:

1-10:

- Extend SR 210 south to a connection with I-10 to create an alternate route into Tucson's business district/downtown
- Improve I-10 traffic interchange functionality through interchange reconstruction, reconfiguration, removals or additions
- Increase I-10 capacity to meet future travel demands
- Improve local destination access

#### Do you support the purpose of the project?

I-10; I-19 to Kolb Road and SR 210; Golf Links Rd. to I-10 ADOT Project No. 010 PM 260 H7825 01L Federal Project No. 010-E(210)A



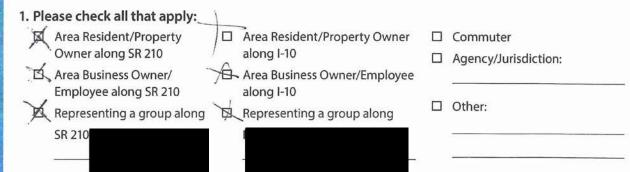




Cultural Resources Archeological and Historic) Habitat Connectivity		Considerations		Water Resources
Habitat Connectivity		Noise		e uner
		Public Parks/Recreation		None
Hazardous Materials		Title VI/Environmental Justice		.i <del></del>
			the	proposed roadway
Accessibility and		Expandability/Flexibility		Social and Economic Conditio
		Integration into Existing		Traffic Impacts
				User Experience
-				Other
				() <del></del>
innonnentai impuets.		Safety and Security		
/es	nder R	<b>standing the study materials?</b> No		(83) 200A 21 76
	it ne	apiul 3 neipiul 4 veryi	ieipi	S Extremely helpful
	scale of 1–5, did this mee	covements? (check all that application onvenience improved in a pacity isongestion improved in the second of 1–5, did this meeting	covements? (check all that apply)   accessibility and   ionvenience   integration into Existing   apacity   iongestion   ionstructability   nvironmental Impacts:   ion   ionu attended a previous I-10/SR 210 meeting or provided of es   ionu have any problems understanding the study materials?   es   ionu have any problems understanding the study materials?   es   ionu have any problems understanding the study materials?   es   ionu have any problems understanding the study materials?   es   ionu have any problems understanding the study materials?   es   ionu have any problems understanding the study materials?   es   ionu have any problems understanding the study materials?   es   ionu have any problems understanding the study materials?   es   ionu have any problems understanding the study materials?   es   ionu have any problems understanding the study materials?   es   ionu have any problems understanding the study materials?	accessibility and Expandability/Flexibility   convenience Integration into Existing   apacity Neighborhood   congestion Private Property Impacts/   constructability Relocation/Land Acquisition   onstructability Project Cost   onstructability Safety and Security   e you attended a previous I-10/SR 210 meeting or provided comres you have any problems understanding the study materials? es what needs to be improved? scale of 1–5, did this meeting help you understand the study? (find the study)?

## Public Scoping Meeting INTERSTATE 10 AND STATE ROUTE 210 Phase II

Thank you for attending today's meeting. Please take a few minutes to complete this comment form to help the study team better understand your views and opinions on the Interstate 10 (I-10) and State Route 210 (SR 210) Design Concept Report and Environmental Assessment.



#### 2. Purpose statement for the project:

The purpose of the extension of SR 210 and improvements to I-10 are as follows:

- Extend SR 210 south to a connection with I-10 to create an alternate route into Tucson's business district/downtown
- Improve I-10 traffic interchange functionality through interchange reconstruction, reconfiguration, removals or additions
- Increase I-10 capacity to meet future travel demands
- Improve local destination access

0+

Do you support the purpose of the project?

Yes R expens-Please explain: in a Or No Please explain 1-10; 1-19 to Kolb Road d 8 ADOT Project No. 010 PM 260 H7825 01L Federal Highway Administration Federal Project No. 010-E(210)A Gn

Public Scoping Meeting
INTERSTATE 10 AND STATE ROUTE 210 - Phase II
3. What environmental concerns do you have regarding the proposed improvements to SR 210 and I-10? (check all that apply)
<ul> <li>Air Quality</li> <li>Biological Resources</li> <li>Cultural Resources</li> <li>Archeological and Historic)</li> <li>Habitat Connectivity</li> <li>Land Use</li> <li>Neighborhood and Community</li> <li>Neighborhood and Community</li> <li>Visual Resources (Aesthetics, Line of Sight)</li> <li>Water Resources</li> <li>Other</li> <li>Other</li> </ul>
Hazardous Materials     Title VI/Environmental Justice
<ul> <li>4. What are the most important factors to consider when selecting the proposed roadway improvements? (check all that apply)</li> <li>Accessibility and Expandability/Flexibility I Social and Economic Conditions Convenience Integration into Existing Neighborhood Integration Into Existing Neighborhood</li> <li>Capacity Neighborhood I Private Property Impacts/ Relocation/Land Acquisition</li> <li>Constructability</li> <li>Project Cost</li> </ul>
Environmental Impacts:     Project Cost     Safety and Security
<ul> <li>5. Have you attended a previous I-10/SR 210 meeting or provided comments regarding the project?</li> <li>Yes</li> <li>No</li> <li>6. Did you have any problems understanding the study materials?</li> </ul>
□ Yes □ No
If yes, what needs to be improved?
Please return completed comment form to the sign-in table or by email or online. All comments must be received by 5 p.m. on March 21, 2017.
Mail: ADOT c/o I-10 and SR 210 Study 101 N. 1st Avenue, Suite 1950 Phoenix, AZ 85003
Email: i10SR210Study@hdrinc.com Online: www.azdot.gov/i10SR210study

## **Public Scoping Meeting INTERSTATE 10 AND STATE ROUTE 210**

Phase II

Thank you for attending today's meeting. Please take a few minutes to complete this comment form to help the study team better understand your views and opinions on the Interstate 10 (I-10) and State Route 210 (SR 210) Design Concept Report and Environmental Assessment.

1. Please check all that apply:	/		
Area Resident/Property	Area Resident/Property Owner	Commuter	
Owner along SR 210	along I-10	Agency/Jurisdiction:	
Area Business Owner/ Employee along SR 210	Area Business Owner/Employee along I-10		
Representing a group along	Representing a group along	Other:	
	I-10;		_
2. Purpose statement for the pr			
2. Fulpose statement for the pr	oject.		

The purpose of the extension of SR 210 and improvements to I-10 are as follows:

- Extend SR 210 south to a connection with I-10 to create an alternate route into Tucson's business district/downtown
- Improve I-10 traffic interchange functionality through interchange reconstruction, reconfiguration, removals or additions
- Increase I-10 capacity to meet future travel demands
- Improve local destination access

Could

#### Do you support the purpose of the project?

2	Yes a Dals - WES But
	Please explain: <u>GUCLIS - GES IDMET</u>
	NO - because issiens
¢.	The treat Kino sports parte - noise, and congestion will ser
	Please explain: but the placement is 700 st away
	from My +55 manufactures home park of benson twoy hope
1	to the shiller wash - the heise and sharps concersion
	The amitty plused Dark - I have a very Stable
10	o Kollo Road and SR 210; Galf Links Rd. to 1-10 CIVOUR of residents who Own their own
ie	ADDT Crederal Highway RTA
20	NONES, but why will propaking not store

THE S		
		Public Scoping Meeting
	UNI E	RSTATE 10 AND STATE ROUTE 210 - Phase II
	3. What environmental concern I-10? (check all that apply)	ns do you have regarding the proposed improvements to SR 210 and
	Air Quality	Tar Land Use Tar Visual Resources (Aesthetics,
	Biological Resources	Neighborhood and Community Line of Sight)
	Cultural Resources	Considerations   Water Resources
	(Archeological and Historic)	Noise 🗆 Other
	Habitat Connectivity	Public Parks/Recreation
	Hazardous Materials	Title VI/Environmental Justice
	4. What are the most importan improvements? (check all that	t factors to consider when selecting the proposed roadway
	□ Accessibility and	Expandability/Flexibility
	Convenience	Integration into Existing
	- Capacity	Neighborhood User Experience
10 10	- E Congestion	Private Property Impacts/     Other
	Constructability	Relocation/Land Acquisition
	Environmental Impacts:	Project Cost
	, .	Safety and Security
	5 Il	
	S. Have you attended a previou Previou Previou	s I-10/SR 210 meeting or provided comments regarding the project?
ALL R	6. Did you have any problems u	inderstanding the study materials?
the second	Yes	No No
	If yes, what needs to be impr	oved?
	÷	
	·	
	7. On a scale of 1–5, did this me	eting help you understand the study? (Please circle one)
	1 Not helpful 2 Somewh	at helpful 3 Helpful 4 Very helpful 5 Extremely helpful
	Please return completed	comment form to the sign-in table or by email or online.
		must be received by 5 p.m. on March 21, 2017.
	Mail: ADOT c/o I-10 and S	
	101 N. 1st Avenue, S Phoenix, AZ 85003	Suite 1950 Fax: 602-385-1620
	Email: i10SR210Study@h	drinc.com Online: www.azdot.gov/I105R210study

I

Phase II

## Public Scoping Meeting INTERSTATE 10 AND STATE ROUTE 210

Thank you for attending today's meeting. Please take a few minutes to complete this comment form to help the study team better understand your views and opinions on the Interstate 10 (I-10) and State Route 210 (SR 210) Design Concept Report and Environmental Assessment.

#### 1. Please check all that apply:

- Area Resident/Property
   Owner along SR 210
- Area Business Owner/ Employee along SR 210
- Representing a group along
   SR 210:
- Area Resident/Property Owner along I-10
- Area Business Owner/Employee along I-10

□ Representing a group along

- □ Commuter
- □ Agency/Jurisdiction:
- □ Other:

#### 2. Purpose statement for the project:

The purpose of the extension of SR 210 and improvements to I-10 are as follows:

I-10:

- Extend SR 210 south to a connection with I-10 to create an alternate route into Tucson's business district/downtown
- Improve I-10 traffic interchange functionality through interchange reconstruction, reconfiguration, removals or additions
- Increase I-10 capacity to meet future travel demands
- Improve local destination access

V-

#### Do you support the purpose of the project?

Please explain: 	itry in	provener U increae	nt fe	traff	te fle c	u in Iy, I	and lemenat
seme rocel	ræge, a	nduien e	<u>xpediti</u>	emergé	incy ve	Micle.	nouty.
□ No							
Please explain:							

I-10; I-19 to Kolb Road and SR 210; Golf Links Rd. to I-10 ADOT Project No. 010 PM 260 H7825 01L Federal Project No. 010-E(210)A



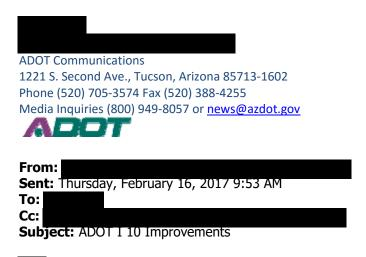


		A-20125-1-		1000	
			Public S	Sco	oping Meeting
	INTE	RSI	TATE 10 AND STATE	RC	DUTE 210 – Phase II
	Vhat environmental concern ·10? (check all that apply)	ıs do	you have regarding the propo	sed	improvements to SR 210 and
je c	<ul><li>Air Quality</li><li>Biological Resources</li></ul>		Land Use Neighborhood and Community Considerations		Visual Resources (Aesthetics, Line of Sight) Water Resources
	(Archeological and Historic)	_	Noise		Other
E			Public Parks/Recreation Title VI/Environmental Justice		
			ors to consider when selecting	the	proposed roadway
<u>E</u>	Accessibility and		Expandability/Flexibility		Social and Economic Conditions
С	Convenience Capacity	ŝ	Integration into Existing Neighborhood		Traffic Impacts
	4 (2) (2)	П	Private Property Impacts/		User Experience
			Relocation/Land Acquisition		Other
			Project Cost		
	15 		Safety and Security		
5.6	lave you attended a previou	s I-10	)/SR 210 meeting or provided o	omi	ments regarding the project?
1	Yes		No		inents regularing the project.
The second second	<b>Did you have any problems u</b> ] Yes	indei Ø	rstanding the study materials? No		
H	f yes, what needs to be impr	ovec	l?		
-					
- 1					
-					
7. C		1.0	g help you understand the stud		
1	Not helpful 2 Somewh	at he	elpful 3 Helpful (4)Very l	nelp	ful 5 Extremely helpful
			iment form to the sign-in table t be received by 5 p.m. on Marc		the second state of the se
	Mail: ADOT c/o I-10 and S 101 N. 1st Avenue, S Phoenix, AZ 85003			-385	-1620
	Email: i10SR210Study@h	drinc	.com Online: V	www	v.azdot.gov/i10SR210study

# **Email Comments**

Thursday, February 16, 2017 10:08 AM
FW: ADOT I 10 Improvements
Follow up
Flagged

This came from one of our attendees last night. He notes that he plans to submit a formal comment, but I figured I'd share this as well.



I would like to thank you and your staff for last nights program. My wife and I found it very informative.

After spending 15 years full timing in our RV and traveling coast to coast on our country's interstate systems in many our major cities we have seen the various attempts to handling the traffic volume. We have found that separating the local traffic from the thru traffic is the most effective. I will complete the online comment form. I have also distributed the hand out from last night to our home owners group.

Thank you for keeping me the loop on this. Feel free to contact me.

Thanks again



Confidentiality and Nondisclosure Notice: This email transmission and any attachments are intended for use by the person(s)/entity(ies) named above and may contain confidential/privileged information. Any unauthorized use, disclosure or distribution is strictly prohibited. If you are not the intended recipient, please contact the sender by email, and delete or destroy all copies plus attachments.

From:	
To:	i10SR210Study
Cc:	
Subject:	I10 SR210 Study
Date:	Thursday, February 16, 2017 11:33:55 AM

I attempted to submit these comments on the web site <u>http://www.azdot.gov/planning/transportation-studies/i-10-and-sr-210-feasibility-study</u>, but I got an error message after clicking on "submit".

All of the alternatives look like they will eliminate the current 110 on ramps at Park Ave., making access to 110 from the South Park Ave. area much more difficult. Those on ramps are the easiest way for me to access 110 and are used by many people who visit the Walmart, Costco and movie theater just north of 110 at The Bridges. The proposed changes will require crossing the much more congested 6th Ave. before getting to a westbound on ramp and going to Kino for an eastbound on ramp. Also, it looks like the elimination of the current wrap around exit from eastbound 110 to northbound Kino will necessitate an additional traffic light on Kino, just south of 110 adding to congestion there. These changes will make access to 110 much harder and slower for all those who currently use the Park Ave. on ramps.

Sincerely Yours

From:	
To:	i10SR210Study
Subject:	ADOT I-10 and SR 210 Study
Date:	Tuesday, February 21, 2017 5:06:19 PM
Attachments:	IMG.pdf

Please find the attached Comment Form.

Afternoon,

UNS Energy Corporation would like to provide comments regarding the potential impacts to electrical generation and distribution facilities with regard to the proposed ADOT I-10, SR210 phase II study. The following email is directed as a place holder for UNS Energy Corporation as a major stake holder in the public comment process.

At this time a high level evaluation is being conducted. UNS is aware of modifications being considered at this time based on public comment received during the February 15<sup>th</sup> meeting. Please accept this email as our notice for more input on the proposed project. Please respond as needed to inform receipt of this public notification.

Thank you,



# **Online Comments**

Submitted On	Comments
2/15/2017 3:17 PM	My wife and I live in southern Cochise County and we drive to Tucson and/or Phoenix on the I-10 an average of 5-6 times per month. I am in support of both proposals - Kolb Rd to as far a Marana would greatly improve the traffic flow through and around Tucson. Also, connecting the Aviation Hwy to I-10 at Alvernon would be a great im the east - the direction we usually approach from. Currently when I use the Aviation Hwy, it appears to be underutilized. I think the big curve in the Aviation Hwy around flow through that area if traffic will be increased by an intersection of the Aviation Hwy with I-10. Right now it is not a problem because traffic going through the curve is congestion and traffic accidents if the volume of traffic is increased with an Aviation Hwy intersection at I-10.
2/16/2017 5:47 AM	Hi, as someone who drives all these streets everyday I think it would be a great idea. Traffic would be a lot smoother.
2/16/2017 8:37 PM	All of the alternatives look like they will eliminate the current I10 on ramps at Park Ave., making access to I10 from the South Park Ave. area much more difficult. Those of used by many people who visit the Walmart, Costco and movie theater just north of I10 at The Bridges. The proposed changes will require crossing the much more congrand going to Kino for an eastbound on ramp. Also, it looks like the elimination of the current wrap around exit from eastbound I10 to northbound Kino will necessitate a to congestion there. These changes will make access to I10 much harder and slower for all those who currently use the Park Ave. on ramps.
2/17/2017 2:57 AM	This is a great step in the right direction. The city transportation system needs to keep up with all the expansion of homes and population. This freeway should have be
2/17/2017 4:59 PM	I was hoping that this phase would extend out to SR 83. Our exits are a mess, with exiting traffic backing out on the interstate, we need solutions sooner then the next p just adding more interstate lanes. Adding lanes has not worked in other cities.
3/7/2017 5:40 PM	I am for the improvements on I10. As a property owner on the South West side of I10 there is a noise concern. On I10 between mile marker 267 and 268 there is a wash isn't level with the road surface. As a result empty trash haulers with empty roll-offs coming back from the near-by dump hit the low spot on the road. A very loud bang construction trash containers act as a loud speaker and amplify the sound. I would like to see this problem fixed if the road improvements go through.
3/9/2017 1:29 AM	Nothing
3/9/2017 6:15 AM	The expanison of Interstate 10 to four lanes each direction from I-19 to kolb is something that needs to happen very quickly. That area is very dangerous and outdated. A interchange similar to the one at I-19 and I-10 to connect SR-210 to I-10. SR-210 needs to be explanded onto what is now Alvernon Way as a free flowing freeway with n freeway east onto what it now Gloflinks all the way to Houghton to help facilitate east-west Tucson traffic.

s - a separation of local and through traffic along I-10 from improvement for traffic headed to downtown Tucson from ind Country Club Rd. should be changed to improve traffic e is light. However, I think the curve will be an area of

se on ramps are the easiest way for me to access I10 and are ongested 6th Ave. before getting to a westbound on ramp e an additional traffic light on Kino, just south of I10 adding

been expanded yesterday

phase. I believe collector lanes are a better solution then

ish that goes under the freeway. The wash is concrete and ng bang carries through the neighborhood the empty

d. At I-10, and Alvernon way, there needs to be an h no stops. SR-210 should also be expanded as a free flowing

Submitted On	Comments
3/9/2017 1:23 PM	I am for the expansion. It will make Tucson better.
3/9/2017 2:04 PM	It's been proven time after time that building more roads and adding more lanes just increases traffic instead of decreasing traffic. What ADOT needs to focus on and sh problem and adding highways or roads will never fix that. If ADOT cannot maintain the roads and highways we have now, why in the world would you want more roadw taxes for good roads now wheres my money going?! All your going to do is build a highway that you cannot maintain and turn around and demand we pay more taxes. A money disappears and a year or two later you want more tax dollars like a loser on welfare.
3/9/2017 2:13 PM	Growth and expansion are inevitable and must be met to facilitate movement and reduce accidents. In the interim, restricting large trucks from using both lanes to pass
3/9/2017 2:43 PM	As an East side resident, getting across town or to I10 has long been cumbersome at best. Any expansion of I10 & SR210 is highly welcomed from my view point an is lor
3/9/2017 2:56 PM	Thank God that we are expanding our freeway options, and I believe that widening I-10 is for everyone's best interests. But expanding Aviation Freeway to SE I-10 doesn headaches are getting from East to West an vice versa. With Aviation Freeway running parallel to I-10, it doesn't help at all. A Tanque Verde to River Rd to I-10 freeway create a loop. Our "Old Pueblo" isnt much of a "Pueblo" anymore. We have a city and if we want to survive, we need to start acting like a city. A real freeway/highway sy freeway will not help as much as planners think it will.
3/9/2017 3:13 PM	Here's a general comment. Can we fix one area at a time, instead of 1000 areas at the same time? Oh and since we have actually been paying taxes for centuries, can the nonsense that will be needing repairs in 10 minutes?
3/9/2017 8:01 AM	Although I dread hearing about another possible road project to hit our streets, it'll be better to get stuff done while you can before a seemingly simple improvement no later on down the road. You see, if you guys are projecting the south east side to become the next big boom town of Tucson, this improvement will be necessary at som like this when you're more congested in that area once the area starts to fill up. It seems with most projects going on in a lot of towns that they always forget to plan ah additions are needed, it just makes it worse for everyone when things could have been avoided and if things were done right the first time. If we are already talking abo makes sense to build the infrastructure now so that when things are built and the people are there, this will be something you won't have to worry about and you can m
3/9/2017 11:19 AM	I live in Rita Ranch and I commute to Sierra Vista for work. I also have a young child who has activities around Tucson. I am enthusiastically behind this proposed project Valencia to I-10, especially the bridge. I would also encourage better roads connecting Vail neighborhoods to I-10.

share with the community that over population is the dways?!! Fix our damn roads we have now!! I've paid my s. And then we pay and guess what...nothing gets fixed the

ass one another would be advisable.

long overdue in my opinion

esnt do much for most of Tucson. The major travel ay would be MUCH better for Tucson's future. Possibly even y system is a great start. Unfortunately, the Aviation/Barraza

the roads be really fixed, and not covered up cheap

now ends up becoming a more urgent and necessary one ome point and it makes absolutely no sense to start a project ahead and when they figure out improvements and bout big development and a further need for this, it only n move onto other projects. Thanks!

ect. I hope that it will include a plan to widen Houghton from

Comments
I currently live in Mesa but I am an alumnus of the University of Arizona; I still visit Tucson on a semi-regular basis and currently plan to retire in Tucson. This plan for I-1 the original SR 210 was first opened. I am in favor of the first option as presented in your document. To me, there is absolutely no reason, with the continued growth in basically a "rural" highway south of Ajo Way.
YES! This needs to be done. Tucson is only growing as it has been the last 10 years and traffic is only getting worse. Also Ajo road need to be widened west of I-19 all the
The time and congestion of getting across Tucson has become increasingly worse. I own a delivery business and it is daily that we have traffic issues traveling east to we
Tucson is a city of cyclists! Any modifications to the freeway should include options for bicycles to safely cross the freeway. At this time it's possible for a cyclist to cross dangerous because traffic exiting the freeway merges onto Alvernon at high speed. A separate underpass / overpass at Alvernon and other locations would be extremely work project without accomodating the many cyclists who commute to work and ride for recreation in Tucson!
I am so for this I really hope they complete this project it is way overdue Tucson definitely needs this freeway
A "study" is not needed just open your eyes and see that the entire city of Tucson is gridlocked in every direction most every day, all day long. The 210 route should h study? Just another waste of time and money to determine what we already know! Let's get our HURF monies back from the state and use them for what they were into the state and use them for what they were into the state and use them for what they were into the state and use them for what they were into the state and use them for what they were into the state and use them for what they were into the state and use them for what they were into the state and use them for what they were into the state and use them for what they were into the state and use them for what they were into the state and use them for what they were into the state and use them for what they were into the state and use them for what they were into the state and use them for what they were into the state and use th
City of Tucson traffic is only going to get worse, locals are paying the price of their lack of proper planning when it came down to future growth. Right now it is not too la inevitable future growth and added congestion, I feel this project is a good start toward implementing a proper transit management plan, especially with the possible ad far south side of the metro.
I think it would be more accurate to say that, this project is for enhancement of the I-10 corridor thru Tucson than renhancing east west travel thru Tucson. I would say northeast side of Tucson in getting to the west side of Tuscan. At best it may help SOUTHEAST to NORTHWEST traffic thru Tucson. Sell it for what it is "an upgrade to I-1
-

I-10 and SR 210 is awesome and long overdue. I recall when in the southern neighborhoods of Tucson, why I-10 is still

the way to mission road that traffic there is HORRIBLE.

west. Please give this proposal much consideration.

ross the freeway on the overpass at Alvernon, but it's nely beneficial to cyclist safety. Please don't do a freeway

d have connected with I-10 years ago. Why do we need a intended in the first place.

o late to implement new planning to accommodate e addition of Interstate 11 and the Sonoran Corridor on the

ay that is it will not benefit any t one on the east and I-10 thru the city."

Submitted On	Comments
3/13/2017 4:34 AM	As far as expanding the I-10 Alvernon link to the 210 - to me it will be a waste of money. This was advertised or pitched as helping the east area residents to get downtow to get off at Alvernon to connect with the 210. You can simply stay on I-10 and get off at Congress and be downtown. People from say Houghton and Golflinks will just can living north of Golflinks will just take their prospective east west routes to get to downtown. As far as the widening of I-10 goes, it should be widened from where it narr if not Wentworth. The traffic is now becoming terrible and will only continue to get worse. Traffic on I-10 at Rita backs up onto I-10 regularly and it is the same at the Ho until well past Wentworth. This is a problem with semi trucks slowing and plugging up the interstate. The time to widen this section of I-10 is now!!!
3/14/2017 9:39 PM	I do not like the collector-distributor (C-D) roadway concept. One problem is if you get on by accident into the C-D you can't get off. My brother and wife got on a C-D in to backtrack. Can be confusing for tourists and we don't want scare tourist away. I am happy to see State Route 210 being extended to I-10. A lot of people north and e Currently the only way is to drive south to get to I-10 or go through downtown. The extension will ease the problem. I don't think that people going downtown will use interchange at Kolb and I-10. Very ambitious. I think that you need to check with PAG to ensure their projections are good. I am not sure 200,000 people will be living so of state land that would need to be released. Your drawings of intersections off I-10 shows Alvernon Way, Wilmot, Kolb and Houghton as 4 ways to get off I-10 and go not past Valencia but a tourist can't use that road to keep going north of DM. So you are limiting capability of getting off I-10 to Alvernon, Kolb and Houghton. That puts a loon the east side.
3/21/2017 8:51 PM	I attended the Community meeting & was very disappointed at the lack of information available. No questions regarding Personal/Private property & Business were allo realistically Public will know at the Hearing next Year (2018). The only issue that was addressed was Should there be Fast track for Truckers With barriers for 5 miles aro accident in those lines how will ER Response Teams get to them? When I questioned how it would effect Los Ninos school & Park, & the Bike Loop I was told there wasn which was inaccurate & not accurate to scale. I'm concerned about about the water drainage & collection due to toxins& Zika virus-mosquitos. Noise & losing their hom effected. I look forward to the next meeting. Hopefully more information will be available.
3/21/2017 10:35 PM	After reviewing the feasibility study Re: I10 SR210 my major concern is the Drainage Easement on the South East side of the interchange. I'm concerned about it being t stagnating water especially in the heat. The smell would be atrocious! Would it be a breeding ground for mosquitoes? Or Toxic runoff collection system? What is the p School & Park survive? Canada & Dover Streets still be there? And how does all this effect the values of the local homes. Wish someone was willing to be honest with the be so much better. THANK YOU
3/21/2017 10:55 PM	To Whom It May Concern, As concerned residents of the South Park Community we would like to comment on the feasibility study underway for I-10 and specifically related to the Park Ave exit. A understand the following: the study describes improving the ramps at Park Avenue and the existing width of Park near the interstate is enough to accommodate the changes without taking more In some way, shape or form improvements are "needed" because there is too much traffic, especially in the morning, exiting on to Park Avenue from I-10 and the exits a isn't safe people are weaving in and out of traffic and it's causing a lot of crashes (although this isn't as big of an issue at Park Avenue as it is closer to the other ramps). All proposed alternatives for the Park Avenue ramp will occur in existing ADOT right-of-way and no taking of property is expected. As long time residents of the Park Avenue Community we are concerned about the following impacts to our community and ask that you consider our concerns during the - Additional noise created by increased traffic - Increase in property values - detriment to the community fabric and heritage - Increased traffic will pose additional danger to neighborhood children playing, pedestrians, and cyclists traveling to neighborhood destinations - threat to environmental health due to increased air pollution and litter
	Since the 1940s the South Park Community has provided a sense of community to African Americans in Tucson and is an important Place for not only residents but for prattending schools and activities in the area, and those who attend our churches. We understand the challenges of accommodating increased traffic demands on the road negatively affected by this growth and we ask that you consider our people, our place, our heritage, and our value before making a final decision on this project. In your providing the community with the following to aid in mitigating the impacts of the increased traffic: - donation of trees or shrubbery placed along the major thoroughfares in the community to help decrease noise and provide an additional barrier between the homes a or landscape architect in planning the placement of these so that we do not encourage criminal behavior. - work with the community and other city agencies to develop policy mechanisms that will stabilize property taxes as values will increase due to the attractiveness of the Suggestions include homestead exemptions for current long time residents or using some of the Bridges Marketplace set-aside from the original development agreement - investigate the use/need for speed bumps or other traffic calming devices on major roadways

town. If you are coming from Vail via I-10 there is no reason t continue to use Golflinks and connect to the 210. Those arrows between Park and Campbell out to at least Houghton Houghton exit. From Kolb going east it is basically all up hill

D in El Paso and it took them a while to get off and they had d east of DM need a simple way to get to I-10 north bound. se the extension over to I-10. I was intrigued by the g south of I-10 at Kolb even in next 20 years. There is a lot north. That is not the case. Wilmot does go to the base just a lot of pressure on Kolb and Houghton for residents living

lowed. Was told perhaps at the next meting but, round Tucson. Most are in favor of this but, if there was an sn't a school or park So I had to point them out on the map mes, school, park, Meat Market, & Dollar General will be

g toxic - gasoline,oil... as well as environmental hazard from e proper system actual size?? Noise, Smell, & will Los Ninos the Actual size of this Project. Community Relations would

. After reading the most recent feasibility study we

re property along Park Avenue.

s are too sharp. Also, because the distance between ramps .

the decision-making process:

r people of all colors that patronize our businesses, families oadways and highway but once again our community will be our decision-making process we ask that you also consider

s and traffic. We'd also request the assistance of a designer

the area to development due to the increased traffic. The subsidize increased property tax valuations.

Submitted On	Comments
	- consider NO future widening of Park Avenue north of 36th Street as a means to deter additional traffic on neighborhood streets.
	If you have any questions please don't hesitate to reach out to us.
	Sincerely,

# **Telephone Comments**

#### CONTACT RECORD – ADOT I-10/SR 210 STUDY

INCOMING CALL		INCOMING CALL
DATE:		TIME:
FEBRUARY 21, 2017		5:04 PM
STAKEHOLDER:		ADDRESS:
PHONE:		EMAIL:
<b>REMARKS/QUESTIONS:</b>		
stated that sh	e had attempted to fax in c	omment forms, but was unsuccessful. She noted she owns
a 55+ community and the p		
		to her community.
RESPONSE:		
Responded via email ( her voicemail and email wi the project record.		10/SR 210 email account) that the study team had received vas noted that the comment forms would be included in
RESPONSE DATE:	RESPONSE TIME:	STAFF INITIAL:
FEBRUARY 28, 2017	1:40 PM	LS

#### CONTACT RECORD - ADOT I-10/SR 210 STUDY

INCOMING CALL	INCOMING CALL
DATE:	TIME:
FEBRUARY 22, 2017	1:26 PM
STAKEHOLDER:	ADDRESS:
PHONE:	EMAIL:
REMARKS/QUESTIONS:	
	he project/study area and inquired how it will affect his property
	he project/study area and inquired how it will affect his property.
	he project/study area and inquired how it will affect his property.
	he project/study area and inquired how it will affect his property.
	he project/study area and inquired how it will affect his property.
	he project/study area and inquired how it will affect his property.
	he project/study area and inquired how it will affect his property.
	he project/study area and inquired how it will affect his property.
	he project/study area and inquired how it will affect his property.
	he project/study area and inquired how it will affect his property.
	he project/study area and inquired how it will affect his property.
	he project/study area and inquired how it will affect his property.
	he project/study area and inquired how it will affect his property.
	he project/study area and inquired how it will affect his property.

#### **RESPONSE:**

Provided information on the current status of the project, noting that the study team is in the process of understanding the right-of-way needs. It was noted that right-of-way information would be shared at the next public meeting, tentatively planned for late 2017. The notification process for the public meetings was also discussed.

RESPONSE DATE:	RESPONSE TIME:	STAFF INITIAL:
FEBRUARY 28, 2017	4:25 PM	LS

#### CONTACT RECORD – ADOT I-10/SR 210 STUDY

INCOMING CALL DATE:		INCOMING CALL
MARCH 10, 2017		TIME: 10:04 AM
STAKEHOLDER:		ADDRESS:
PHONE:		EMAIL:
REMARKS/QUESTIONS:		
		rict and is wondering how the project will impact the
Los Ninos Elementary Schoo	Л.	
RESPONSE:		
	unded to Dued Olheut the nu	instruction for more than
inquiry was forw	arded to Brad Olbert, the pro	oject manager, for response.
	1	
RESPONSE DATE:	RESPONSE TIME:	STAFF INITIAL:
APRIL 10, 2017	6:40 PM	КА

# **Additional Comments**

Comments
Alvernon to I-10 I understand. Connecting SR210 to I-10 west of Tucson does not seem to be mentioned. This seems to be a critical part of the over-all goal of reducing t
I live in Corona De Tucson and work in Catalina. I drive this stretch of I-10 every work day. I see some good ideas in the drawings. Too bad this did not happen 5 years ag overdue and needs to provide better traffic flow for many years to come. Don't hold back, and it definitely needs to go out east to SR83. The only other thing that would Interstate from Benson up the San Pedro river valley, past San Manuel, then NW and join I-10 back up by Picacho Peak NW of Tucson. This might get some of the big t
All of the proposals show eliminating the Palo Verde Interchange with I-10. There should be at least connectivity with Palo Verde to serve traffic going north of I-10 due noticed that SR-810? (Gulf Links) shows up no where in the reports. This would be a great time to generate some ideas on how this road can connect better to SR-210 at Rd. and Craycroft Rd. On the western end of the 210. Are there any plans to build any braided ramps at St. Marys when this project gets completed? When the City of Tu consider.
As a citizen of this great city since 1982, I have longed for an east/west freeway. I am sure your department has looked at many options but I have to ask. Was there any continue down Kolb Road to Valencia to Mary Ann Cleveland then to Rita? To me this would add more users than the proposed route of running parallel to I10. Is the placents.
I currently just had a house built at rancho Valencia. I live at the end of East Fairy Duster Drive that is off of Swan if you need a better description of the location. The ho highway that is the highway was expanded or an corridor by-pass was made that either my home will be in the middle of the highway or so close that it will create a sign out the houses if either proposed plan goes into action. I am also currently in the military and if I move before this takes place it will probably make my resident impossi completion time for this project and what is your plan for the current residents that live along I-10. Any information will be helpful. Thanks!
It is a much needed project. The traffic going East out of Tucson has gotten much worse over the last 5 - 10 years.
The FS should include the potential impacts to project costs from the UPRR diesel plume in the shallow subsurface soils. I recall in 1995 when the portion of Barraza-Avia encountered a large amount of diesel contaminated soils during the construction of the UPRR bridge where the Barraza-Aviation Parkway terminates at Broadway Blvd and oversaw the remediation portion of the project to treat and dispose of impacted soils in cooperation with ADOT. Due the abance along the UPRR right-of-way there will be a high potential for encountering suspect impacted soils as this project ties into the proposed project alignment. Additionally, could potentially encounter contaminated shallow groundwater impacted from the subsurface soils saturated with diesel and Bunker C fuels.
Alternate 1.
-

g traffic in downtown Tucson.

ago. ADOT needs to take a big swing at this as it is long buld help would be to build a Tucson bypass highway or ig truck traffic out of Tucson.

ue to more densely development in that area. Also I've ) and I-10 as well as greade seperated interchanges at Swan f Tucson gets this portion complete it may be something to

any thought in continuing SR210 along Golf Links and then plan to develop SR210 for businesses? Anyway...that's my 2

house is located in the study area and is close enough the ignificant amount of noise pollution. Is there a plan to buy ssible to sell or rent out. Is there a plan or Estimated start or

Aviation Parkway that included the Broadway underpass Ivd. I was the project manager for the **second second** andoned in-place Bunker C and diesel pipeline that exists Iy, any deep excavation needed for caisson construction

Submitted On	Comments
2/14/2017 11:50 AM	I would love to see 210 continued and connected to I10. I frequently use this route to access downtown and it is by far the quickest in travel time. The only downside is
	usually backed up and slow downtown. I believe connecting 210 to I10 would alleviate some of the traffic downtown and on I10 where it goes through the downtown ar
	like to see this widened into 3 traffic lanes in each direction. There is pretty heavy traffic in this area and with it currently being only 2 lanes, traffic is slower moving and

e is if you are accessing I10 from here currently, traffic is n area. In regards to I10 between Kolb and Alvernon, I would nd congested at times.



Re: Interstate 10 and SR 210

February 6 2017

ADOT c/o I10 and SR 210 Study 101 North 1<sup>st</sup> Avenue. Suite 1950 Phoenix, Arizona 85003

Dear Sir,

I appreciate the invitation regarding the alternative routes for I 10 and SR 210 for the city of Tucson. Here is my input.

No doubt your propose design will relieve traffic congestion and may improve the flow of traffic. However, I think the most important issue here are the losses the community will face by displaced property and business owners. It will bring a major financial and domestic setback to hundreds and perhaps thousands of people. For these reasons, I don't think your plan is a good plan.

I 10 already is designed for straight through traffic with all its appropriate down town exits and frontage roads. I don't believe SR 210 needs to connect with I 10 at all. The only purpose it will serve is have another exit to down town Tucson. All would be a waste of federal and/or tax money.

From my point of view, Tucson doesn't need patch work to solve its traffic problems. I think what needs to be done is for City and County officials work together to fix the existing street roads first and then we can talk about I 10 and SR 210, first things first.

My recommendation is if you really want to improve traffic congestion and flow is to incorporate a loop interstate around the city of Tucson, kind of like the Texas Interstate 610 that surrounds the city of Houston.

Good luck with your Design Concept. It's been a pleasure to provide you with my input.

Sincerely

TWIMC,

Generally, I like this idea. (I10 to SR210 Project)

However - - - FIRST, what about a long-neglected small stretch of heavily used road that is in very bad shape and has been for years. <u>Valencia Rd. between Wilmot and Kolb.</u> In my opinion, this very short stretch of road, only about one mile, has been in need of resurfacing for YEARS. Recently it was repatched, AGAIN! And after the repatching it was bumpier than every - the patch job actually made it WORSE to drive on.

Please, before doing any new project, this stretch of Valencia Road needs attention, and has needed attention for far too long.

Thankyou for your kind consideration.



From:	
To:	i10SR210Study
Cc:	
Subject:	I-10- SR210 project
Date:	Thursday, February 09, 2017 8:09:45 AM
•	

Finally, something may be done about the awful mess encountered everyday on I-10 both east from Park Avenue to Valencia, and west from Alvernon to Park Avenue.

Going home, west on I-10, the Alvernon and Palo Verde onramps provide ample opportunity that is rarely passed up by motorists for accidents and constant slow-downs. This can often back traffic up and cause a bottleneck at those two areas.

Going to work at the ASPC-Tucson Complex State prison, the inside lane merging with traffic at Park is a constant problem and of very poor design. Perhaps it worked better 10 years ago, with 500,000 fewer cars, but it's a mess now.

After studying the design, it looks to be a great improvement over the present situation. May work start soon. It will probably last 5 years or more. But it will be worth the inconvenience.

