



TENTATIVE SCENARIO C





Summary of Dollars by Scenario C (\$000)

		2014	2015	2016	2017	2018	Total
Statewide	Apache	\$17,640	\$31,989	\$12,120	\$0	\$0	\$61,749
	Cochise	\$30,852	\$18,696	\$4,120	\$1,800	\$0	\$55,468
	Coconino	\$31,372	\$9,145	\$45,479	\$316	\$0	\$86,312
	Gila	\$13,336	\$13,702	\$1,523	\$0	\$0	\$28,561
	Graham	\$2,260	\$8,634	\$657	\$2,000	\$0	\$13,551
	Greenlee	\$795	\$4,540	\$0	\$0	\$0	\$5,335
	La Paz	\$2,320	\$9,871	\$31,250	\$0	\$0	\$43,441
	Maricopa	\$21,885	\$6,767	\$20,659	\$0	\$0	\$49,311
	Mohave	\$23,940	\$42,341	\$19,000	\$27,790	\$0	\$113,071
	Navajo	\$21,994	\$27,226	\$7,420	\$0	\$2,000	\$58,640
	Pima	\$4,570	\$8,084	\$9,500	\$0	\$0	\$22,154
	Pinal	\$28,620	\$8,055	\$13,828	\$2,000	\$0	\$52,503
	Santa Cruz	\$5,220	\$8,410	\$500	\$0	\$0	\$14,130
	Yavapai	\$42,280	\$53,842	\$13,035	\$0	\$6,000	\$115,157
	Yuma	\$13,950	\$14,140	\$60,858	\$2,500	\$0	\$91,448
	Statewide	\$8,600	\$9,720	\$7,620	\$5,100	\$1,200	\$32,240
	Total	\$269,634	\$275,162	\$247,569	\$41,506	\$9,200	\$843,071
Subprograms	Statewide	\$133,657	\$165,963	\$181,492	\$278,055	\$327,278	\$1,086,445
	Total	\$133,657	\$165,963	\$181,492	\$278,055	\$327,278	\$1,086,445
	Total	\$403,291	\$441,125	\$429,061	\$319,561	\$336,478	\$1,929,516



1614 C						Location									
1514 C	ItemNo/TRACS					31				FY 2014	FY 2015	FY 2016	FY 2017	FY 2018	Summary
\$1,000 (Estimate) \$1,000 (Estimate) \$1,000 (Estimate) \$2,0017 / D \$1,000 (Estimate) \$2,000 (Estimate) \$2,000 (Estimate) \$400 (Estimate)	11614 / C						S PARKWAY IN	ΓERS		\$1,000	0.2	0.2	0.2	90	\$1.00
		•	3 I KICT W	IIINON F	ROJECTS	intersection improvements			IIVI		• •	* -	* -	* -	
March Marc	\$1,000 (8		4	VIII	V	\/\ \\ \\ \\ \\ \\ \\ \\ \\ \\ \\ \\ \\				\$1,000	\$0	\$0	\$0	\$0	\$1,00
T714 / C	10017 / D	1 8							IM	\$0	\$0	\$0	\$2,500	\$0	\$2,50
1714 C 323, NEW LANDSCAPING Landscaping IM \$400 \$0 \$0 \$0 \$0 \$0 \$0	\$2,500 (E	Estimate)								\$0	\$0	\$0	\$2,500	\$0	\$2,50
1714 C 323, NEW LANDSCAPING Landscaping IM \$400 \$0 \$0 \$0 \$0 \$0 \$0		l 8	2	YU	Yuma	16TH STREET					· .	·			
1 8 7 YU Yuma	11714 / C								IM	\$400	\$0	\$0	\$0	\$0	\$40
\$44	\$400 (E	Estimate)								\$400	\$0	\$0	\$0	\$0	\$40
SECO ESTIMATE SECO SE															
1 8	15413 / H810201D	132, HIGHW <i>A</i>	AY SAFET			PE, Ph 1 and 2		0	HSIP	\$0	\$0	\$4,400	\$0	\$0	\$4,40
1814 H815801C	\$600 (E	Estimate)								\$0	\$0	\$4,400	\$0	\$0	\$4,40
\$13,817 (Estimate) 1							OME VALLEY								
\$13,817 (Estimate) 1 8	11814 / H815801C	111, PA	VEMENT F					7	IM	\$6,850	\$0	\$0	\$0	\$0	\$6,85
New D	\$13,817 (E	Estimate)		_						\$6,850	\$0	\$0	\$0	\$0	\$6,85
NH NH NH NH NH NH NH NH		l 8					WELLTON								
\$7,871 (Estimate) \$320 \$7,551 \$0 \$0 \$0 \$7,571 \$0 \$7,571 \$0 \$0 \$0 \$7,571 \$0 \$0 \$0 \$0 \$7,571 \$0 \$0 \$0 \$0 \$0 \$0 \$0 \$0 \$0 \$0 \$0 \$0 \$0	New / D					•		8		*	* -	* -	* -	* -	\$32
I 8 37 YU Yuma MP 37 TO MP 66 Design 29 NH \$0 \$320 \$0 \$0 \$0 \$334 \$0 \$0 \$334 \$0 \$0 \$334 \$0 \$0 \$334 \$0 \$0 \$334 \$0 \$0 \$334 \$0 \$0 \$334 \$0 \$0 \$334 \$0 \$0 \$334 \$0 \$0 \$334 \$0 \$0 \$334 \$0 \$0 \$334 \$0 \$0 \$334 \$0 \$0 \$334 \$0 \$0 \$334 \$0 \$0 \$334 \$0 \$0 \$334 \$0 \$0 \$334 \$0 \$0 \$0 \$334 \$0 \$0 \$0 \$334 \$0 \$0 \$0 \$334 \$0 \$0 \$0 \$334 \$0 \$0 \$0 \$334 \$0 \$0 \$0 \$334 \$0 \$0 \$0 \$334 \$0 \$0 \$0 \$0 \$0 \$0 \$0 \$	New / C	111, PA	VEMENT F			RR(5"TL,3"PL) + FR			NH	\$0	\$7,551	\$0	\$0	\$0	\$7,55
New / D 211, DESIGN SUPPORT Design 29 NH \$0 \$320 \$0 \$0 \$0 \$0 \$33, 163 \$0 \$0 \$0 \$0 \$33, 163 \$0 \$0 \$0 \$33, 163 \$0 \$0 \$0 \$33, 163 \$0 \$0 \$33, 163 \$0 \$0 \$33, 163 \$0 \$0 \$33, 163 \$0 \$0 \$33, 163 \$0 \$0 \$33, 163 \$0 \$0 \$33, 163 \$0 \$0 \$33, 163 \$0 \$0 \$33, 163 \$0 \$0 \$33, 163 \$0 \$0 \$33, 163 \$0 \$0 \$33, 163 \$0 \$0 \$33, 163 \$0 \$0 \$33, 163 \$0 \$0 \$0 \$0 \$33, 163 \$0 \$0 \$0 \$0 \$33, 163 \$0 \$0 \$0 \$0 \$33, 163 \$0 \$0 \$0 \$0 \$33, 163 \$0 \$0 \$0 \$0 \$33, 163 \$0 \$0 \$0 \$0 \$0 \$33, 163 \$0 \$0 \$0 \$0 \$0 \$33, 163 \$0 \$0 \$0 \$0 \$33, 163 \$0 \$0 \$0 \$0 \$0 \$0 \$0 \$0 \$0 \$0 \$0 \$0 \$0	\$7,871 (E	Estimate)								\$320	\$7,551	\$0	\$0	\$0	\$7,87
New / C		l 8													
STATEWIDE \$0 \$320 \$33,163 \$0 \$0 \$33,463 \$0 \$0 \$33,463 \$0 \$0 \$33,463 \$0 \$0 \$33,463 \$0 \$0 \$33,463 \$0 \$0 \$33,463 \$0 \$0 \$33,463 \$0 \$0 \$33,463 \$0 \$0 \$33,463 \$0 \$0 \$33,463 \$0 \$0 \$33,463 \$0 \$0 \$0 \$33,463 \$0 \$0 \$0 \$0 \$0 \$0 \$0 \$0 \$0 \$0 \$0 \$0 \$0	New / D					· ·		29	NH	\$0	\$320	\$0	\$0	\$0	\$32
	New / C	111, PA	VEMENT F						NH	\$0	\$0	\$33,163	\$0	\$0	\$33,16
New / D 211, DESIGN SUPPORT Design 18 NH \$0 \$320 \$0 \$0 \$0 \$0 \$0 \$0 \$0 \$0 \$0 \$0 \$0 \$0 \$0										\$0	\$320	\$33,163	\$0	\$0	\$33,48
New / C 111, PAVEMENT PRESERVATION - STATEWIDE		l 8													
\$21,319 (Estimate) \$21,319 (Estimate) \$0 \$320 \$21,319 \$0 \$0 \$21,619 \$0 \$320 \$21,319 \$0 \$0 \$21,619 \$0 \$320 \$21,319 \$0 \$0 \$0 \$21,619 \$0 \$320 \$21,319 \$0 \$0 \$0 \$21,619 \$0 \$320 \$14,923 \$0 \$0 \$0 \$0 \$0 \$0 \$0 \$0 \$0 \$0 \$0 \$0 \$0	New / D		211, D	ESIGN	SUPPORT	Design		18	NH	\$0	\$320	\$0	\$0	\$0	\$32
\$21,319 (Estimate) I 8 135 MA Yuma MP 135 TO MP 147.6 New / D 211, DESIGN SUPPORT Design 12 NH \$0 \$320 \$1,319 \$0 \$0 \$0 \$21,6 New / C 111, PAVEMENT PRESERVATION - STATEWIDE RR (5"TL; 3"PL)+FR NH \$0 \$320 \$14,923 \$0 \$0 \$14,923 I 8 163 PN Tucson SANTA ROSA WASH BR, STR #1092 & 1093 1914 / H827001C 123, BRIDGE SCOUR PROTECTION Scour Retrofit BR \$800 \$0 \$0 \$0 \$0 \$0 \$0 \$0 \$0 \$0 \$0 \$0 \$0 \$	New / C	111, PA	VEMENT I						NH	\$0	\$0	\$21,319	\$0	\$0	\$21,31
New / D 211, DESIGN SUPPORT Design 12 NH \$0 \$320 \$0 \$0 \$0 \$0 \$0 \$0 \$0 \$14,923 \$0 \$0 \$14,923 \$0 \$0 \$14,923 \$0 \$0 \$14,923 \$0 \$0 \$14,923 \$0 \$0 \$15,20 I 8 163 PN Tucson SANTA ROSA WASH BR, STR #1092 & 1093 SANTA ROSA WASH BR, STR #1092 & 1093 STATE WIGHT S	\$21,319 (E	Estimate)		<u> </u>	,,,,,,,,,,,,,,,,,,,,,,,,,,,,,,,,,,,,,,					\$0	\$320	\$21,319	\$0	\$0	\$21,63
New / C 111, PAVEMENT PRESERVATION - STATEWIDE RR (5"TL; 3"PL)+FR NH \$0 \$0 \$14,923 \$0 \$0 \$14,923 \$0 \$0 \$14,923 \$0 \$0 \$15,22 \$0 \$14,923 \$0 \$0 \$15,22 \$0 \$15,22 \$14,923 \$0 \$0 \$15,22 \$15,22 \$15,22 \$15,22 \$14,923 \$14,923 \$14,923 \$14,923 \$15,22		I 8	135	MA	Yuma	MP 135 TO MP 147.6									
STATEWIDE \$0 \$320 \$14,923 \$0 \$0 \$15,22 I 8 163 PN Tucson SANTA ROSA WASH BR, STR #1092 & 1093 1914 H827001C 123, BRIDGE SCOUR PROTECTION Scour Retrofit BR \$800 \$0 \$0 \$0 \$0 \$0 \$0 \$0 \$0 \$0 \$0 \$0 \$0 \$	New / D		211, D	ESIGN	SUPPORT	Design		12	NH	\$0	\$320	\$0	\$0	\$0	\$32
\$0 \$320 \$14,923 \$0 \$0 \$15,22 I 8 163 PN Tucson SANTA ROSA WASH BR, STR #1092 & 1093 1914 / H827001C 123, BRIDGE SCOUR PROTECTION Scour Retrofit BR \$800 \$0 \$0 \$0 \$0 \$0 \$0 \$0	New / C	111, PA	VEMENT F						NH	\$0	\$0	\$14,923	\$0	\$0	\$14,92
1914 / H827001C 123, BRIDGE SCOUR PROTECTION Scour Retrofit BR \$800 \$0 \$0 \$0 \$0 \$0 \$0				- 31	, , , L VVIDL					\$0	\$320	\$14,923	\$0	\$0	\$15,24
							BR, STR #1092	& 109	93						
\$800 (Estimate) \$800 \$0 \$0 \$0 \$0	11914 / H827001C	123, BRI	DGE SCO	UR PRO	OTECTION	Scour Retrofit			BR	\$800	\$0	\$0	\$0	* -	\$80
	\$800 (E	Estimate)								\$800	\$0	\$0	\$0	\$0	\$80

				District	Location								
ItemNo/TRACS	Route	ВМР	СО		Type of Work	Length	Funding	FY 2014	FY 2015	FY 2016	FY 2017	FY 2018	Summary
	I 8	170		Tucson	BIANCO RD - JCT I-10								
11913 / H817101C	111,	PAVEMENT	T PRES	SERVATION - STATEWIDE	RR (5" TL, 3" PL) & AR-ACFC	8	IM	\$11,900	\$0	\$0	\$0	\$0	\$11,900
\$12,838 (E	Estimate)							\$11,900	\$0	\$0	\$0	\$0	\$11,900
	I 8				THORNTON ROAD TI UP, STR#1							•	•
New / H863101C	1:	25, BRIDGE		ACEMENT & ABILITATION	Bridge Deck Rehabilitation	0	BR	\$250	\$0	\$0	\$0	\$0	\$250
								\$250	\$0	\$0	\$0	\$0	\$250
45740 / 110404040	I 10		LA	Yuma	EHRENBERG PORT OF ENTRY		NII I	Φ0	# 0	#00.000	# 0	ФО.	#00.00
15710 / H616101C		162	2, POR	I OF ENTRY	Reconstruct EB POE		NH	\$0	\$0	\$20,000	\$0	\$0	\$20,000
\$20,000 (E								\$0	\$0	\$20,000	\$0	\$0	\$20,000
11615 / H851701C	I 10		LA	Yuma	WEST QUARTZSITE TI Intersection Improvements at the Crossroad,		IM	\$0	\$2,000	\$0	\$0	\$0	\$2,000
		DISTRICT	WIIIVOI	(TROJECTO	Ramps & Frontage Roads		IIVI	• •	. ,	, ,	* -		
\$4,617 (E								\$0	\$2,000	\$0	\$0	\$0	\$2,000
No / 11054404D	I 10		LA	Yuma	MP 42 TO HOVATTER RD	40	NII I	Φ0	# 000	Φ0	# 0	ФО.	# 000
New / H851101D	111,	PAVEMEN		SERVATION - STATEWIDE	· ·	10	NH	\$0	\$320	\$0	\$0	\$0	\$320
11715 / H851101C					RR(4" TL, 3" PL) + AR ACFC	12	NH	\$0	\$0	\$11,250	\$0	\$0	\$11,250
\$11,250 (E	Estimate)							\$0	\$320	\$11,250	\$0	\$0	\$11,570
	I 10	105	MA	Phoenix (Const)	SR 85 TO DYSART (VERRADO WA	AY TO 85)						
12214 / H775001C		164, SIGI	N REH	ABILITATION	Sign Rehabilitation		IM	\$400	\$0	\$0	\$0	\$0	\$400
\$400 (E	Estimate)							\$400	\$0	\$0	\$0	\$0	\$400
	I 10	112	MA	Phoenix (Const)	SR 85 - VERRADO (EB)								
12113 / H832701C	111,	PAVEMENT	T PRES	SERVATION - STATEWIDE	RR (4"TL, 3" PL) & AR-ACFC	8	IM	\$5,251	\$0	\$0	\$0	\$0	\$5,25°
\$5,251 (E	Estimate)			STATEWIDE				\$5,251	\$0	\$0	\$0	\$0	\$5,25
	I 10	144	MA		3RD AVE - 3RD ST, DECK PARK	TUNNEL							
12314 / H834401C	311,	DISTRICT	MINOF	(Maint) R PROJECTS	Drainage Improvements	1	IM	\$1,052	\$0	\$0	\$0	\$0	\$1,052
\$1,052 (E	Estimate)							\$1,052	\$0	\$0	\$0	\$0	\$1,052
	I 10	145	MA		3RD AVE TO 3RD ST								
12014 / C	311,	DISTRICT	MINOF	(Const) R PROJECTS	Pump Station Improvements		IM	\$368	\$0	\$0	\$0	\$0	\$368
\$368 (E	Estimate)							\$368	\$0	\$0	\$0	\$0	\$368
+330 (-	I 10	164	MA	Phoenix	WILD HORSE PASS - RIGGS			7230	+0	+-	70		+30.
12514 / C	111,	PAVEMENT			RR(5" TL - 3" PL) + AR ACFC	4	IM	\$3,750	\$0	\$0	\$0	\$0	\$3,750
Φ0.7E0./F	Totion ct = \			STATEWIDE				#0.750	<u>фо</u>	ф <u>о</u>	ф <u>о</u>	Φ.	0.75
\$3,750 (E	estimate)							\$3,750	\$0	\$0	\$0	\$0	\$3,75

							•						
ItemNo/TRACS	Route	BMP	CO	District Resource	Location Type of Work	l enath	Funding	FY 2014	FY 2015	FY 2016	FY 2017	FY 2018	Summary
	I 10				WILD HORSE PASS TO SR 34				20.0	20.0		20.0	- Cummany
	1 10	104	IVIA	(Const)	WILD HORSE PASS TO SK 34	/ (QUEEN C	KEEK KUA	(U)					
12414 / H819201C	311,	DISTRICT	MINO	R PROJECTS	Roadway Widening		IM	\$2,629	\$0	\$0	\$0	\$0	\$2,62
\$2,629	(Estimate)							\$2,629	\$0	\$0	\$0	\$0	\$2,62
	I 10				JCT SR-83 TO MP 288								
New / D	112, MINOR	PAVEMEN [*]	T PRES	SERVATION - STATEWIDE	Design	7	NH	\$320	\$0	\$0	\$0	\$0	\$32
New / C	111,	PAVEMEN [*]			RR (5"TL; 3" PL + FR		NH	\$0	\$8,084	\$0	\$0	\$0	\$8,08
\$8,404 ((Estimate)							\$320	\$8,084	\$0	\$0	\$0	\$8,40
	I 10	284	PM	Tucson	DAVIDSON CANYON WB BR,	STR#598							
New / H841101C	1:	25, BRIDGI		LACEMENT & ABILITATION	Bridge Deck Replacement		BR	\$4,000	\$0	\$0	\$0	\$0	\$4,00
								\$4,000	\$0	\$0	\$0	\$0	\$4,00
	I 10				MESCAL RD TO JCT SR 90	_		4000					
13014 / D				SN SUPPORT	•	5		\$320	\$0	\$0	\$0	* -	\$32
11915 / C	111,	PAVEMEN [*]		SERVATION - STATEWIDE	RR(5"TL,3"PL) + AR ACFC		IM	\$0	\$4,500	\$0	\$0	\$0	\$4,50
\$4,820 ((Estimate)							\$320	\$4,500	\$0	\$0	\$0	\$4,82
	I 10				SAN PEDRO RIVER BR, EB #1	530 & WB #	1531						
12015 / H844201C	1:	25, BRIDGE		LACEMENT & ABILITATION	Deck Replacement & Scour Retrofit		IM	\$4,000	\$0	\$0	\$0	\$0	\$4,00
\$3,000 ((Estimate)							\$4,000	\$0	\$0	\$0	\$0	\$4,00
	I 10				ADAMS PEAK WASH STR#160	04 &1605							
New / H854501C	123, E	BRIDGE SC	OUR F	PROTECTION	Scour Retrofit		BR	\$0	\$0	\$400	\$0	\$0	\$40
								\$0	\$0	\$400	\$0	\$0	\$40
	I 10			Safford	DRAGANO ROAD - JOHNSON	ROAD							
New / H823001D	132, HIGH	WAY SAFE	TY IMI	PROVEMENT PROGRAM	Rockfall Mitigation	6	HSIP	\$980	\$0	\$0	\$0	\$0	\$98
\$980 ((Estimate)							\$980	\$0	\$0	\$0	\$0	\$98
	I 10	321	СН	Safford	TEXAS CANYON REST AREA								
13114 / H821101D	153,	REST ARE	EA PRE	ESERVATION	Design Water/Wastewater System & Stru Mechanical, and Electrical Rehab	uctural,	IM	\$595	\$0	\$0	\$0	\$0	\$59
12115 / H821101C					Replace Water Pumps, Wastewater Pond Liners, Septic Tanks & Water Pipeline,	d	IM	\$0	\$4,200	\$0	\$0	\$0	\$4,20
£2.200	(Estimate)				Structural, Mechanical & Electrical Rehal	b		\$595	\$4.200	\$0	\$0	\$0	\$4,79
\$3,200 (,	004	011	0 - 11 1	110 101 70 5107 1111 1 007 71				\$4,200	Ф О	φ0	φ0	\$4,79
13214 / H839601C	I 10 111,		T PRES		US 191 TO EAST WILLCOX TI RR (5" TL/3" PL) & AR-ACFC	14	IM	\$11,160	\$0	\$0	\$0	\$0	\$11,16
\$16,286	(Estimate)			CIAILWIDE				\$11,160	\$0	\$0	\$0	\$0	\$11,16
	I 10	383	СН	Safford	SAN SIMON PORT OF ENTRY								
10716 / D					PE, PH 1 & 2		IM	\$0	\$0	\$3,600	\$0	\$0	\$3,60
A 0.000	(Estimate)							\$0	\$0	\$3.600	\$0	\$0	\$3.60

				District	Location								
ItemNo/TRACS	Route	ВМР	СО	Resource	Location Type of Work Lei	ngth	Funding	FY 2014	FY 2015	FY 2016	FY 2017	FY 2018	Summary
	I 10	388	СН	Safford	SAN SIMON REST AREA								
13314 / H821601D	15	3, REST AR	EA PRE	SERVATION	Design (Water/Wastewater System & Structural, Mechanical, & Electrical Rehab)		IM	\$495	\$0	\$0	\$0	\$0	\$495
12215 / H821601C					Drill New Well, Replace Water Pumps, Septic Tanks & Leach Field, Structural, Mechanical & Electrical Rehab		IM	\$0	\$2,900	\$0	\$0	\$0	\$2,900
\$1,825 (Estimate)							\$495	\$2,900	\$0	\$0	\$0	\$3,395
	l 15			Flagstaff	NEVADA STATE LINE - MP 13								
New / C		211	, DESIG	SN SUPPORT	Design	13	IM	\$320	\$0	\$0	\$0	\$0	\$320
12315 / C 		, PAVEMEN		SERVATION - STATEWIDE	RR(4" TL, 3" PL) + AR ACFC		IM	\$0	\$10,000	\$0	\$0	* -	\$10,000
\$10,000 (\$320	\$10,000	\$0	\$0	\$0	\$10,320
10117 / D	I 15				SCENIC TO STATE LINE Construction		IM	\$1,000	\$0	\$0	\$0	\$0	\$1,000
\$1,000 (Estimate)							\$1,000	\$0	\$0	\$0	\$0	\$1,000
,	l 17	196	MA	Phoenix (Const)	CENTRAL AVENUE OP#725								
New / H844801C		125, BRIDG			Bridge Deck Rehabilitation		BR	\$1,000	\$0	\$0	\$0	\$0	\$1,000
								\$1,000	\$0	\$0	\$0	\$0	\$1,000
	I 17	198	MA	Phoenix (Const)	BUCKEYE RD, GRANT, JEFFERSON, 8	& AD	AMS						
12515 / C	31	1, DISTRICT	MINOF		Electrical Rehabilitation		IM	\$0	\$1,052	\$0	\$0	\$0	\$1,052
\$1,052 (Estimate)							\$0	\$1,052	\$0	\$0	\$0	\$1,052
	l 17	198	MA	Phoenix (Const)	MP 198 TO MP 208.9								
New / C	111	, PAVEMEN		SERVATIÓN - STATEWIDE		11	NH	\$0	\$320	\$0	\$0	\$0	\$320
New / C				STATEWIDE	RR 1" FR		NH	\$0	\$0	\$2,246	\$0	\$0	\$2,246
\$320 (Estimate)							\$0	\$320	\$2,246	\$0	\$0	\$2,566
	l 17	202	MA	Phoenix (Const)	INDIAN SCHOOL RD TO PEORIA AVE								
12415 / H833301C		164, SIG	N REH		Sign Rehabilitation		IM	\$0	\$2,500	\$0	\$0	\$0	\$2,500
\$2,500 (Estimate)							\$0	\$2,500	\$0	\$0	\$0	\$2,500
	l 17	216	MA	Phoenix (Maint)	I-17 @ PEORIA AND UNION HILLS								
10816 / H725101C	31	1, DISTRICT	MINO		Drainage Grate Improvements	4	IM	\$0	\$0	\$158	\$0	\$0	\$158
\$158 (Estimate)							\$0	\$0	\$158	\$0	\$0	\$158
	I 17	231	MA	Phoenix (Const)	NEW RIVER BR, STR #1290 & 1291								
13514 / H826801C	123,	BRIDGE SC	COUR F		Scour Retrofit		BR	\$700	\$0	\$0	\$0	\$0	\$700
\$700 (Estimate)							\$700	\$0	\$0	\$0	\$0	\$700

				District	Location								
ItemNo/TRACS	Route	ВМР			Type of Work		Funding	FY 2014	FY 2015	FY 2016	FY 2017	FY 2018	Summary
11414 / D	I 17				ROCK SPRINGS TO CORDES PE, PH 2 (Widen Roadway)	JUNCTION 30	NH	\$0	\$0	\$3,000	\$0	\$0	\$3,000
				STRUCTION			INII	* -	* -		* -	, -	*-,
\$3,000 (\$0	\$0	\$3,000	\$0	\$0	\$3,000
13614 / H813501C	I 17				DUGAS TI - CHERRY RD RR (5" TL, 3" PL) & AR-ACFC	10	IM	\$9,750	\$0	\$0	\$0	\$0	\$9,750
_	,	FAVLIVILIN		STATEWIDE		10	IIVI	\$9,750	* -	\$0	• •	* -	\$9,750
\$9,750 (Estimate)							\$9,750	\$0	\$0	\$0	\$0	\$9,750
N / D	l 17				CHERRY RD TO GENERAL CI		.	4000	Φ.				4000
New / D				SN SUPPORT	· ·	3	NH	\$320	\$0	\$0	\$0	* -	\$320
New / C	111,	PAVEMEN'		SERVATION - STATEWIDE	RR (5"TL; 3" PL + FR		NH	\$0	\$1,692	\$0	\$0	\$0	\$1,692
\$2,012 (Estimate)			-				\$320	\$1,692	\$0	\$0	\$0	\$2,012
	l 17				Jct SR-169 TO MIDDLE VERD	DE ROAD							
New / D	111,	PAVEMEN		SERVATION - STATEWIDE		12	NH	\$0	\$320	\$0	\$0	\$0	\$320
New / C				STATEWIDE	Construction		NH	\$0	\$0	\$5,700	\$0	\$0	\$5,700
\$5,700 (Estimate)							\$0	\$320	\$5,700	\$0	\$0	\$6,020
	I 17	280	ΥV	Prescott	SR 169 TO MIDDLE VERDE T	I							
New / D				SN SUPPORT		12	IM	\$320	\$0	\$0	\$0	\$0	\$320
12615 / C	,	PAVEMEN [®]		SERVATION - STATEWIDE	RR(5"TL, 3"PL) + AR ACFC		IM	\$0	\$5,700	\$0	\$0	\$0	\$5,700
\$6,500 (Estimate)							\$320	\$5,700	\$0	\$0	\$0	\$6,020
	l 17				VERDE RIVER BRIDGE STR#	1731							
New / H854401C	1:	25, BRIDGI		LACEMENT & ABILITATION	Bridge Deck Rehabilitation		BR	\$1,000	\$0	\$0	\$0	\$0	\$1,000
								\$1,000	\$0	\$0	\$0	\$0	\$1,000
	I 17	287	YV	Prescott	VERDE RIVER BRIDGE STR#	1731 & 505							
New / H854401C	123, E	RIDGE SC	OUR F	PROTECTION	Scour Retrofit		BR	\$0	\$0	\$550	\$0	\$0	\$550
								\$0	\$0	\$550	\$0	\$0	\$550
	l 17	292	YV	Prescott	SOUTH OF MCGUIREVILLE								
10916 / C	133, SLO	PE MANAG	SEMEN	IT PROGRAM	Rockfall Mitigation		IM	\$0	\$0	\$2,035	\$0	\$0	\$2,035
\$2,035 (Estimate)							\$0	\$0	\$2,035	\$0	\$0	\$2,035
	l 17				McGUIREVILLE TI UP, STR #	652							
New / H863201C	1:	25, BRIDGI		LACEMENT & ABILITATION	Bridge Deck Rehabilitation		BR	\$250	\$0	\$0	\$0	\$0	\$250
			IXEII	, LILITATION				\$250	\$0	\$0	\$0	\$0	\$250
	SR 19B	0	SC	Tucson	INTERNATIONAL BORDER - I	MARIPOSA/SI	R 189						
13714 / H839401C	111,		T PRES		Mill & Replace		STP	\$1,100	\$0	\$0	\$0	\$0	\$1,100
\$2,462 (Estimate)							\$1,100	\$0	\$0	\$0	\$0	\$1,100

				District	Location									
ItemNo/TRACS	Route	BMP	CO	Resource	Type of Work	Length	h	Funding	FY 2014	FY 2015	FY 2016	FY 2017	FY 2018	Summary
	l 19				INTERNATIONAL BORDER									
13814 / H839501C	111,	PAVEMEN ⁻		ERVATION - STATEWIDE	RR AR-ACFC	6	6	IM	\$1,800	\$0	\$0	\$0	\$0	\$1,800
\$3,348 (Estimate)								\$1,800	\$0	\$0	\$0	\$0	\$1,800
	l 19				I-19 FRONTAGE RD, NB									
13914 / C		DISTRICT	MINOR	PROJECTS	Drainage Repair	•	1	STP	\$600	\$0	\$0	\$0	\$0	\$600
\$600 (Estimate)								\$600	\$0	\$0	\$0	\$0	\$600
	I 19				PALO PARADO - CHAVEZ S									ļ.
12715 / C	111,	PAVEMEN ⁻		ERVATION - STATEWIDE	RR (4" TL, 3" PL) + FR	ţ	5	IM	\$0	\$4,800	\$0	\$0	\$0	\$4,800
\$4,800 (Estimate)								\$0	\$4,800	\$0	\$0	\$0	\$4,800
	l 19				PIMA MINE TI OP BR SB#	1304/NB#1303	3							
New / H817801C	1:	25, BRIDGE		ACEMENT & BILITATION	Bridge Deck Rehabilitation			BR	\$0	\$0	\$5,000	\$0	\$0	\$5,000
			IXEIU	DILITATION					\$0	\$0	\$5,000	\$0	\$0	\$5,000
	I 19	56	PM	Tucson	SANTA CRUZ RIVER BR SI	3# 1244 / NB #	#12	243						
New / H858201C	1:	25, BRIDGE		ACEMENT & BILITATION	Bridge Deck Rehabilitation			BR	\$0	\$0	\$4,500	\$0	\$0	\$4,500
									\$0	\$0	\$4,500	\$0	\$0	\$4,500
	I 40				BOULDER / FRANCONIA/IL	LAVAR WASH	I BI							
New / H863401D	1:	25, BRIDGE		ACEMENT & BILITATION				BR	\$800	\$0	\$0	\$0	\$0	\$800
New / H863401C					Bridge Deck Rehabilitation			BR	\$0	\$0	\$5,800	\$0	\$0	\$5,800
									\$800	\$0	\$5,800	\$0	\$0	\$6,600
	I 40				CROOKTON TO TRANSWE	STERN								
14014 / D		164, SIG	N REHA	BILITATION	PE, PH 1 & 2			IM	\$300	\$0	\$0	\$0	\$0	\$300
10217 / C					Sign Rehabilitation			IM	\$0	\$0	\$0	\$2,250	\$0	\$2,250
\$2,550 (Estimate)								\$300	\$0	\$0	\$2,250	\$0	\$2,550
	I 40				SOUTH OF KINGMAN									
12815 / C	133, SLO	PE MANAG	SEMENT	PROGRAM	Rockfall Mitigation			IM	\$0	\$1,210	\$0	\$0	\$0	\$1,210
\$1,210 (Estimate)								\$0	\$1,210	\$0	\$0	\$0	\$1,210
	I 40				RATTLESNAKE WASH - JC									
14114 / H813401C	111,	PAVEMEN ⁻		ERVATION - STATEWIDE	RR (5" TL, 3" PL) & AR-ACFC	15	5	IM	\$13,590	\$0	\$0	\$0	\$0	\$13,590
\$20,089 (Estimate)								\$13,590	\$0	\$0	\$0	\$0	\$13,590
	I 40				JCT US-93 TO MP 74									
New / D		211,	DESIG	N SUPPORT	Design		3	NH	\$320	\$0	\$0	\$0	\$0	\$320
New / C	111,	PAVEMEN ⁻		ERVATION - STATEWIDE	RR(5"TL,3"PL) + FR			NH	\$0	\$2,726	\$0	\$0	* -	\$2,726
\$3,046 (Estimate)								\$320	\$2,726	\$0	\$0	\$0	\$3,046

				Diatri -t	Location								
ItemNo/TRACS	Route	ВМР	СО	District Resource	Location Type of Work	Length	Funding	FY 2014	FY 2015	FY 2016	FY 2017	FY 2018	Summary
	I 40	73	МО	Kingman	PEACOCK WASH WB#1251 & BI	G SANDY	WB #1253						
New / H842301C	1:		REPL		Bridge Deck Rehabilitation & Scour Retrofit		BR	\$5,000	\$0	\$0	\$0	\$0	\$5,000
								\$5,000	\$0	\$0	\$0	\$0	\$5,000
	I 40				HWY 141 JCT TO SILVER SPRIN								
New / D				SN SUPPORT	· ·	6	IM	\$320	\$0	\$0	\$0	\$0	\$320
12915 / C		PAVEMEN ⁻		SERVATION - STATEWIDE	RR(5" TL, 3" PL)+ AR ACFC + Shoulders		IM	\$0	\$3,000	\$0	\$0	\$0	\$3,000
\$3,000 (E	stimate)							\$320	\$3,000	\$0	\$0	\$0	\$3,320
	I 40				EAST OF US 93 TI								
10317 / C	133, SLO	PE MANAG	EMEN	T PROGRAM	Rockfall Mitigation		IM	\$0	\$0	\$0	\$2,673	\$0	\$2,673
\$2,673 (E	stimate)							\$0	\$0	\$0	\$2,673	\$0	\$2,673
	I 40				WILLOW CREEK BRIDGE EB, ST	R #1592,	1594,1595	& 1768					
New / H861301C	1:	25, BRIDGE		ACEMENT & ABILITATION	Bridge Deck Rehabilitation		BR	\$0	\$6,500	\$0	\$0	\$0	\$6,500
								\$0	\$6,500	\$0	\$0	\$0	\$6,500
	I 40				WILLOW CREEK BRIDGE EB, ST	R #1593							
New / H861801C	1:	25, BRIDGE		ACEMENT & ABILITATION	Bridge Deck Rehabilitation		BR	\$250	\$0	\$0	\$0	\$0	\$250
								\$250	\$0	\$0	\$0	\$0	\$250
	I 40			Kingman									
10417 / C	133, SLO	PE MANAG	EMEN	T PROGRAM	Rockfall Mitigation		IM	\$0	\$0	\$0	\$867	\$0	\$867
\$867 (E	stimate)							\$0	\$0	\$0	\$867	\$0	\$867
	I 40				WILLOW TI - MARKHAM WASH								
New / D		211,	DESIG	IN SUPPORT	Design	22	NH	\$320	\$0	\$0	\$0	\$0	\$320
New / C	111,	PAVEMEN ⁻		SERVATION - STATEWIDE	RR(5" TL - 3" PL) + AR ACFC		NH	\$0	\$14,155	\$0	\$0	\$0	\$14,155
\$14,475 (E	stimate)							\$320	\$14,155	\$0	\$0	\$0	\$14,475
	I 40	87	МО	Kingman	WILLOW RANCH RD TO MP 92, I	В							
New / H860701D		211,	DESIG	N SUPPORT	Design	5	IM	\$320	\$0	\$0	\$0	\$0	\$320
13015 / H860701C	111,	PAVEMEN ⁻		SERVATION - STATEWIDE	RR(5"TL, 3"PL) + AR ACFC With Shoulders		IM	\$0	\$3,000	\$0	\$0	\$0	\$3,000
\$3,320 (E	stimate)							\$320	\$3,000	\$0	\$0	\$0	\$3,320
	I 40	144	ΥV	Kingman	ASHFORK RR BR - JCT SR 89, #	807,#440	, #1760/#17	/61, #1764/ /	‡1767				
13115 / H851501C		12	2, BRII	DGE REPAIR	Bridge Deck Rehabilitation	2	IM	\$7,500	\$0	\$0	\$0	\$0	\$7,500
\$7,500 (E	stimate)							\$7,500	\$0	\$0	\$0	\$0	\$7,500
	I 40				GARLAND PRAIRE - PARKS TI								
New / D		211,	DESIG	N SUPPORT	Design	13	NH	\$320	\$0	\$0	\$0	\$0	\$320
New / C	111,	PAVEMEN ⁻		SERVATION - STATEWIDE	RR(5"TL,3"PL) + FR		NH	\$0	\$0	\$17,019	\$0	\$0	\$17,019
\$17,339 (E	stimate)							\$320	\$0	\$17,019	\$0	\$0	\$17,339

						<u> </u>							
ItemNo/TRACS	Route	ВМР	СО	District Resource	Location Type of Work	Length	Funding	FY 2014	FY 2015	FY 2016	FY 2017	FY 2018	Summary
	I 40	179	CN	Flagstaff	PARKS TI - RIORDAN BRIDGE								
New / D		211,	DESIG	SN SUPPORT	Design	12	NH	\$0	\$320	\$0	\$0	\$0	\$320
New / C	111,	PAVEMEN	T PRES	SERVATION - STATEWIDE	RR (5"TL; 3"PL)+FR		NH	\$0	\$0	\$15,710	\$0	\$0	\$15,710
								\$0	\$320	\$15,710	\$0	\$0	\$16,030
	I 40				TRANSWESTERN - LEUPP JCT								
14214 / D		164, SIG	N REH	ABILITATION	PE, PH 1 & 2		IM	\$400	\$0	\$0	\$0	\$0	\$400
14214 / D					Construction		IM	\$0	\$0	\$2,000	\$0	\$0	\$2,000
\$2,400 (Estimate)							\$400	\$0	\$2,000	\$0	\$0	\$2,400
	I 40			Flagstaff		ows							
14314 / H812501C		PAVEMEN	T PRES	SERVATION - STATEWIDE	RR 3" & 2" AC & AR-ACFC	13	IM	\$13,125	\$0	\$0	\$0	\$0	\$13,125
\$17,927 (Estimate)							\$13,125	\$0	\$0	\$0	\$0	\$13,125
	I 40			Flagstaff	TWIN ARROWS TI, EB OFF-RAM								
11016 / H829101C	311	, DISTRICT	MINO	R PROJECTS	Ramp removal and reconstruction and acce control modification	ss 1	IM	\$0	\$0	\$1,000	\$0	\$0	\$1,000
\$1,000 (Estimate)							\$0	\$0	\$1,000	\$0	\$0	\$1,000
	I 40				EAST WINSLOW TI								
16613 / D	311	, DISTRICT	MINO	R PROJECTS	Construction	0	IM	\$0	\$1,000	\$0	\$0	\$0	\$1,000
\$1,000 (Estimate)							\$0	\$1,000	\$0	\$0	\$0	\$1,000
	I 40			Flagstaff		671							
New / H863301D	1	25, BRIDG		LACEMENT & ABILITATION	3		BR	\$500	\$0	\$0	\$0	\$0	\$500
New / H863301C					Bridge Deck Rehabilitation		BR	\$0	\$0	\$2,500	\$0	\$0	\$2,500
								\$500	\$0	\$2,500	\$0	\$0	\$3,000
	I 40			Holbrook	PAINTED CLIFFS & METEOR CR	ATER RE							
13215 / H821401D	153	, REST ARI	EA PRE	ESERVATION	PE, PH 1 & 2		STP	\$0	\$0	\$495	\$0	\$0	\$495
11116 / H821401C					PAINTED CLIFFS: Replace Water Pumps, Septic Tanks & Leach Fields, Structural, Mechanical & Electrical Rehab - METEOR CRATER: Replace WaterPumps & Evapora Pond Line	ation	STP	\$0	\$0	\$3,225	\$0	\$0	\$3,225
\$2,100 (Estimate)							\$0	\$0	\$3,720	\$0	\$0	\$3,720
	I 40			Holbrook									
New / H849101C	1	25, BRIDG		LACEMENT & ABILITATION	Bridge Deck Replacement & Widening		BR	\$0	\$0	\$3,500	\$0	\$0	\$3,500
								\$0	\$0	\$3,500	\$0	\$0	\$3,500
	I 40				TANNER WASH BRIDGE EB, STI	R #902							
New / H863501D	1	25, BRIDG		LACEMENT & ABILITATION			BR	\$500	\$0	\$0	\$0	\$0	\$500
New / H863501C					Bridge Deck Rehabilitation		BR	\$0	\$0	\$2,000	\$0	\$0	\$2,000
								\$500	\$0	\$2,000	\$0	\$0	\$2,500

			Distric	t Location									
ItemNo/TRACS	Route	ВМР				Length	Funding	FY 2014	FY 2015	FY 2016	FY 2017	FY 2018	Summary
	I 40	284	NA Holbro	ok LEROUX WASH BR,	EB & WB (STR # 1772	2 & 1773)						
13315 / H791801C		12	22, BRIDGE REP	AIR Bridge Repair			BR	\$0	\$2,500	\$0	\$0	\$0	\$2,500
\$1,600	(Estimate)							\$0	\$2,500	\$0	\$0	\$0	\$2,500
	I 40	289	NA Holbro	E. HOLBROOK TI OF	P, EB #1369	& WB #137						•	
New / H858601C	1	25, BRIDGI	REPLACEMEN REHABILITAT	T & Bridge Deck Rehabilitation ON			BR	\$500	\$0	\$0	\$0	\$0	\$500
, -								\$500	\$0	\$0	\$0	\$0	\$500
	I 40			ok HOLBROOK - SUN V									
14614 / H813101C	111,	PAVEMEN ⁻	T PRESERVATIO STATEW	DN - RR (5" TL, 3" PL) & AR-ACI IDE	FC	7	IM	\$6,400	\$0	\$0	\$0	\$0	\$6,400
\$6,400	(Estimate)							\$6,400	\$0	\$0	\$0	\$0	\$6,400
	I 40			k HOLBROOK- SUN V	ALLEY								
		DISTRICT	MINOR PROJE	CTS Fencing & Cattle Guards		7	IM	\$245	\$0	\$0	\$0	\$0	\$245
\$160	(Estimate)							\$245	\$0	\$0	\$0	\$0	\$245
	I 40			ok GOODWATER - YELL	OWHORSE					A.	•		
12816 / D		164, SIG	N REHABILITAT	ON PE, PH 1 & 2			IM	\$0	\$0	\$400	\$0	* -	·
12816 / D				Construction			IM	\$0	\$0	\$0	\$0	+ =,	
\$2,400	(Estimate)							\$0	\$0	\$400	\$0	\$2,000	\$2,400
New / H860801D	I 40		NA Holbro	OK SUN VALLEY RD - W	ASHBOARD	RD 6	IM	_Ф 220	* 0	C O	\$0	\$0	#220
	111			DN - RR(5"TL,3"PL) + 2"AC + F0		Ö		\$320	\$0 \$5,700	\$0 \$0	\$0 \$0	* -	*
13415 / H860801C	111,	PAVEIVIEIN	STATEW		,		IM	\$0	\$5,700	\$0	\$0	\$0	\$5,700
\$6,020	(Estimate)							\$320	\$5,700	\$0	\$0	\$0	\$6,020
17040 / 110504040	I 40			ok MP 298 UTILITY OV	ERPASS		15.4	A 0	#4.500	40	Φ.	Φ.	04.500
17013 / H859101C		DISTRICT	MINOR PROJE	CTS Construction		0	IM	\$0	\$1,500	\$0	\$0	* -	* /
	(Estimate)							\$0	\$1,500	\$0	\$0	\$0	\$1,500
11514 / L	I 40		AP Holbro	ok WINDOW ROCK TI		1	NH	\$600	\$0	\$0	\$0	\$0	\$600
11514 / L	332 TDAFE			AM Construction		'	NH	\$000	\$0 \$0	\$3,000	\$0 \$0	* -	·
	<u> </u>	10 IIVILIKO	TIANGET ROOF	ANI CONSTRUCTION			INII	* -	\$0		\$0	* -	* - 7
\$3,600 ((Estimate)	445	MA Dans	"	OTD #00.0			\$600	\$0	\$3,000	\$0	\$0	\$3,600
14814 / H841801C	US 60 123, E			tt MONARCH WASH BI	K, STR #204	& /59	BR	\$370	\$0	\$0	\$0	\$0	\$370
	(Estimate)							\$370	\$0	* -	\$0	* -	
ψ370 (US 60	180	MΔ Phoon	× SOSSAMAN - MERID	IΛN			Ψ370	φυ	φ0	φυ	φυ	Ψ370
			(Cons	·)	VIAIV								
13515 / C	311,	DISTRICT	MINOR PROJE	CTS Drainage Improvements			STP	\$0	\$948	\$0	\$0	\$0	\$948
\$948	(Estimate)							\$0	\$948	\$0	\$0	\$0	\$948

				District	Location								
ItemNo/TRACS	Route	BMP		Resource	Type of Work		Funding	FY 2014	FY 2015	FY 2016	FY 2017	FY 2018	Summary
16515 / C	US 60	229		Globe	EAST OF QUEEN CREEK TUNNEL Rockfall Mitigation	1	STP	C O	\$4,207	C O	\$0	\$0	¢4.207
	<u> </u>	PE IVIANAG	PEIVIEIN	I FROGRAM	Rockiali ivilligation	'	317	\$0		\$0	**	**	\$4,207
\$3,720	(Estimate)			-				\$0	\$4,207	\$0	\$0	\$0	\$4,207
14914 / H581801C	US 60 132, HIGH			Globe PROVEMENT PROGRAM	MP 229.4 - MP 232.91 Shoulder Widening	13	HSIP	\$2,006	\$0	\$0	\$0	\$0	\$2,006
\$1,900	(Estimate)			FROGRAM				\$2,006	\$0	\$0	\$0	\$0	\$2,006
	US 60	229	PN	Globe	OAK FLAT - MIAMI								
11008 / H581801C	333, CLIMBIN	G/PASSIN	G LAN	E PROGRAM	Construct passing/climbing lane	13	STP	\$10,000	\$0	\$0	\$0	\$0	\$10,000
\$10,000	(Estimate)							\$10,000	\$0	\$0	\$0	\$0	\$10,000
	US 60			Globe	WEST OF PINTO CREEK BRIDGE								
11216 / C	133, SLO	PE MANAG	EMEN ⁻	T PROGRAM	Rockfall Mitigation		STP	\$0	\$0	\$828	\$0	\$0	\$828
\$828	(Estimate)							\$0	\$0	\$828	\$0	\$0	\$828
	US 60	292	GI	Globe	SALT RIVER CANYON REST AREA	1							
15014 / H826201C	153,	REST ARE	A PRE	SERVATION	Replace Composting Toilets & Structural Reha	ıb	STP	\$1,290	\$0	\$0	\$0	\$0	\$1,290
\$415	(Estimate)							\$1,290	\$0	\$0	\$0	\$0	\$1,290
	US 60		GI	Globe	MP 302 - 311								
New / C		211,	DESIG	N SUPPORT	RR 3" AC + AR ACFC	9	STP	\$320	\$0	\$0	\$0	\$0	\$320
13615 / C	111, F	PAVEMENT		SERVATION - STATEWIDE			STP	\$0	\$4,500	\$0	\$0	\$0	\$4,500
\$4,500	(Estimate)							\$320	\$4,500	\$0	\$0	\$0	\$4,820
	US 60		NA		SHOW LOW TO LITTLE MORMON								
10612 / H510701C				CORRIDOR STRUCTION	Widen Roadway	2	NH	\$0	\$6,000	\$0	\$0	\$0	\$6,000
\$6,000	(Estimate)							\$0	\$6,000	\$0	\$0	\$0	\$6,000
	SR 61			Globe	EAST TO CONCHO								
New / D		211,	DESIG	N SUPPORT	Design	5	STP	\$320	\$0	\$0	\$0	\$0	\$320
New / C	111, F	PAVEMENT		SERVATION - STATEWIDE	RR 3" AC + FR		STP	\$0	\$2,570	\$0	\$0	\$0	\$2,570
\$2,890	(Estimate)							\$320	\$2,570	\$0	\$0	\$0	\$2,890
	SR 64				GRAND CANYON AIRPORT - FS R	D 328							
23213 / H825801C	132, HIGH\	VAY SAFE	TY IMP	PROVEMENT PROGRAM	Shoulder Widening		HSIP	\$0	\$325	\$0	\$0	\$0	\$325
\$1,000	(Estimate)							\$0	\$325	\$0	\$0	\$0	\$325
	US 66				WASH BR, STR #141 & TRUXTON	WASH I							
New / H862201C	12	25, BRIDGE		ACEMENT & ABILITATION	Bridge Deck Rehabilitation		BR	\$500	\$0	\$0	\$0	\$0	\$500
								\$500	\$0	\$0	\$0	\$0	\$500

						,		•						
ItemNo/TRACS		Route	BMP	CO	District Resource	Location Type of Work	l enath	Funding	FY 2014	FY 2015	FY 2016	FY 2017	FY 2018	Summary
		68				MP 19.8, TURN LANES				20.0			20.0	- Cummany
17713 / H860501D	OIX		DISTRICT	MINO	R PROJECTS	PE, PH 1 & 2		STP	\$300	\$0	\$0	\$0	\$0	\$300
17713 / H860501C						Construction		STP	\$0	\$0	\$1,500	\$0	\$0	\$1,500
\$1,800	(Estin	nate)							\$300	\$0	\$1,500	\$0	\$0	\$1,800
	SR	69				JCT SR-169 TO MENDECINO DRIV	VE							
New / D			211,	DESIG	SN SUPPORT	Design	5	STP	\$320	\$0	\$0	\$0	\$0	\$320
New / C		111, 1	PAVEMEN		SERVATION - STATEWIDE	RR 3" AC + FR		STP	\$0	\$7,034	\$0	\$0	\$0	\$7,034
\$7,354	(Estin	nate)							\$320	\$7,034	\$0	\$0	\$0	\$7,354
		69				MP 293 TO MP 296								
New / C			WAY SAFE	TY IMI	PROVEMENT PROGRAM	INSTALL LEFT TURN SIGNAL ARROW	3	HSIP	\$0	\$127	\$0	\$0	\$0	\$127
\$127									\$0	\$127	\$0	\$0	\$0	\$127
40745 / 110050040		70		GI		GILSON WASH BRIDGE, STR #46 Scour Retrofit	4	DD	Φ0	# 000	# 0	# 0	Φ0	# 00/
13715 / H835901C			SKIDGE SC	JOUR F	ROTECTION	Scour Retroit	0	BR	\$0	\$200	\$0	\$0	* -	\$200
\$200	`				- " .				\$0	\$200	\$0	\$0	\$0	\$200
New / H854701C	US	70 12		E REPL	ACEMENT &	VARIOUS BRIDGES (STR #394,51 Bridge Deck Rehabilitation	3,514, &	515) BR	\$0	\$0	\$650	\$0	\$0	\$650
				KEN	ABILITATION				\$0	\$0	\$650	\$0	\$0	\$650
	US	70	295	GH	Safford	BYLAS-TWLTL & Widening								
15114 / H763701C		311,				Intersection Improvements	2	STP	\$1,300	\$0	\$0	\$0	\$0	\$1,300
\$1,300	(Estin	nate)							\$1,300	\$0	\$0	\$0	\$0	\$1,300
	SR	73				FORT APACHE TO CANYON DAY								
New / D					SN SUPPORT	· ·	5	STP	\$320	\$0	\$0	\$0	\$0	\$320
New / C		111, 1	PAVEMEN		SERVATION - STATEWIDE			STP	\$0	\$2,425	\$0	\$0	\$0	\$2,425
\$2,745	(Estin	nate)							\$320	\$2,425	\$0	\$0	\$0	\$2,745
		73				WHITERIVER - COAL MINE CANY				•				
13113 / H657801C		111, 1	PAVEMEN		SERVATION - STATEWIDE	2" AC + FR	8	STP	\$4,239	\$0	\$0	\$0	\$0	\$4,239
\$4,239	(Estin	nate)							\$4,239	\$0	\$0	\$0	\$0	\$4,239
		74				I-17 & LAKE PLEASANT PARKWA	·Υ							
15314 / D		311,	DISTRICT	MINOI	R PROJECTS	PE, PH 1 & 2		STP	\$180	\$0	\$0	\$0	\$0	\$180
11416 / C						Construct Drainage Improvements		STP	\$0	\$0	\$1,052	\$0	\$0	\$1,052
\$1,232									\$180	\$0	\$1,052	\$0	\$0	\$1,232
New / H815201C	SR	75			Safford SERVATION -	DUNCAN BRIDGE - LITTLE SAND	S WASH	STP	\$320	\$0	\$0	\$0	\$0	\$320
		111,1	AVLIVIEN		STATEWIDE	3	Э		·	* -	* -	, -	* -	
13815 / H815201C						3" AC & AR-ACFC		STP	\$0	\$3,500	\$0	\$0	\$0	\$3,500
\$3,820	(Estin	nate)							\$320	\$3,500	\$0	\$0	\$0	\$3,820

				District	Location								
ItemNo/TRACS	Route	ВМР			Type of Work	Length	Funding	FY 2014	FY 2015	FY 2016	FY 2017	FY 2018	Summary
17913 / C	SR 75		GE		LITTLE SANDS WASH Bank protection		STP	\$475	\$0	\$0	\$0	\$0	\$475
		DISTRICT	WIIIVOI	(TROJECTO	Dank protection		SIF	\$475	\$0	\$0	\$0	* -	\$475
\$475	(Estimate) SR 75	207	CF	Safford	VARIOUS PRIROSS (STR #15.4	2/4 202 242	000 040 4	* -	\$0	\$0	\$0	\$0	\$475
13915 / H846401C					VARIOUS BRIDGES (STR #'S 8 Scour Retrofit	861,202,242	, 983,243 ,2 BR	251) \$0	\$1,040	\$0	\$0	\$0	\$1,040
\$1.040	(Estimate)							\$0	\$1,040	\$0	\$0	\$0	\$1,040
41,010	SR 77	105	PN	Tucson	POWER LINE - SAN MANUEL	ROAD		Ψ.	ψ.,σ.σ	4.0	+-	4 5	Ψ.,σ.σ
19214 / H826701D				PROVEMENT	Design Shoulder Widening	KOAD	HSIP	\$600	\$0	\$0	\$0	\$0	\$600
19214 / H826701D				PROGRAM	Construct Shoulder Widening		HSIP	\$0	\$0	\$3,000	\$0	\$0	\$3,000
\$3.600	(Estimate)							\$600	\$0	\$3,000	\$0	\$0	\$3,600
45,555	SR 77	124	PN	Tucson	ARAVAIPA CREEK BRIDGE, S	TR #399		+	**	4 5,555	**	**	***
15414 / H796901C			REPL		Bridge Replacement		BR	\$4,500	\$0	\$0	\$0	\$0	\$4,500
\$4,200	(Estimate)		IXLIII	ADILITATION				\$4,500	\$0	\$0	\$0	\$0	\$4,500
	SR 77	134	PN	Globe	GILA RIVER BRIDGE, STR #88	35							
New / H841601C	1	25, BRIDGE		ACEMENT & ABILITATION	Bridge Deck Replacement		BR	\$0	\$0	\$8,500	\$0	\$0	\$8,500
								\$0	\$0	\$8,500	\$0	\$0	\$8,500
	SR 77			Globe	HARTFORD ROAD TO MP 145								
New / D		,		N SUPPORT	ŭ	10	STP	\$320	\$0	\$0	\$0	\$0	\$320
New / C	111,	PAVEMEN		SERVATION - STATEWIDE			STP	\$0	\$3,856	\$0	\$0	\$0	\$3,856
\$4,176	(Estimate)							\$320	\$3,856	\$0	\$0	\$0	\$4,176
	SR 77				DRIPPING SPRINGS BR, STR	#398							
15514 / H832201C	1	25, BRIDGE		ACEMENT & ABILITATION	Bridge Replacement		BR	\$3,000	\$0	\$0	\$0	\$0	\$3,000
\$3,000	(Estimate)			-				\$3,000	\$0	\$0	\$0	\$0	\$3,000
	SR 77			Globe	NEAR SUMMIT								
14015 / C	133, SLO	PE MANAG	SEMEN	T PROGRAM	Rockfall Mitigation		STP	\$0	\$1,920	\$0	\$0	\$0	\$1,920
\$1,920	(Estimate)							\$0	\$1,920	\$0	\$0	\$0	\$1,920
	SR 77				THORTON ROAD TO MP 352								
New / D				IN SUPPORT	· ·	9	STP	\$320	\$0	\$0	\$0	* -	\$320
New / C	111,	PAVEMEN ⁻		SERVATION - STATEWIDE			STP	\$0	\$4,820	\$0	\$0	\$0	\$4,820
\$5,140	(Estimate)							\$320	\$4,820	\$0	\$0	\$0	\$5,140
	SR 77				NORTH SNOWFLAKE								
15614 / H771201C		DISTRICT	MINOF	R PROJECTS	Box Culvert Extension	0	STP	\$480	\$0	\$0	\$0	* -	\$480
\$549	(Estimate)							\$480	\$0	\$0	\$0	\$0	\$480

				District	Location								
ItemNo/TRACS	Route		СО	Resource	Type of Work	Length	Funding	FY 2014	FY 2015	FY 2016	FY 2017	FY 2018	Summary
N / 1 7000010	SR 77			Holbrook		#278		40.700	A 0	40		A 0	40.700
New / H728601C		125, BRIDG		ACEMENT & ABILITATION	Bridge Deck Replacement+097		BR	\$3,700	\$0	\$0	\$0	\$0	\$3,700
								\$3,700	\$0	\$0	\$0	\$0	\$3,700
10010/0	SR 77				5 MILE WASH - JCT 377		0.770	40	A 0	#		A 0	
12916 / C		<i></i>	MINOF	R PROJECTS	CBC Extension		STP	\$0	\$0	\$620	\$0	\$0	\$620
\$700	(Estimate)			_				\$0	\$0	\$620	\$0	\$0	\$620
11516 / C	SR 79			Tucson	MP 122.5 Extend Pipes and Culverts		STP	\$0	\$0	\$1,500	\$0	\$0	\$1,500
10517 / C	01	1, 510111101	WIIIVOI	(TROOLOTO	Extend ripes and daiverts		STP	\$0 \$0	\$0	\$0	\$2,000	\$0	\$2,000
	/ Cation at a						SIF	\$0	\$0	* -		\$0	
\$2,000	(Estimate)	400	DNI	Т	CD 70 47 CD 70D			\$0	\$0	\$1,500	\$2,000	\$0	\$3,500
New / H790401D	SR 79 132, HIG			Tucson PROVEMENT	SR-79 AT SR-79B DESIGN ROUNDABOUT	0	HSIP	\$500	\$0	\$0	\$0	\$0	\$500
New / H790401C	,			PROGRAM			HSIP	\$0	\$2,000	\$0	\$0	\$0	\$2,000
	/E ::				Construct Roundabout		поір	* -		* -	**	* -	
\$2,500	(Estimate)	0.17	011	0 " 1				\$500	\$2,000	\$0	\$0	\$0	\$2,500
15714 / H800402C	SR 80				TOMBSTONE, MP 316.5 - MP 3 Lighting & Sidewalks	18	HSIP	\$715	\$0	\$0	\$0	\$0	\$715
	,			PROGRAM			11011		• •		* -		<u> </u>
\$715	(Estimate)							\$715	\$0	\$0	\$0	\$0	\$715
15814 / H815501C	SR 80				JCT SR 90 - MULE PASS TUNN RR 3" & AR-ACFC		STP	\$3,800	\$0	\$0	\$0	\$0	\$3,800
		,		STATEWIDE		,	SIF	φ3,000	φυ	φυ	φυ	φυ	
\$4,717	(Estimate)							\$3,800	\$0	\$0	\$0	\$0	\$3,800
Name / D	SR 82			Tucson IN SUPPORT	MP-28 TO JCT SR-83		OTD	# 000	Φ.	Ф.	Φ0	*	Ф000
New / D	44.	•			9	5	STP	\$320	\$0	\$0	\$0	\$0	\$320
New / C	111	I, PAVEMEN		STATEWIDE	RR 3" AC + FR		STP	\$0	\$2,610	\$0	\$0	\$0	\$2,610
\$2,930	(Estimate)							\$320	\$2,610	\$0	\$0	\$0	\$2,930
	SR 82				SR 82 MP 36.5 TO 36.9								
15914 / H661801C		•	MINOF	R PROJECTS	Extend 2 CBC's & eliminate guardrail.	0	STP	\$1,400	\$0	\$0	\$0	\$0	\$1,400
\$1,400	(Estimate)							\$1,400	\$0	\$0	\$0	\$0	\$1,400
44040 / 1100000 / 3	SR 82			Tucson	ELGIN TURNOFF		OTO	^-	4.5	A =0-	**	*	AFC 2
11616 / H662001C	31	1, DISTRICT	MINOF	REPROJECTS	Extend CMP's, Flatten Slope & Eliminate Guardrail	0	STP	\$0	\$0	\$500	\$0	\$0	\$500
\$500	(Estimate)							\$0	\$0	\$500	\$0	\$0	\$500
	SR 82			Tucson	SR 82 MP 40.6								
14115 / H661901C		1, DISTRICT	MINOF	R PROJECTS	Extend CBC & eliminate guardrail.	0	STP	\$0	\$1,000	\$0	\$0	\$0	\$1,000
\$1,000	(Estimate)							\$0	\$1,000	\$0	\$0	\$0	\$1,000

				District	Location								
temNo/TRACS	Route				Type of Work	Length	Funding	FY 2014	FY 2015	FY 2016	FY 2017	FY 2018	Summary
14045 / 110465046	SR 87				GILA RIVER BR, STR #635 Scour Retrofit		BR	¢o.	#200	C O		ФО.	# 200
14315 / H846501C		BRIDGE SC	OUR P	ROTECTION	Scour Retroit		BK	\$0	\$300	\$0	\$0	\$0	\$300
\$300	(Estimate)			_				\$0	\$300	\$0	\$0	\$0	\$300
New / H820701C	SR 87 132, HIGH	226 IWAY SAFE	GI TY IMF	Prescott PROVEMENT PROGRAM	MP 226, SLATE CREEK CONSTRUCT TRUCK ESCAPE RAMP	3	HSIP	\$5,900	\$0	\$0	\$0	\$0	\$5,900
\$5,900	(Estimate)							\$5,900	\$0	\$0	\$0	\$0	\$5,900
	SR 87	226	GI	Prescott	SLATE CREEK								
16014 / D	311	, DISTRICT	MINOF	R PROJECTS	PE, PH 1 & 2		NH	\$50	\$0	\$0	\$0	\$0	\$50
16615 / C					Road Repair		NH	\$0	\$450	\$0	\$0	\$0	\$450
\$500	(Estimate)							\$50	\$450	\$0	\$0	\$0	\$500
	SR 87	286	CN	Prescott	CLOVER CREEK								
10617 / C	133, SLC	PE MANAG	EMEN	T PROGRAM	Rockfall Mitigation		STP	\$0	\$0	\$0	\$316	\$0	\$310
\$316	(Estimate)							\$0	\$0	\$0	\$316	\$0	\$31
	SR 87	346	NA	Holbrook	I-40 TO JCT SR 264								
11716 / C	311	, DISTRICT	MINOF	R PROJECTS	CBC Extensions		STP	\$0	\$0	\$900	\$0	\$0	\$90
\$900	(Estimate)							\$0	\$0	\$900	\$0	\$0	\$90
	SR 88		PN	(Maint)	SUPERSTITION BLVD								
16214 / H830801C	132, HIGH	IWAY SAFE	TY IMF	PROVEMENT PROGRAM	Construct Roundabout		HSIP	\$0	\$3,952	\$0	\$0	\$0	\$3,952
\$2,000	(Estimate)							\$0	\$3,952	\$0	\$0	\$0	\$3,95
	SR 88			(Const)	TONTO FOREST (GOLDFIELD TO	CANYON	LAKE)						
19314 / H700501C	132, HIGH	IWAY SAFE	TY IMF	PRÒVEMENT PROGRAM	Spot safety improvements	7	HSIP	\$2,185	\$0	\$0	\$0	\$0	\$2,18
\$2,185	(Estimate)							\$2,185	\$0	\$0	\$0	\$0	\$2,18
	SR 88	204	MA	Phoenix (Const)	APACHE JCT - TORTILLA FLAT								
13213 / H811201C	111,	PAVEMEN ⁻		SERVATIÓN - STATEWIDE	Mill 2" & 3" AC & Chip Seal	9	STP	\$4,000	\$0	\$0	\$0	\$0	\$4,00
\$4,036	(Estimate)							\$4,000	\$0	\$0	\$0	\$0	\$4,000
	SR 89				JCT US 93 - JCT SR 71								
New / H813601D		211,	DESIG	N SUPPORT	Design	10	STP	\$320	\$0	\$0	\$0	\$0	\$320
14415 / H813601C	111,	PAVEMEN ⁻		SERVATION - STATEWIDE	RR 3" & AR-ACFC		STP	\$0	\$4,500	\$0	\$0	\$0	\$4,500
\$4,506	(Estimate)							\$320	\$4,500	\$0	\$0	\$0	\$4,82
	SR 89	272	CN	Flagstaff	MP-272 TO MP-276, YARNELL HII	LL							
New / H849801C	132, HIGH	IWAY SAFE	TY IMF	PROVEMENT PROGRAM	CONSTRUCT ROADWAY IMPROVEMENTS	4	HSIP	\$0	\$0	\$4,750	\$0	\$0	\$4,750
\$4,750	(Estimate)							\$0	\$0	\$4,750	\$0	\$0	\$4,750

					District	Location								
ItemNo/TRACS	ı	Route	BMP	СО			Length	Funding	FY 2014	FY 2015	FY 2016	FY 2017	FY 2018	Summary
	SR	89		YV		DEEP WELL RANCH ROAD TO SOUT	гн сні	NO VALL	EY LIMITS					
10116 / H803901C					L CORRIDOR ISTRUCTION	Widen corridor to improve capacity, operations and safety	3	STP	\$18,000	\$0	\$0	\$0	\$0	\$18,000
\$22,000	(Estin	nate)							\$18,000	\$0	\$0	\$0	\$0	\$18,000
		89A				MP 330 - MP-333								
New / H837701C			WAY SAFE	TY IMI	PROVEMENT PROGRAM	Construct Shoulder Widening	3	HSIP	\$0	\$0	\$1,750	\$0	\$0	· , · ·
\$1,750	(Estin	nate)							\$0	\$0	\$1,750	\$0	\$0	\$1,750
		89				ROAD 4 NORTH								
19414 / H827801C	13	2, HIGH	WAY SAFE	TY IMI	PROVEMENT PROGRAM	Construct Roundabout		HSIP	\$2,630	\$0	\$0	\$0	\$0	\$2,630
\$1,700	(Estin	nate)							\$2,630	\$0	\$0	\$0	\$0	\$2,630
		89A				SOUTH OF JEROME								
16215 / C	13	33, SLO	PE MANAG	BEMEN	IT PROGRAM	Rockfall Mitigation		STP	\$0	\$372	\$0	\$0	\$0	\$372
\$372	(Estin	nate)							\$0	\$372	\$0	\$0	\$0	\$372
	SR	89				HELL CANYON BRIDGE, STR #843								
New / H851401C		1	25, BRIDGI		ACEMENT & ABILITATION	Bridge Deck Replacement		BR	\$0	\$17,000	\$0	\$0	\$0	\$17,000
\$17,000	(Estin	nate)							\$0	\$17,000	\$0	\$0	\$0	\$17,000
	SR	89				JCT SR 260 (COTTONWOOD)								
16314 / C			DISTRICT	MINOI	R PROJECTS	Construct Dual Right Turn Lanes		STP	\$300	\$0	\$0	\$0	\$0	\$300
\$300	(Estin	nate)							\$300	\$0	\$0	\$0	\$0	\$300
	SR	89A				OAK CREEK CANYON								
16414 / H741801C			, DISTRICT	MINO	R PROJECTS	Creek Bank Protection		STP	\$375	\$0	\$0	\$0	\$0	\$375
\$375	(Estin	nate)							\$375	\$0	\$0	\$0	\$0	\$375
	SR	89				PUMPHOUSE WASH - OVERLOOK								
16514 / H812601C			PAVEMEN [®]			Remove 3" AC, replace with 2 1/2" AC plus 1/2" AR-ACFC full width	3	STP	\$2,040	\$0	\$0	\$0	\$0	· ,
\$2,040	(Estin	nate)							\$2,040	\$0	\$0	\$0	\$0	\$2,040
		89A			•	OVERLOOK TO JW POWELL BLVD								
New / H703201C	13	2, HIGH	WAY SAFE	TY IMI	PROVEMENT PROGRAM	Construct Shoulder Widening	3	HSIP	\$0	\$4,000	\$0	\$0	\$0	\$4,000
\$4,000	(Estin	nate)							\$0	\$4,000	\$0	\$0	\$0	\$4,000
	SR	89A				JCT SR 89A / PLAZA WAY (FLAGST	AFF)							
16614 / H839901C		311,	DISTRICT	MINOI	R PROJECTS	Drainage Improvements		STP	\$525	\$0	\$0	\$0	\$0	\$525
\$525	(Estin	nate)							\$525	\$0	\$0	\$0	\$0	\$525
		89				SOUTH OF GRAY MOUNTAIN								
11515 / H705601C	333, (CLIMBIN	NG/PASSIN	G LAN	E PROGRAM	Passing lane (NB and SB)	3	NH	\$0	\$2,500	\$0	\$0	\$0	\$2,500
\$2,500	(Estin	nate)							\$0	\$2,500	\$0	\$0	\$0	\$2,500

					District	Location								
ItemNo/TRACS	F	Route	ВМР	СО		Location Type of Work	Length	Funding	FY 2014	FY 2015	FY 2016	FY 2017	FY 2018	Summary
	US	89	477	CN	Flagstaff	MOENKOPI WASH - HIDDEN S	PRINGS							
13313 / H811601C		111, F	PAVEMEN [*]	T PRE	SERVATION - STATEWIDE	2 1/2" AC Overlay & 1/2" AR-ACFC	8	NH	\$6,942	\$0	\$0	\$0	\$0	\$6,942
\$6,942	(Estim	ate)							\$6,942	\$0	\$0	\$0	\$0	\$6,942
	US					GRAY SPOT WASH - NORTH R								
13812 / H786601C		111, F	PAVEMEN [*]	T PRE	SERVATION - STATEWIDE		8	NH	\$6,045	\$0	\$0	\$0	\$0	\$6,045
\$6,045	(Estim	ate)							\$6,045	\$0	\$0	\$0	\$0	\$6,045
	US		524	CN	Flagstaff	BITTER SPRINGS								
16714 / H803801C		311,	DISTRICT	MINO	R PROJECTS	Install Intersection Lighting		NH	\$450	\$0	\$0	\$0	\$0	\$450
\$450	(Estim	ate)							\$450	\$0	\$0	\$0	\$0	\$450
	US	89A	524	CN	Flagstaff	JCT US 89 - COLORADO RIVE	R							
16315 / C			DISTRICT	MINO	R PROJECTS	Extend Pipes & Culverts		STP	\$0	\$1,500	\$0	\$0	\$0	\$1,500
\$1,500	(Estim	ate)							\$0	\$1,500	\$0	\$0	\$0	\$1,500
	US					JCT US 89A - BIG CUT								
14515 / C		311,	DISTRICT	MINO	R PROJECTS	EP (Pipe) Drop-Off Mitigation	3	NH	\$0	\$500	\$0	\$0	\$0	\$500
\$500	(Estim	ate)							\$0	\$500	\$0	\$0	\$0	\$500
	US	89A				COLORADO RIVER TO HOUSE								
12516 / H777501C		311,	DISTRICT	MINO	R PROJECTS	Extend pipes and culverts	28	STP	\$0	\$0	\$1,500	\$0	\$0	\$1,500
\$1,500	(Estim	ate)							\$0	\$0	\$1,500	\$0	\$0	\$1,500
	US					PAGE MAINTENANCE YARD								
16814 / H829001C		311,	DISTRICT	MINO	R PROJECTS	Widening for Turn Lanes		NH	\$350	\$0	\$0	\$0	\$0	\$350
\$350	(Estim	ate)							\$350	\$0	\$0	\$0	\$0	\$350
	SR					SR 92 - GIULIO CESARE AVE								
16914 / H849701C	133	B, HIGH) PF	WAY SAFE	TY IM	PROVEMENT L PROJECTS)	Lighting		HSIP	\$1,600	\$0	\$0	\$0	\$0	\$1,600
\$1,600	(Estim		100101111	20071	LT ROOLO 10)				\$1,600	\$0	\$0	\$0	\$0	\$1,600
	SR	92	321	СН	Safford	SR 92 @ FOOTHILLS BLVD								
17014 / H826501C	132	, HIGH	WAY SAFE	TY IM	PROVEMENT PROGRAM	Intersection Improvements		HSIP	\$0	\$1,021	\$0	\$0	\$0	\$1,021
\$1,020	(Estim	ate)							\$0	\$1,021	\$0	\$0	\$0	\$1,021
	SR	92	340	СН	Safford	SAN PEDRO RIVER BR, STR #	449							
14615 / H832301C		12	25, BRIDGI		LACEMENT & HABILITATION	Bridge Replacement		BR	\$0	\$5,200	\$0	\$0	\$0	\$5,200
\$2,900	(Estim	ate)							\$0	\$5,200	\$0	\$0	\$0	\$5,200
	SR				Safford	MELODY LANE - NACO RD								
11816 / D		311,	DISTRICT	MINO	R PROJECTS	Design (Widen to 3 Lanes)		STP	\$0	\$0	\$120	\$0	\$0	\$120
10717 / C						Widen to 3 Lanes		STP	\$0	\$0	\$0	\$1,800	\$0	\$1,800
\$1,920	(Estim	ate)							\$0	\$0	\$120	\$1,800	\$0	\$1,920

. N (TD: 00	.	D			Location			E)/ 02//	E)/ 05:=	F)/ 05 / 5	F)/ 05 :=	E) (00 (0	
temNo/TRACS	Route				Type of Work	Length	Funding	FY 2014	FY 2015	FY 2016	FY 2017	FY 2018	Summary
17114 / H840801D	US 93 132, HIGH				MP 17.4 - MP 58.4 PE, PH 1 & 2		HSIP	\$600	\$0	\$0	\$0	\$0	\$600
17114 / H840801C				PROGRAM			HSIP	\$0	\$0	\$7,500	\$0	\$0	\$7,500
	(Estimate)							\$600	\$0	\$7,500	\$0	* -	\$8,100
, , , , , , , , , , , , , , , , , , , 	US 93	17	MO	Kingman	MP 17.4 - MP 58.4 - SEGMENT 2			+	**	4 1,555	4-	**	+=,.=
New / H840801D					DESIGN, PH 1 & 2		HSIP	\$0	\$0	\$600	\$0	\$0	\$600
\$600	(Estimate)							\$0	\$0	\$600	\$0	\$0	\$60
	US 93				MP 17.4 - MP 58.4 - SEGMENT 3								
New / H840801D	132, HIGH	WAY SAFE	TY IMF	PROVEMENT PROGRAM	DESIGN, PH 1 & 2		HSIP	\$0	\$0	\$600	\$0	\$0	\$600
\$600	(Estimate)							\$0	\$0	\$600	\$0	\$0	\$600
10216 / D	US 93	341,	RURAI	L CORRIDOR			NH	\$0	\$0	\$3,000	\$0	\$0	\$3,000
\$5.500	(Estimate)		RECON	NSTRUCTION				\$0	\$0	\$3,000	\$0	\$0	\$3,000
	US 93	116	MO	Kingman	CARROW TO STEPHENS			**	**	+=,===	7-	**	+-,
10413 / H823201C		341,	RURAI		Construct 4-lane divided highway		NH	\$0	\$0	\$0	\$22,000	\$0	\$22,000
\$22,000	(Estimate)							\$0	\$0	\$0	\$22,000	\$0	\$22,000
19313 / H859501C	US 93 311,				MEDLIN CROSSOVER Construction		NH	\$0	\$1,250	\$0	\$0	\$0	\$1,250
\$1,250	(Estimate)							\$0	\$1,250	\$0	\$0	\$0	\$1,250
New / H858301C	US 93				MP 185.3 TO MP 191 CONSTRUCT ROADWAY IMPROVEMENTS	2	HSIP	\$0	\$12,724	\$0	\$0	\$0	\$12,72
\$12.724	(Estimate)			PROGRAM				\$0	\$12.724	\$0	\$0	\$0	\$12,72
Ψ12,724	US 93	194	ΥV	Prescott	JCT SR-89 TO RINCON ROAD			Ψ0	Ψ12,724	ΨΟ	ΨΟ	ΨΟ	Ψ12,72
New / D	00 00	211,	DESIG	SN SUPPORT	Design	4	NH	\$320	\$0	\$0	\$0	\$0	\$320
New / C	111,	PAVEMEN [®]		SERVATION - STATEWIDE	RR 3" AC + FR		NH	\$0	\$2,373	\$0	\$0	\$0	\$2,373
\$2,693	(Estimate)							\$320	\$2,373	\$0	\$0	\$0	\$2,693
	US 95				US-95 AND 8E INTERSECTION								
New / H838801C	132, HIGH	WAY SAFE	TY IMF	PROVEMENT PROGRAM	Construct Roundabout	0	HSIP	\$0	\$0	\$1,976	\$0	\$0	\$1,976
\$1,976	(Estimate)							\$0	\$0	\$1,976	\$0	\$0	\$1,976
	US 95			Yuma				A : ==					•
11415 / D		,			PE, PH 1 & 2		NH	\$1,500	\$0	\$0	\$0	\$0	\$1,500
10416 / H459901C		214, SYS1	TEM MA	ANAGEMENT	Construct New Bridge		NH	\$0	\$13,500	\$0	\$0	\$0	\$13,500
\$15,000	(Estimate)							\$1,500	\$13,500	\$0	\$0	\$0	\$15,000

				51									
ItemNo/TRACS	Route	ВМР	СО		Location Type of Work	Length	Funding	FY 2014	FY 2015	FY 2016	FY 2017	FY 2018	Summary
	SR 95	143	LA	Yuma	SR 95 @ MOHAVE RD								
19413 / H848901D	,	HWAY SAFE	ETY IMI	PROVEMENT PROGRAM	Construction		HSIP	\$1,500	\$0	\$0	\$0	\$0	\$1,500
\$1,500	(Estimate)							\$1,500	\$0	\$0	\$0	\$0	\$1,500
17214 / H849201C	SR 95 132, HIGI	148 HWAY SAFE	LA ETY IMI	PROVEMENT	CIENEGA SPRINGS RD SB Left Turn Lane		HSIP	\$500	\$0	\$0	\$0	\$0	\$500
	(Estimate)			PROGRAM				\$500	\$0	\$0	\$0	\$0	\$500
\$300	SR 95	250	MO	Vingmon	AVIATION WAY - BULLHEAD	CITY DADKY	MAN	\$300	φυ	φυ	φυ	φυ	\$300
19613 / H859801D					Construction		STP	\$0	\$500	\$0	\$0	\$0	\$500
\$500	(Estimate)							\$0	\$500	\$0	\$0	\$0	\$500
	SR 101L	51	MA	Phoenix (Const)	RED MOUNTAIN - CHANDLE	R BLVD							
13016 / C		164, SIG	N REH		Sign Rehabilitation		NH	\$0	\$0	\$2,000	\$0	\$0	\$2,000
\$2,000	(Estimate)							\$0	\$0	\$2,000	\$0	\$0	\$2,000
	US 160	343	CN	Flagstaff	TONALEA								
17314 / H803701C	31	, DISTRICT	MINO	R PROJECTS	Install Intersection Lighting		NH	\$300	\$0	\$0	\$0	\$0	\$300
•	(Estimate)							\$300	\$0	\$0	\$0	\$0	\$300
	SR 169				PASSING LANES								
15214 / C	31	, DISTRICT	MINO	R PROJECTS	Construction		STP	\$700	\$0	\$0	\$0	\$0	\$700
\$700	(Estimate)							\$700	\$0	\$0	\$0	\$0	\$700
	U				CHERRY RD								
17414 / H851601C		, DISTRICT	MINO	R PROJECTS	Box Extension		STP	\$250	\$0	\$0	\$0	\$0	\$250
\$250	(Estimate)							\$250	\$0	\$0	\$0	\$0	\$250
	US 180				NAVAJO RD - FLAGSTAFF C								
11916 / H777401C		341,	RURA RECON	L CORRIDOR NSTRUCTION	Widening, C&G, Drainage Improvemen	ts	STP	\$0	\$0	\$1,000	\$0	\$0	\$1,000
	(Estimate)							\$0	\$0	\$1,000	\$0	\$0	\$1,000
		338	AP	Globe	BEAVER DAM-RANCH (EB &								
17514 / H752001C		PAVEMEN		SERVATION - STATEWIDE		9	STP	\$5,400	\$0	\$0	\$0	, -	*-,
\$5,400	(Estimate)							\$5,400	\$0	\$0	\$0	\$0	\$5,400
	US 180	386	AP	Globe	GENERATING STATION RD -								
14715 / H812701C	111	PAVEMEN		SERVATION - STATEWIDE		8	STP	\$0	\$3,900	\$0	\$0	\$0	\$3,900
\$3,900	(Estimate)							\$0	\$3,900	\$0	\$0	\$0	\$3,900
Na / 1.104.0004.5	US 180	407	AP	Globe	JUAN CARILLO - FH275		OTD	Форо			***	40	ФССС
New / H812801D				SN SUPPORT		5	•	\$320	\$0	\$0	\$0	\$0	\$320
14815 / H812801C		PAVEMEN		SERVATION - STATEWIDE	RR 3" AC & AR & ACFC		STP	\$0	\$1,600	\$0	\$0	\$0	\$1,600
\$1,600	(Estimate)			<u> </u>				\$320	\$1,600	\$0	\$0	\$0	\$1,920


					District	Location									
ItemNo/TRA	.CS R	Route	BMP	CO		Type of Work	Length	F	unding	FY 2014	FY 2015	FY 2016	FY 2017	FY 2018	Summary
	SR					WILLCOX - KANSAS SETTLEM									
17614 / H81	5701C	111, F	PAVEMENT		ERVATION - STATEWIDE	R & R 3" AC & CHIP SEAL	6		STP	\$3,500	\$0	\$0	\$0	\$0	\$3,500
	\$3,500 (Estim	ate)								\$3,500	\$0	\$0	\$0	\$0	\$3,500
	SR				Globe	WINDY HILL									
19514 / H85		,	DISTRICT	MINOR	PROJECTS	Install Drainage Facility CBC			STP	\$250	\$0	\$0	\$0	**	\$250
	\$250 (Estim									\$250	\$0	\$0	\$0	\$0	\$250
14112 / H78	8301C		62 PAVEMENT	PRES	Safford ERVATION - STATEWIDE	COCHISE POWER PLANT - JCT RR 2"AC + 3"AC + FR			STP	\$3,687	\$0	\$0	\$0	\$0	\$3,687
	\$3,687 (Estim	ate)			<u> </u>					\$3,687	\$0	\$0	\$0	\$0	\$3,687
	US	191				MP 100.7 TO SR 266									
10114 / D					CORRIDOR	Design parallel roadway			STP	\$0	\$0	\$0	\$2,000	\$0	\$2,000
	\$2,000 (Estim	ate)								\$0	\$0	\$0	\$2,000	\$0	\$2,000
	US	191				JCT SR-366 TO FARIGROUNDS	3								
New / D					N SUPPORT	· ·	4		STP	\$320	\$0	\$0	\$0	\$0	\$320
New / C		111, F	PAVEMENT		ERVATION - STATEWIDE	RR 3" AC + FR			STP	\$0	\$2,041	\$0	\$0	\$0	\$2,041
	\$2,361 (Estim	ate)								\$320	\$2,041	\$0	\$0	\$0	\$2,361
	US					MP 120.5 - JCT US-70									
12016 / H83	2401C	311,	DISTRICT	MINOR	PROJECTS	Intersection Improvement	1		STP	\$0	\$0	\$657	\$0	\$0	\$657
	\$656 (Estim	ate)								\$0	\$0	\$657	\$0	\$0	\$657
	US	191				BACK COUNTRY BYWAY TO C									
New / D					N SUPPORT	· ·	5		STP	\$320	\$0	\$0	\$0	* -	\$320
New / C		111, F	PAVEMENT		ERVATION - STATEWIDE	RR 3" FR (SHOULDERS)			STP	\$0	\$2,734	\$0	\$0	\$0	\$2,734
	\$3,054 (Estim	ate)								\$320	\$2,734	\$0	\$0	\$0	\$3,054
	US	191				COUNTY LINE - MP 151									
New / D					N SUPPORT	· ·	7		STP	\$320	\$0	\$0	\$0	* -	\$320
New / C		111, F	PAVEMENT		ERVATION - STATEWIDE	RR 3" AC + CHIP SEAL			STP	\$0	\$3,859	\$0	\$0	\$0	\$3,859
	\$4,179 (Estim	ate)								\$320	\$3,859	\$0	\$0	\$0	\$4,179
	US	191				CEMETARY ROAD TO GENERA	TING STAT	ГΙС	ON ROAD)					
New / D			211,	DESIG	N SUPPORT	Design	3		STP	\$320	\$0	\$0	\$0	\$0	\$320
New / C		111, F	PAVEMENT		ERVATION - STATEWIDE	RR 3" AC & SUBGRADE RECONSTRUCT	ΓΙΟΝ		STP	\$0	\$1,754	\$0	\$0	\$0	\$1,754
	\$2,074 (Estim	ate)								\$320	\$1,754	\$0	\$0	\$0	\$2,074
	US					I-10/ US-191 TI AT MP331									
14915 / D		311,	DISTRICT	MINOR	PROJECTS	Design / Construct Improvements			STP	\$0	\$875	\$0	\$0	\$0	\$875
	\$875 (Estim	ate)								\$0	\$875	\$0	\$0	\$0	\$875

					•		•						
ItemNo/TRACS	Route	BMP	СО		Location Type of Work	Lenath	Funding	FY 2014	FY 2015	FY 2016	FY 2017	FY 2018	Summary
	US 191				SANDERS - WITCH WELLS	- 3	- · · · ·						
12116 / C					Fencing & Cattle Guards		STP	\$0	\$0	\$500	\$0	\$0	\$500
\$500	(Estimate)							\$0	\$0	\$500	\$0	\$0	\$50
	US 191	418	AP	Holbrook	BURNSIDE - CHINLE								
15015 / C	31	1, DISTRICT	MINOF	RPROJECTS	Fencing & Cattle Guards		STP	\$0	\$1,000	\$0	\$0	\$0	\$1,00
\$1,000	(Estimate)							\$0	\$1,000	\$0	\$0	\$0	\$1,00
	US 191				MP 436 TO CHINLE								
New / D				N SUPPORT	9	10	STP	\$320	\$0	\$0	\$0	* -	\$32
New / C	111	, PAVEMEN		SERVATION - STATEWIDE	RR 3" AC+FR		STP	\$0	\$5,695	\$0	\$0	\$0	\$5,69
\$6,015	(Estimate)							\$320	\$5,695	\$0	\$0	\$0	\$6,01
	US 191				MANY FARMS - AC RD 508								
15115 / H859201C	31	1, DISTRICT	MINOF	RPROJECTS	Fencing widening		STP	\$0	\$300	\$0	\$0	\$0	\$30
\$300	(Estimate)							\$0	\$300	\$0	\$0	\$0	\$30
	US 191	482	AP	Holbrook	ROUND ROCK - JCT US 160								A
17814 / H813201C	111	, PAVEMEN		SERVATION - STATEWIDE		28	STP	\$3,650	\$0	\$0	\$0	\$0	\$3,65
\$3,650	(Estimate)							\$3,650	\$0	\$0	\$0	\$0	\$3,65
	SR 202L		MA	Phoenix (Const)	PUMP STATION								
16415 / D	31	1, DISTRICT	MINOF		PE, PH 1 & 2		STP	\$0	\$50	\$0	\$0	\$0	\$5
12616 / D							NH	\$0	\$0	\$70	\$0	\$0	\$70
12716 / C					Flood Erosion Control		NH	\$0	\$0	\$210	\$0	\$0	\$21
\$330	(Estimate)							\$0	\$50	\$280	\$0	\$0	\$33
	SR 260	211	ΥV	Prescott	THOUSAND TRAILS RD								
17914 / C	31	1, DISTRICT	MINOF	RPROJECTS	New Tapers to Standard		STP	\$200	\$0	\$0	\$0	\$0	\$200
\$200	(Estimate)							\$200	\$0	\$0	\$0	\$0	\$20
	SR 260				THOUSAND TRAILS TO I-17								
11115 / D				. CORRIDOR STRUCTION	Design (Interim Improvements)		STP	\$0	\$1,000	\$0	\$0	\$0	\$1,000
10616 / C		•	KLOO!	or noon on	Construct Interim Improvements		STP	\$0	\$0	\$0	\$0	\$6,000	\$6,000
\$7,000	(Estimate)							\$0	\$1,000	\$0	\$0	\$6,000	\$7,000
	SR 260	220	YV	Prescott	CAMP VERDE								
18014 / D	31	1, DISTRICT	MINOF	RPROJECTS	PE, PH 1 & 2		STP	\$100	\$0	\$0	\$0	\$0	\$100
16715 / C					Pedestrian Bridge		STP	\$0	\$1,000	\$0	\$0	\$0	\$1,000
\$1,100	(Estimate)							\$100	\$1,000	\$0	\$0	\$0	\$1,10
	SR 260				RIM RD - GIBSON RD SEGMEN								
15215 / H824501D	132, HIG	HWAY SAFE	TY IMF	ROVEMENT PROGRAM	Shoulder Widening Program, PE, P1 & 2	23	HSIP	\$0	\$750	\$0	\$0	\$0	\$75
\$750	(Estimate)							\$0	\$750	\$0	\$0	\$0	\$750

ItemNo/TRACS	Douto	DMD	-	District	Location Type of Work	Longth	Funding	EV 2014	EV 2015	EV 2016	EV 2017	EV 2018	Cummanı
Itemino/TRACS	Route	BMP			Type of Work		Funding	FY 2014	FY 2015	FY 2016	FY 2017	FY 2018	Summary
18114 / H824501D	SR 260 132, HIGH		NA TY IMI		RIM RD - GIBSON RD, SEGMENT Shoulder Widening Program, PE, P1 & 2		HSIP	\$750	\$0	\$0	\$0	\$0	\$750
\$750	(Estimate)							\$750	\$0	\$0	\$0	\$0	\$750
	SR 260	321	NA	Globe	COTTONWOOD WASH - SHOWLO	W							
18214 / H812901C	<u> </u>	PAVEMENT	r PRES	SERVATION - STATEWIDE	RR 3" AC & AR-ACFC	9	NH	\$4,700	\$0	\$0	\$0	\$0	\$4,700
\$4,847	(Estimate)							\$4,700	\$0	\$0	\$0	\$0	\$4,700
New / H825601C	SR 260 132, HIGH		NA TY IMI		CHENEY RANCH LOOP TO BISO Construct Shoulder Widening		TRAIL HSIP	\$0	\$1,100	\$0	\$0	\$0	\$1,100
\$1,100	(Estimate)			TROOKAW				\$0	\$1,100	\$0	\$0	\$0	\$1,100
	SR 264	441	AP	Holbrook	BURNSIDE - CROSS CANYON								
New / H813301D		211,	DESIG	SN SUPPORT	Design	18	STP	\$320	\$0	\$0	\$0	\$0	\$320
16815 / H813301C	111, I	PAVEMENT		SERVATION - STATEWIDE	2" AC & AR-ACFC		STP	\$0	\$7,000	\$0	\$0	\$0	\$7,000
\$7,000	(Estimate)							\$320	\$7,000	\$0	\$0	\$0	\$7,320
	SR 264				BURNSIDE - SUMMIT								
15315 / C	311,	DISTRICT	MINO	R PROJECTS	Fence & Cattle Guards		STP	\$0	\$700	\$0	\$0	\$0	\$700
\$700	(Estimate)							\$0	\$700	\$0	\$0	\$0	\$700
	SR 264				US 191 TO SAWMILL ROAD, SEC								
New / H824601C	<u> </u>	WAY SAFE	TY IMI	PROVEMENT PROGRAM	Construct Shoulder Widening	9	HSIP	\$2,210	\$0	\$0	\$0	\$0	\$2,210
\$2,210	(Estimate)							\$2,210	\$0	\$0	\$0	\$0	\$2,210
	SR 264				US 191 TO SAWMILL ROAD, SEC				A =			A =	
15415 / H824601D	132, HIGH	WAY SAFE	TY IMI	PROVEMENT		9	HSIP	\$700	\$0	\$0	\$0	\$0	\$700
New / H824601D					Construct Shoulder Widening		HSIP	\$0	\$3,770	\$0	\$0	\$0	\$3,770
\$4,520	(Estimate)							\$700	\$3,770	\$0	\$0	\$0	\$4,470
N / L 100 4004 D	SR 264				US 191 TO SAWMILL ROAD, SEC		HOID	Ф.	#700	Ф0	Φ0	Ф0	#700
New / H824601D	132, HIGH	WAY SAFE	I Y IIVII	PROVEMENT	Design - Ph 1 & 2	9	HSIP	\$0	\$700	\$0	\$0	\$0	\$700
New / H824601D					Construct Shoulder Widening		HSIP	\$0	\$0	\$3,770	\$0	\$0	\$3,770
\$4,470	(Estimate)							\$0	\$700	\$3,770	\$0	\$0	\$4,470
	SR 264				GANADO SECTION								
18414 / C	311,	DISTRICT	MINO	R PROJECTS	Widening to 3 Lanes & TL		STP	\$0	\$0	\$250	\$0	\$0	\$250
\$250	(Estimate)							\$0	\$0	\$250	\$0	\$0	\$250
	SR 264				GANADO WASH BRIDGE STR#10	46							
New / H676801C	12	25, BRIDGE		ACEMENT & ABILITATION	Bridge Replacement		BR	\$0	\$0	\$4,600	\$0	\$0	\$4,600
\$4,600	(Estimate)							\$0	\$0	\$4,600	\$0	\$0	\$4,600

				District	Location								
ItemNo/TRACS	Route	BMP			Type of Work		Funding	FY 2014	FY 2015	FY 2016	FY 2017	FY 2018	Summary
New / H829501C	SR 264				FISH WASH BRIDGE, STR #1015 Bridge Replacement		BR	\$0	\$3,000	\$0	\$0	\$0	\$3,000
			REHA	ABILITATION	·			\$0	\$3,000	\$0	\$0	\$0	\$3,000
	SR 264	450	۸D	Halbraak	CROSS CANYON - SUMMIT			Ψ0	Ψ5,000	Ψ0	Ψ0	Ψ0	Ψ5,000
19614 / H786301C			T PRES		2" AC & AR-ACFC	6	STP	\$3,000	\$0	\$0	\$0	\$0	\$3,000
\$3,000	(Estimate)							\$3,000	\$0	\$0	\$0	\$0	\$3,000
New / D	SR 287			Tucson N SUPPORT	JCT I-10 TO LA PALMA ROAD	10	STP	\$320	\$0	\$0	\$0	\$0	\$320
New / C	111				RR 3" AC (MP 116-118) & CHIP SEAL	10	STP	\$320	\$1,803	\$0 \$0	\$0 \$0	* -	\$1,803
		TAVEIVILIN			(MP119-125.5)		SIF			φυ	* -	* -	
\$2,123	(Estimate)							\$320	\$1,803	\$0	\$0	\$0	\$2,123
	SR 288		GI	Globe	ROOSEVELT - YOUNG								
18514 / H859701C		, DISTRICT	MINOR	RPROJECTS	CBC Extension		STP	\$200	\$0	\$0	\$0	* -	\$200
\$200	(Estimate)							\$200	\$0	\$0	\$0	\$0	\$200
10010/0	SR 288		GI	Globe	SOUTH OF YOUNG					•			
12316 / C	•	PE MANAG	EINEN	I PROGRAM	Rockfall Mitigation		STP	\$0	\$0	\$873	\$0	* -	\$873
\$873	(Estimate)							\$0	\$0	\$873	\$0	\$0	\$873
18814 / H821701C	999 153	, REST ARE	SW EA PRE		BURNT WELL & EHRENBERG RE Water/Waste water System & Structural, Mechanical and Electrical Rehab	EST AREA	STP	\$2,950	\$0	\$0	\$0	\$0	\$2,950
\$1,400	(Estimate)							\$2,950	\$0	\$0	\$0	\$0	\$2,950
	999		SW	Statewide	GREATER ARIZONA PASSING LA	ANE							
10914 / D	333, CLIMBI	NG/PASSIN	G LAN	E PROGRAM	Design passing lanes		FA	\$900	\$0	\$0	\$0	\$0	\$900
10915 / D							FA	\$0	\$900	\$0	\$0	\$0	\$900
11015 / C					Construct passing lanes		FA	\$0	\$0	\$1,500	\$0	\$0	\$1,500
\$3,300	(Estimate)							\$900	\$900	\$1,500	\$0	\$0	\$3,300
	999		SW	Kingman	HAVILAND & MARBLE CANYON	REST AR	EAS						
15715 / H826301D	153	, REST ARE			PE, PH 1 & 2		STP	\$0	\$350	\$0	\$0	\$0	\$350
12416 / H826301C					Haviland: Structural Rehab / Marble Canyon Replace Composting Toilets & Structural Re		STP	\$0	\$0	\$0	\$0	\$1,200	\$1,200
\$500	(Estimate)		-					\$0	\$350	\$0	\$0	\$1,200	\$1,550
	999				I-17 AND I-40, INLAID PAVEMEN								
19114 / C	132, HIGH	IWAY SAFE	TY IMP	PROVEMENT PROGRAM	Inlaid pavement markings	51	HSIP	\$2,800	\$0	\$0	\$0	* -	\$2,800
\$2,800	(Estimate)							\$2,800	\$0	\$0	\$0	\$0	\$2,800

		D14D		District	Location		- "	E)/ 004.4	E)/ 0045	F)/ 00/10	E)/ 00.17	F)/ 0040	
ItemNo/TRACS	Route	BMP			Type of Work	Length	Funding	FY 2014	FY 2015	FY 2016	FY 2017	FY 2018	Summary
18714 / C	999	// A \ \ \ \ \ \ \ \ \ \ \ \ \ \ \ \ \ \			ROAD SAFETY ASSESSMENT Road Safety Assessment, PE Ph 1		HSIP	\$400	\$0	\$0	\$0	\$0	\$400
	132, 111011	WATSALI		PROGRAM	Road Salety Assessment, FL FII I		_	*	**	* -	•	* -	·
15915 / C							HSIP	\$0	\$400	\$0	\$0	\$0	\$400
New / D							HSIP	\$0	\$0	\$400	\$0	\$0	\$400
\$600 (Estimate)							\$400	\$400	\$400	\$0	\$0	\$1,200
	999			Tucson	SACATON & CANOA RANCH REST	Γ AREAS							
18914 / H821301D	153,	REST AR	REA PRI	ESERVATION	PE, PH 1 & 2		STP	\$550	\$0	\$0	\$0	\$0	\$550
15615 / H821301C					Water/Wastewater System & Structural and Electrical Rehab		STP	\$0	\$2,970	\$0	\$0	\$0	\$2,970
\$2,150 (Estimate)							\$550	\$2,970	\$0	\$0	\$0	\$3,520
New / H862401L	999 132, HIGH	WAY SAF		PROVEMENT	STATEWIDE ROADWAY DEPARTURE IMPLEMENTATION	l	HSIP	\$1,000	\$0	\$0	\$0	\$0	\$1,000
New / H820601C				PROGRAM	PLAN - SCOPING TREE THINNING		HSIP	\$0	\$0	\$2,000	\$0	\$0	\$2,000
								\$1,000	\$0	\$2,000	\$0	\$0	\$3,000
	999		MA	Phoenix	VARIOUS LOCATIONS			ψ1,000	Ψ0	Ψ2,000	Ψ0	Ψ0	Ψο,οοο
15815 / H832001C	311,	DISTRICT	T MINO	(Maint) R PROJECTS	Drainage Tunnel Improvements		STP	\$0	\$1,577	\$0	\$0	\$0	\$1,577
\$1,577 (Estimate)							\$0	\$1,577	\$0	\$0	\$0	\$1,577
	999	0) YU	Yuma	AVENUE 3E (County to Provide M	atch Pe	r JPA)						
New / SZ05301C	331, SPOT C.	APACITY		PERATIONAL ROVEMENTS	Construct (Intersection Improvements)		STP	\$4,200	\$0	\$0	\$0	\$0	\$4,200
\$4,200 (Estimate)							\$4,200	\$0	\$0	\$0	\$0	\$4,200
	999				RURAL INTELLIGENT TRANSPOR	TATION							
16115 / H853001C	(335, RUR <i>i</i>	AL ITS -	- STATEWIDE	Construct		FA	\$0	\$4,600	\$0	\$0	\$0	\$4,600
\$4,600 (Estimate)							\$0	\$4,600	\$0	\$0	\$0	\$4,600
	999				RURAL INTELLIGENT TRANSPOR	TATION	SYSTEMS	- PHASE 11					
16015 / H853101D	3	335, RUR	AL ITS -	- STATEWIDE	Design		FA	\$0	\$500	\$0	\$0	\$0	\$500
10917 / H853101C					Construct		FA	\$0	\$0	\$0	\$4,600	\$0	\$4,600
\$5,100 (Estimate)							\$0	\$500	\$0	\$4,600	\$0	\$5,100
	999				RURAL INTELLIGENT TRANSPOR	TATION	SYSTEMS						
10817 / D		335, RUR	AL ITS -	- STATEWIDE	Design		FA	\$0	\$0	\$0	\$500	\$0	\$500
\$500 (Estimate)							\$0	\$0	\$0	\$500	\$0	\$500
				Th	ere are 298 line items in the HIGHWAY se	ection of the	ne Program	\$269,634	\$275,162	\$247,569	\$41,506	\$9,200	\$843,071



	District Location							
mNo/TRACS	Route BMP CO Resource Type of Work Le	ngth Funding	FY 2014	FY 2015	FY 2016 F	Y 2017 I	FY 2018 S	Summary
	PRESERVATION							
PAVEMEN	T PRESERVATION, PAVEMENT PRESERVATION - STATEWIDE							
72514	111.00 Pavement Preservation	FA	\$9,445	\$0	\$0	\$0	\$0	
72515		FA	\$0	\$56,973	T -	* -		
72516		FA	\$0	\$0				
72517 72518		FA FA	\$0 \$0	\$0 \$0			,	
72010		- FA	\$9,445	\$56,973		\$76,447	<u> </u>	
	SUMMARY TOTAL OF PAVE	MENT PRESERV	ATION, PAVEN	ENT PRESE	RVATION - STA	TEWIDE SU	IBPROGRAM	\$321,6
PAVEMEN	T PRESERVATION, MINOR PAVEMENT PRESERVATION - STATEV	<u>VIDE</u>						
74814	112.00 Minor & Preventative Pavement Preservation	FA	\$14,000	\$0				
74815		FA	\$0	\$14,000		* -	T -	
74816		FA	\$0	\$0	+ -,	* -	T -	
74817		FA	\$0 \$0	\$0	T -	+ -,	,	
74818		FA _	\$0 \$14,000	\$14,000		\$0 \$16,000	<u> </u>	
	SUMMARY TOTAL OF PAVEMENT PI	RESERVATION,					. ,	\$76,0
BRIDGE P	RESERVATION, BRIDGE REPLACEMENT & REHABILITATION	•					_	
76214	125.00 Bridge Replacement & Rehabilitation	BR	\$880	\$0	\$0	\$0	\$0	
76215	120:00 2 nago replacement a renazimanon	BR	\$0	\$2,760				
76216		BR	\$0	\$C				
76217		BR	\$0	\$0				
76218		BR _	\$0	\$0	, , , , , , , , , , , , , , , , , , ,	, ,	<u> </u>	
	CUMMA DV TOTAL OF DDID	OF PRESERVA	\$880	\$2,760	, , , , , , , , ,	\$40,000	, -,	¢oe e
BRIDGE B	SUMMARY TOTAL OF BRID			KEPLACEWE	INI & RENABIL	ITATION SU	IBPROGRAM	\$85,6
BRIDGE P	RESERVATION, BRIDGE REPLACEMENT & REHABILITATION (LO	CAL PROJEC	<u> </u>					
700::			**			. .		
76214	125.90 Bridge Replacement & Rehabilitation	BR	\$3,900	\$0	* -	* -	T -	
76215	125.90 Bridge Replacement & Rehabilitation	BR	\$0	\$3,900	\$0	\$0	\$0	
76215 76216	125.90 Bridge Replacement & Rehabilitation	BR BR	\$0 \$0	\$3,900 \$0	\$0 \$3,900	\$0 \$0	\$0 \$0 \$0	
76215 76216 76217	125.90 Bridge Replacement & Rehabilitation	BR	\$0 \$0 \$0	\$3,900 \$0 \$0	\$0 \$3,900 \$0 \$0	\$0 \$0 \$3,900	\$0 \$0 \$0 \$0	
76215 76216	125.90 Bridge Replacement & Rehabilitation	BR BR BR	\$0 \$0	\$3,900 \$0	\$0 \$3,900 \$0 \$0 \$0	\$0 \$0 \$3,900	\$0 \$0 \$0 \$0 \$0 \$3,900	
76215 76216 76217	125.90 Bridge Replacement & Rehabilitation SUMMARY TOTAL OF BRIDGE PRESERVATION,	BR BR BR BR	\$0 \$0 \$0 \$0 \$0 \$3,900	\$3,900 \$0 \$0 \$3,900	\$0 \$3,900 \$0 \$0 \$0 \$0 \$3,900	\$0 \$0 \$3,900 \$0 \$3,900	\$0 \$0 \$0 \$0 \$0 \$3,900 \$3,900	\$19,5
76215 76216 76217 76218	J.	BR BR BR BR	\$0 \$0 \$0 \$0 \$0 \$3,900	\$3,900 \$0 \$0 \$3,900	\$0 \$3,900 \$0 \$0 \$0 \$0 \$3,900	\$0 \$0 \$3,900 \$0 \$3,900	\$0 \$0 \$0 \$0 \$0 \$3,900 \$3,900	\$19,5
76215 76216 76217 76218	SUMMARY TOTAL OF BRIDGE PRESERVATION, RESERVATION, BRIDGE INSPECTION & INVENTORY 126.00 Bridge Inspection Program for emergency bridge repairs & upgrading, DecK	BR BR BR BR	\$0 \$0 \$0 \$0 \$0 \$3,900	\$3,900 \$0 \$0 \$3,900	\$0 \$0 \$3,900 \$0 \$0 \$0 \$0 \$0 \$3,900 \$0 \$1,900 \$0 \$1,900	\$0 \$3,900 \$3,900 \$3,900 OJECTS) SU	\$0 \$0 \$0 \$0 \$3,900 \$3,900 \$BPROGRAM	\$19,5
76215 76216 76217 76218 BRIDGE P	SUMMARY TOTAL OF BRIDGE PRESERVATION, RESERVATION, BRIDGE INSPECTION & INVENTORY	BR BR BR BR <u>-</u>	\$0 \$0 \$0 \$0 \$3,900 ACEMENT & RE	\$3,900 \$0 \$0 \$0 \$3,900 THABILITATIO	\$0 \$0 \$3,900 \$0 \$0 \$0 \$3,900 \$0 \$3,900 \$0 \$3,900 \$0 \$0	\$0 \$3,900 \$3,900 \$3,900 OJECTS) SU	\$0 \$0 \$0 \$0 \$3,900 \$3,900 \$3,900 \$3,900 \$3,900 \$3,900	\$19,5
76215 76216 76217 76218 BRIDGE PI 71414	SUMMARY TOTAL OF BRIDGE PRESERVATION, RESERVATION, BRIDGE INSPECTION & INVENTORY 126.00 Bridge Inspection Program for emergency bridge repairs & upgrading, DecK	BR BR BR BR BRIDGE REPLA	\$0 \$0 \$0 \$0 \$3,900 \$6,005	\$3,900 \$0 \$0 \$0 \$3,900 THABILITATIO	\$0 \$0 \$3,900 \$0 \$0 \$0 \$3,900 DN (LOCAL PRO \$0 \$0	\$0 \$3,900 \$3,900 \$3,900 OJECTS) SU	\$0 \$0 \$0 \$3,900 \$3,900 \$3,900 \$3,900 \$3,900 \$3,900 \$0 \$0 \$0 \$0	\$19,
76215 76216 76217 76218 BRIDGE PI 71414 71415	SUMMARY TOTAL OF BRIDGE PRESERVATION, RESERVATION, BRIDGE INSPECTION & INVENTORY 126.00 Bridge Inspection Program for emergency bridge repairs & upgrading, DecK	BR BR BR BR BRIDGE REPLA FA FA FA FA	\$0 \$0 \$0 \$0 \$3,900 \$6,005 \$6,005	\$3,900 \$0 \$0 \$0 \$3,900 HABILITATIO \$0 \$6,735	\$0 \$0 \$0 \$3,900 \$0 \$0 \$0 \$0 \$0 \$0 \$0 \$0 \$0 \$0 \$0 \$0 \$	\$0 \$3,900 \$3,900 \$3,900 OJECTS) SU \$0 \$0 \$7,500	\$0 \$0 \$0 \$0 \$3,900 \$3,900 \$BPROGRAM \$0 \$0 \$0 \$0 \$0 \$0 \$3,900 \$0 \$0 \$0 \$0 \$0 \$0 \$0 \$0 \$0	\$19,5
76215 76216 76217 76218 P BRIDGE PI 71414 71415 71416	SUMMARY TOTAL OF BRIDGE PRESERVATION, RESERVATION, BRIDGE INSPECTION & INVENTORY 126.00 Bridge Inspection Program for emergency bridge repairs & upgrading, DecK	BR BR BR BR BRIDGE REPLA FA FA	\$0 \$0 \$0 \$0 \$3,900 \$6,005 \$0 \$0	\$3,900 \$0 \$0 \$0 \$3,900 FHABILITATIO \$0 \$6,735	\$0 \$0 \$0 \$0 \$3,900 \$0 \$0 \$0 \$0 \$0 \$0 \$0 \$0 \$0 \$0 \$0 \$0 \$	\$0 \$3,900 \$3,900 \$3,900 OJECTS) SU \$0 \$0 \$7,500	\$0 \$0 \$0 \$3,900 \$3,900 \$3,900 \$5,900 \$0 \$0 \$0 \$0 \$0 \$0 \$0 \$0 \$3,900 \$0 \$0 \$0 \$0 \$0 \$0 \$0 \$0 \$0	\$19,5

N. /TDAGG		. 5145	District	Location				F)/ 0011	F)/ 0045	F)/ 0040	E)/ 00.17	F)/ 0040	
mNo/TRACS	Rou		CO Resource	Type of Work		Length	Funding	FY 2014	FY 2015	FY 2016	FY 2017	FY 2018	Summary
SYSTEM	1 PRES	SERVAT	ION										
SAFETY F	PROGRA	M, HIGHW	AY SAFETY I	MPROVEMEN	T PROGRAM								
72814	132.00	Safety					HSIP	\$1,130	\$0	0	\$0	\$0	\$0
72815		,					HSIP	\$0	\$224	4	\$0	\$0	\$0
72816							HSIP	\$0	\$0	0 \$1,7		\$0	\$0
72817							HSIP	\$0	\$0		\$0 \$36		\$0
72818							HSIP _	\$0	\$(\$0		,000
					SUMMARY TOTA	. 05 0455	TV DD00D	\$1,130	\$22	,			5,000
CAFETY	DOODA	M DAIL M	AVIIIOIIMAV	CDOCCINO	SUMMARY TOTA	L OF SAFE	I Y PROGRA	AW, HIGHWAY	SAFETY INF	ROVEWIENT	PROGRAM	SUBPRUGI	RAM \$75,0
			AY HIGHWAY	CRUSSING					4	_			
72614	132.02	Safety					RHC	\$2,340	\$(\$0 \$0	\$0 \$0	\$0 \$0
72615							RHC	\$0	\$2,340		\$0	\$0 \$0	\$0 \$0
72616							RHC	\$0	\$(\$0 240	\$0 \$0
72617 72618							RHC RHC	\$0 \$0	\$(\$(\$0 \$2 \$0	,340 \$0 \$2	\$0 - 340
72010							KHC _	\$2,340	\$2,34		•		2,340 2, 340
					CI	MANA DV TO	TAL OF SA	پورې FETY PROGR					<u>, </u>
CAFETY	DOODA	M CLODE	MANIAOEME	NT DDOODAA		WIWAKTIO	TAL OF SA	rei i PROGR	AW, KAILWA	T HIGHWAT	CROSSING	SUBPRUGI	KAW \$11,7
			MANAGEME	NI PROGRAM	<u>'I</u>				4	_			
77013	133.00	Design/Con:	struct				FA	\$1,400	\$0		\$0	\$0	\$0
77018							FA _	\$0	\$(\$0		,400
								\$1,400	\$0		\$0		,400
BUBU IO T	DANOIT		UDO EL DEDI	V 0 DIOADI E		MARY IOIA	AL OF SAFE	ETY PROGRAI	VI, SLOPE MA	NAGEMENI	PROGRAM	SUBPROGI	RAM \$2,8
			NDS, ELDERL						4	_		4-	
75414	141.00	Section 530		5310 Elderly & Dis	abled, Section 5311 F	Rural &	STP	\$1,500	\$0		\$0	\$0	\$0
75415							STP	\$0	\$1,500		\$0	\$0	\$0
75416							STP	\$0	\$(\$0	\$0
75417							STP	\$0	\$0			500	\$0
75418							STP _	\$0	\$(\$0		,500
					CUMA	AADV TOTA	. OF BURL	\$1,500 IC TRANSIT, F	\$1,500				,500
DUDUCT	DANCIT	ELEV EU	NDC DUDAL	O LIDDAN	SUMIN	IART IUIA	L OF PUBL	IC TRANSII, F	LEX FUNDS,	ELVERLY &	DISABLEL	SUBPRUGI	RAM \$7,5
			NDS, RURAL					.	_	_	••	•	•
75814	142.00	FTA - Public	Transit - Section	5311 Rural / 5307	Urban		STP	\$5,000	\$(\$0	\$ 0	\$ 0
75815							STP	\$0	\$5,000		\$0	\$0 \$0	\$0 \$0
75816 75847							STP	\$0	\$0			\$0	\$0 \$0
75817 75818							STP STP	\$0 \$0	\$(,000 ©0 ©E	\$0 .000
75818							215	\$0	\$(\$0		,000
								\$5,000	\$5,00	- ,-	, ,	, ,	5,000
						SUMMARY	TOTAL OF	PUBLIC TRAN	ISIT, FLEX FU	JNDS, RURA	L & URBAN	SUBPROG	RAM \$25,0

HIGHWAYS - SCENARIO C
All amounts are in thousands (\$000)

			Dist	rict L	ocation										
ItemNo/TRACS	Route	ВМР	CO Reso	urce T	Type of Work		Length	Funding	FY 2014	FY 2015	FY 2016	FY 2017	FY 20	18 St	ımmary
SYSTEM	I PRESEF	RVAT	ION												
♦ ROADSID	E FACILITIE	S, RES	T AREA I	REHAI	BILITATION										
73414 73415 73416 73417	151.00 Em	ergency l	Repairs					FA FA FA	\$500 \$0 \$0 \$0	\$ \$50 \$	0 0 \$5 0		\$0 \$0 \$0 \$500	\$0 \$0 \$0 \$0	
73418								FA _	\$0 \$500	\$50	0 \$4	\$0 500	\$0 \$500	\$500 \$500	
-						SU	IMMARY TOT	AL OF ROA	ADSIDE FACIL					F	\$2,500
♦ ROADSID	E FACILITIE	S. RES	T AREA I	PRESE	ERVATION					-, -					, , ,
79116 79117 79118	153.00 Res							FA FA FA	\$0 \$0 \$0	\$ \$ \$		335 \$0 \$ ⁷ \$0	\$0 1,500 \$0	\$0 \$0 \$300	
									\$0		- ,		1,500	\$300	
							UMMARY TO	TAL OF RO	ADSIDE FACI	LITIES, REST	TAREA PRE	SERVATIO	N SUBPR	OGRAM	\$2,63
·					HOUSE & RP	<u>PMS</u>									
71314 71315 71316 71317 71318	161.00 Sig	nal Ware	house & RPI	Иs				STATE STATE STATE STATE STATE	\$3,300 \$0 \$0 \$0 \$0	\$	0 0 \$3,3		\$0 \$0 \$0 3,300 \$0	\$0 \$0 \$0 \$0 \$3,300	
									\$3,300	\$3,30			3,300	\$3,300	
						SUMMA	RY TOTAL O	F OPERAT	IONAL FACILI	TIES, SIGNA	L WAREHOU	ISE & RPM	S SUBPR	OGRAM	\$16,500
♦ <u>OPERATIO</u>	ONAL FACIL	<u>LITIES,</u>	PORT OF	ENT	?Y										
74314 74315 74316 74317 74318	162.00 Op	erational	Support / Ca	pital Pui	rchases			FA FA FA FA	\$1,500 \$0 \$0 \$0 \$0 \$1,500	\$	0 0 \$2,0 0 0	\$0 \$2 \$0	\$0 \$0 \$0 2,000 \$0	\$0 \$0 \$0 \$0 \$2,000	
							SUMM	ARY TOTA	L OF OPERAT						\$9.500
♦ OPERATIO	ONAL FACII	ITIES.	COORDII	NATE	D BORDER IN	IFRASTRUCT					,				7-,300
79614 79615 79616 79617	162.02 Cod	ordinated	Border Infra	structure	9			FA FA FA	\$9,225 \$0 \$0 \$0	\$	0 0 \$1,5 0	\$0 \$	\$0 \$0 \$0 1,500	\$0 \$0 \$0 \$0	
79618	CO	LLECTIC	N OF OVER	WEIGH	T FEES AT POE			FA _	\$0 \$9,225	\$ \$1,50	0 0 \$1,5	\$0 500 \$°	\$0 1 ,500	\$1,500 \$1,500	
					SIIM	MARY TOTAL OF	OPERATION	IAL FACILI							\$15,225

HIGHWAYS - SCENARIO C
All amounts are in thousands (\$000)

ItemNo/TRACS	Route	e BMP CO	District Resource	Location Type of Work	Length	Funding	FY 2014	FY 2015	FY 2016	FY 20	17 FY	2018 Si	ummary		
SYSTEM	SYSTEM PRESERVATION ♦ OPERATIONAL FACILITIES, SIGN REHABILITATION														
♦ <u>OPERATIO</u>	NAL FA	<u>CILITIES, SIGI</u>	N REHAB	<u>ILITATION</u>											
78314	164.00	Sign Rehabilitation	1			FA	\$350		\$0	\$0	\$0	\$0			
78316		•				FA	\$0		\$0	\$100	\$0	\$0			
78317						FA	\$0		\$0	\$0	\$50	\$0			
78318						FA	\$0		\$0	\$0	\$0	\$500			
							\$350		\$0	\$100	\$50	\$500			
			•		SUMMARY T	OTAL OF O	PERATIONAL	FACILITIE	S, SIGN REF	HABILITAT	TION SUBI	PROGRAM	\$1,000		
			SUMMAI	RY TOTAL OF OPERATIONAL F	ACILITIES SUBP	ROGRAMS	\$60,475	\$100,7	732 \$98	8,974 \$	197,537	\$249,760	\$707,478		

						,						
emNo/TRACS	Route	ВМР	District CO Resource	Location Type of Work	Length	Funding	FY 2014	FY 2015	FY 2016	FY 2017	FY 2018	Summary
SYSTEM	MANAG	EME	NT									
♦ DEVELOP	MENT SUP	PORT, I	DESIGN SUP	PPORT								
76514	211.00 Re	source Aç	ency Supplemer	ntal Support		FA	\$500	\$0	0	\$0	\$0	\$0
76515			,			FA	\$0	\$500		\$0	\$0	\$0
76516						FA	\$0	\$0		500	\$0	\$0
76517 76518						FA FA	\$0 \$0	\$(\$(\$0 \$0	\$500 \$0 \$	\$0 \$500
70510						-	\$500	\$50	•			\$500 \$500
					SUMM	ARY TOTAL	OF DEVELOP	MENT SUPP	ORT, DESIGI	N SUPPOR	SUBPROGE	RAM \$2,
▶ DEVELOPI	MENT SUP	PORT, I	NGINEERIN	IG - STATEWIDE								
70014	211.01 Co	nstruction	Preparation: Te	chnical Engineering Grou	р	FA	\$5,764	\$0		\$0	\$0	\$0
70015						FA	\$0	\$4,240		\$0	\$ 0	\$0
70016						FA	\$0	\$0	- + , -		\$0	\$0
70017 70018						FA FA	\$0 \$0	\$(\$(\$0 \$5 \$0	,000	\$ 0
70016						FA _	\$5,764	\$4,24		* -		,000 2 ,000
					SUMMARY TOTA	L OF DEVE	. ,					,
DEVELOP	MENT SUP	PORT,	JTILITIES SU	JPPORT								
70814	212.00 Uti			ility Relocation (relocation	of utilities with prior	FA	\$1,500	\$0	0	\$0	\$0	\$0
70815	3	,				FA	\$0	\$1,500	0	\$0	\$0	\$0
70816						FA	\$0	\$0		500	\$0	\$0
70817						FA	\$0	\$0			,500	\$0
70818						FA _	\$0	\$0		\$0		<u>,500</u>
							\$1,500	\$1,50			, ,	,500
A DEVELOR	AENT OUD	DODE		AV OUDDODT	SUMMAF	RY TOTAL O	F DEVELOPM	ENT SUPPOR	RT, UTILITIE	S SUPPOR	SUBPROGE	R <i>AM</i> \$7,
				AY SUPPORT			Φο οοο	•	•	00	40	Φ0
71014 71015	213.00 RIQ	jnt-Or-way	/ Acquisition, Ap	praisal & Plans & Titles F	reparation	FA FA	\$6,000 \$0	\$6,000 \$6,000		\$0 \$0	\$0 \$0	\$0 \$0
71013						FA	\$0 \$0	\$0,000			\$0 \$0	\$0 \$0
71017						FA	\$0	\$(,000	\$0
71018						FA	\$0	\$0		\$0		,000
						_	\$6,000	\$6,00	0 \$6,0	000 \$6	,000 \$6	,000
					SUMMARY TO	TAL OF DE	VELOPMENT S	SUPPORT, RI	GHT OF WA	Y SUPPOR	T SUBPROGE	RAM \$30,
▶ <u>DEVELOP</u>	MENT SUP	<u>PORT, I</u>	<u>ENVIRONME</u>	NTAL SUPPORT								
77714	214.00 Su	pport Serv	ices			FA	\$3,000	\$0		\$0	\$0	\$0
77715						FA	\$0	\$2,000		\$0	\$0	\$0
77716						FA	\$0	\$0			\$0 \$500	\$0 \$0
77717 77719						FA FA	\$0 \$0	\$(\$(\$0 \$0	\$500 \$0 \$	\$0 \$500
77718						FA _	\$3,000	\$2,00		Ŧ -		\$500 \$500
							* < / // // /				<i>\5(1)(1</i>	

emNo/TRACS	Route	BMP (District CO Resource	Location	Length	Funding	FY 2014	FY 2015	FY 2016	FY 2017	FY 2018	Summary
SYSTEM				Type of Work	Lengur	runung	112014	1 1 2013	1 1 2010	1 2017	1 1 2010	Outilitiary
				ER PROTECTION								
79514		orm Water P		ER PROTECTION	<u>!</u>	FA	\$1,000	\$0) \$0	, (50 \$	0
79514 79515	214.00 30	OIIII Walei F	Totection			FA	\$1,000 \$0	\$1,000			50 \$	
79516						FA	\$0	\$() \$	50 \$	
79517						FA	\$0	\$0				-
79518						FA _	\$0 \$1,000	\$1,000			60 \$1,00 00 \$1,00	_
					SUMMARY TOTAL	OF DEVEL						
DEVELOP	MENT SUP	PORT. S	YSTEM MAN	IAGEMENT		<u> </u>		,				
79814		nvironmental				FA	\$250	\$0) \$()	so \$	0
79815	2107 EI	oiontai				FA	\$0	\$250			50 \$	
79816						FA	\$0	\$0			\$0 \$	
79817						FA	\$0	\$0				-
79818						FA .	\$0 \$250	\$0 \$25			60 \$25 60 \$25	_
					SUMMARYT	OTAL OF D	DEVELOPMENT					_
DEVELOP	MENT SUP	PORT PI	LANNING SU	JPPORT	O MINIPART 1	OTAL OF D	DEVELOT MILITY	0011 0111, 1	J TOTEM MINITO	OLINEITI O	ODI NOCIO	<u>Ψ, Ψ, Σ</u>
72914		anning Supp		<u> </u>		SPR	\$16,471	\$0) \$()	so \$	Λ
72915	210.00 11	ariming Cupp				SPR	\$0	\$16,47°			50 \$	
72916						SPR	\$0	\$(50 \$	0
72917						SPR	\$0	\$0				-
72918						SPR	\$0	\$(30 \$16,47	_
					CUMMAD	V TOTAL O	\$16,471 F DEVELOPME	\$16,47				
DEVELOR	MENT CHE	DODT M	ATCH EOD I	FEDERAL FUND		TIOTAL	F DEVELOPINE	NI SUPPUK	I, PLANNING S	SUPPUKI S	UBPRUGRAI	vi \$02,30
77814			ort (State Match		3-STATEWIDE	STATE	\$1,971	\$0) \$(· •	50 \$	0
77815	215.01 Fi	aririirig Supp	ort (State Match)		STATE	\$0	\$1,97			50 \$	
77816						STATE	\$0	\$1,57			50 \$	
77817						STATE	\$0	\$0				
77818						STATE	\$0	\$0			50 \$1,97	_
							\$1,971	\$1,97			. ,	
					MARY TOTAL OF DEVELOP	MENT SUP	PORT, MATCH	FOR FEDER	AL FUNDS -ST	ATEWIDE S	UBPROGRAI	W \$9,8
				FICE - TRAINING	<u> </u>							
73014	221.00 Su	apportive Ser	rvices Programs			DBE	\$320	\$(\$0 \$	
73015						DBE DBE	\$0 \$0	\$320			SO \$	
73016 73017						DBE	\$0 \$0	\$(\$(. , , , ,		50 \$ 20 \$	-
73018						DBE	\$0 \$0	\$(50 \$32	-
						-	\$320	\$32	0 \$320			
					SUMMARY TOTAL	OF OPERA	TING SUPPOR	T, CIVIL RIGI	HTS OFFICE - 1	TRAINING S	UBPROGRAI	W \$1,60

SYSTEM MANAGEMENT	nNo/TRACS	Route	e BMP	District CO Resource	Location Type of Work		Length Fundi	ng FY 2014	FY 2015	FY 2016 F	Y 2017	FY 2018	Summary
Part Part					.,,,,,,,,,,,,,,,,,,,,,,,,,,,,,,,,,,,,,,				20.0	20.0			- Cummany
Page					ECHNICAL - ST	ATEWIDE							
SUMMARY TOTAL OF OPERATING SUPPORT, TRAINING, ITD TECHNICAL - STATEWIDE SUBPROGRAM 1	76814 76815 76816 76817				<u> </u>	<u>==</u>	STATE STATE STATE	\$0 \$0 \$0 \$0	\$60 \$ \$ \$	0 \$0 0 \$600 0 \$0 0 \$0	\$ \$ \$60 \$	0 \$ 0 \$ 0 \$60	50 50 00
						SUMMARY TOT	AL OF OPERATING	,		. ,	, , ,		
STP \$28.0	OPERATI	NG SUPPO	ORT. TRA	AINING. NHI -	STATEWIDE								+0,0
OPERATING SUPPORT, PUBLIC INVOLVEMENT SUPPORT	76714 76715 76716 76717						STP STP STP	\$0 \$0 \$0 \$0	\$28 \$ \$ \$	6 \$0 0 \$286 0 \$0 0 \$0	\$ \$ \$28 \$	0 \$ 0 \$ 6 \$ 0 \$28	50 50 50 <u>86</u>
FA						su	MMARY TOTAL OI	,	r -		r -		
FA	OPERATI	NG SUPPO	ORT, PU	BLIC INVOLV	MENT SUPPOI				<u> </u>	<u> </u>			_
SUMMARY TOTAL OF OPERATING SUPPORT, PUBLIC INVOLVEMENT SUPPORT SUBPROGRAM SPENATING SUPPORT, PRIVATIZATION SUPPORT SUBPROGRAM STATE \$1,000 \$0 \$0 \$0 \$0 \$0 \$0 \$0	73115 73116 73117	224.00 F	Public Inforr	mation			FA FA FA	\$0 \$0 \$0 \$0	\$4,00 \$ \$ \$	0 \$0 0 \$2,000 0 \$0 0 \$0	\$ \$ \$2,00 \$	0 \$ 0 \$ 0 \$2,00	60 60 60
74514 225.00 Alternative Funding / Public Private Partnerships (P3) STATE \$1,000 \$0 \$0 \$0 \$0 \$0 \$0 \$0						SUMMA	RY TOTAL OF OPE	. ,					
T4515 STATE \$0 \$1,000 \$0 \$0 \$0 \$0 \$0 \$0 \$0 \$0 \$0 \$0 \$0 \$0	OPERATI	NG SUPPO	ORT, PRI	VATIZATION	SUPPORT								
OPERATING SUPPORT, RISK MANAGEMENT INDEMNIFICATION FA \$2,500 \$0 \$0 \$0 \$0 \$0 \$0 \$0	74515 74516 74517	225.00 <i>A</i>	Alternative F	Funding / Public P	ivate Partnerships (f	P3)	STATE STATE STATE	\$0 \$0 \$0 \$0	\$1,00 \$ \$ \$	0 \$0 0 \$1,000 0 \$0 0 \$0	\$ \$ \$1,00 \$	0 \$ 0 \$ 0 \$ 0 \$1,00	00 60 60
75214 227.00 Risk Management Indemnification FA \$2,500 \$0 \$0 \$0 75215 FA \$0 \$2,500 \$0 \$0 \$0 75216 FA \$0 \$0 \$2,500 \$0 \$0 75217 FA \$0 \$0 \$0 \$2,500 \$0 \$0 75218 FA \$0 \$0 \$0 \$0 \$2,500						;	SUMMARY TOTAL	OF OPERATING S	SUPPORT, PR	IVATIZATION S	UPPORT S	UBPROGRA	M \$5,00
75215 FA \$0 \$2,500 \$0 \$0 75216 FA \$0 \$0 \$2,500 \$0 \$0 75217 FA \$0 \$0 \$0 \$2,500 \$0 \$0 \$0 \$0 \$0 \$0 \$0 \$0 \$0 \$0 \$0 \$0 \$0 \$2,500	OPERATI	NG SUPPO	ORT, RIS	K MANAGEM	ENT INDEMNIF	ICATION							
	75215 75216 75217	227.00 F	Risk Manag	ement Indemnifica	tion	_	FA FA FA	\$0 \$0 \$0 \$0	\$2,50 \$ \$ \$	0 \$0 0 \$2,500 0 \$0 0 \$0	\$ \$ \$2,50 \$	0 \$ 0 \$ 0 \$ 0 \$2,50	60 60 60
SUMMARY TOTAL OF OPERATING SUPPORT, RISK MANAGEMENT INDEMNIFICATION SUBPROGRAM \$						0.0000000000000000000000000000000000000	TAL OF ODER 17	· · · · ·		. ,			

emNo/TRACS	Route	BMP	District CO Resource	Location Type of Work		Length	Funding	FY 2014	FY 2015	FY 2016	FY 2017	FY 2018	Summa	ry
SYSTEM	MANAG	EMEN		, , , , , , , , , , , , , , , , , , ,		<u> </u>								
				AND OUTSIDE	SERVICES									
75714 75715 75716 75717 75718			& Outside Service				STATE STATE STATE STATE STATE	\$200 \$0 \$0 \$0 \$0 \$0	\$ \$20 \$ \$ \$ \$)) \$)	\$0	•	\$0 \$0 \$0 \$0 \$200 \$200	
					SUMMARY TOTA	L OF OPER	ATING SUF	PPORT, PROFI	ESSIONAL A	ND OUTSID			RAM \$	\$1,00
OPERATIN	IG SUPPOR	RT, PAR	TNERING SU	JPPORT .										
75514 75515 75516 75517 75518	229.00 Pa	rtnering Su	upport				FA FA FA FA	\$200 \$0 \$0 \$0 \$0 \$0	\$0 \$20 \$ \$ \$ \$)) \$)	\$0	•	\$0 \$0 \$0 \$0 \$200 \$200	
						SUMMARY	TOTAL OF	OPERATING	SUPPORT, I	PARTNERIN			RAM \$	31,00
PROGRAM	I OPERATI	NG CON	ITINGENCIES	S, GENERAL C	ONTINGENCY									
70714 70715 70716 70717 70718	232.00 Sta	atewide En	gineering Develo	pment			FA FA FA FA	\$2,000 \$0 \$0 \$0 \$0 \$0	\$1,000 \$2,000 \$1 \$1,000)) \$2,)	\$0		\$0 \$0 \$0 \$0 ,000	
					SUMMARY TOTAL	OF PROGRA	M OPERA						RAM \$1	0,00
PROGRAM	I OPERATI	NG CON	ITINGENCIES	S, EMERGENC	PROJECTS									
72114 72115 72116 72117 72118	233.00 Em	nergency F	rojects				FA FA FA FA	\$1,100 \$0 \$0 \$0 \$0 \$1,100	\$1,100 \$1,100 \$1 \$1,100))))) 0 \$1,	\$0 100 \$1	,100 \$1	\$0 \$0 \$0 \$0 ,100 ,100	
					SUMMARY TOTAL	OF PROGR	AM OPERA	TING CONTIN	GENCIES, E	MERGENC	PROJECTS	SUBPROG	RAM \$	5,50
				S, CONSTRUC	<u>ION</u>									
72314 72315 72316 72317 72318	234.00 Pro	ogram Cos	t Adjustments				FA FA FA FA	\$5,000 \$0 \$0 \$0 \$0	\$6,000 \$5,000 \$6 \$6)) \$5,)	\$0		\$0 \$0 \$0 \$0 \$0 ,000	
								\$5,000	\$5,00		000 \$5 ISTRUCTIOI	<u> </u>	,000	25,00

				District	Location										
ItemNo/TRACS	Rout	te BMP	CO	Resource	Type of Work		Length	Funding	FY 2014	FY 2015	FY 2016	FY 2	.017 FY	2018 S	ummary
SYSTEM	MANA	AGEME	NT												
♦ PROGRAM	OPERA	TING CC	NTIN	IGENCIE:	S, FEDERAL T	TAX EVASION PRO	OGRAM (
78514	236.00	Dyed Fuel E	Enforce	ement				STP	\$375		\$0	\$0	\$0	\$0	
78515								STP	\$0	\$37	75	\$0	\$0	\$0	
78516								STP	\$0	(\$0	\$375	\$0	\$0	
78517								STP	\$0	(\$0	\$0	\$375	\$0	
78518								STP _	\$0	9	\$0	\$0	\$0	\$375	
								_	\$375	\$3	75	\$375	\$375	\$375	
	•	•		•	SUMMAR	RY TOTAL OF PROGR	AM OPERA	ATING CON	ITINGENCIES,	FEDERAL 7	TAX EVASIO	ON PROG	GRAM SUBI	PROGRAM	\$1,875
		SUMN	IARY	TOTAL OF I	PROGRAM OPER	ATING CONTINGENC	ES SUBPR	ROGRAMS	\$54,037	\$51,5	13 \$5	1,273	\$48,773	\$45,773	\$251,369



mNo/TRACS	District Route BMP CO Resource		Length	Funding	FY 2014	FY 2015	FY 2016	FY 2017	FY 2018	Summary
CVCTEM	IMPROVEMENTS	,,,,,,,,,,,,,,,,,,,,,,,,,,,,,,,,,,,,,,,	- 3							
		FIMEDOVEMENTO DIO	TOLOT MINOD DO	0 15050						
	APACITY/OPERATIONAL SPOT		IRICI MINOR PR							
73314	311.00 Design & Construct District N	Minor Projects		FA	\$6,600	\$0			\$0 \$	
73315 73316				FA FA	\$0 \$0	\$673 \$0			\$0 \$ \$0 \$	
73317				FA	\$0 \$0	\$(\$(
73318	Design & Construct Minor Pr	roiects		FA	\$0	\$0			\$0 \$20,00	
	3	.,		_	\$6,600	\$673				
		SUMMARY TOTAL OF MINO	R CAPACITY/OPERA	TIONAL SP	OT IMPROVEM	IENTS, DISTI	RICT MINOR P	ROJECTS S	SUBPROGRAI	VI \$67,2
MINOR CA	APACITY/OPERATIONAL SPOT	ΓIMPROVEMENTS, TRA	FFIC SIGNALS							
71214	312.00 Traffic Signals			FA	\$2,100	\$0			\$0 \$	0
71215	ŭ			FA	\$0	\$2,100			\$0 \$	0
71216				FA	\$0	\$0			\$0 \$	
71217				FA _	\$0	\$0	. ,		\$0 \$	
					\$2,100	\$2,100) \$6	0 ;	\$O \$	0
		SUMMARY TOTAL	OF MINOR CAPACIT	TY/OPERAT	IONAL SPOT I	MPROVEMEI	NTS, TRAFFIC	SIGNALS S	SUBPROGRAI	W \$4,2
ROADSIDI	E FACILITIES IMPROVEMENTS	S, STATE PARKS ROAD	<u>s</u>							
78414	321.00 State Parks Program			STATE	\$1,000	\$0	\$	0 :	\$0 \$	0
78415	•			STATE	\$0	\$1,500	\$(0 ;	\$0 \$	0
78416				STATE	\$0	\$0			\$0 \$	
78417				STATE	\$0	\$0				-
78418				STATE _	\$0	\$0			\$0 \$2,50	
					\$1,000	\$1,500		. ,	. ,	
			MARY TOTAL OF RO		CILITIES IMPR	ROVEMENTS,	STATE PARK	S ROADS S	SUBPROGRAI	VI \$9,5
	E FACILITIES IMPROVEMENTS	<u>S, TRANSPORTATION A</u>	LTERNATIVES <	: <u>5k</u>						
71614	325.01 Projects of Opportunity			TA	\$1,046	\$0			\$0 \$	
71615				TA	\$0	\$1,046			\$0 \$	
71616				TA	\$0	\$0			\$0 \$	
71617				TA TA	\$0 \$0	\$0 \$0		- + ,-		
71618				- IA	+ -				\$0 \$1,04	_
		SUMMARY TOTAL OF	DOADSIDE FACILITI	EC IMPROVI	\$1,046	\$1,046				
- BOADSIDI	E FACILITIES IMPROVEMENTS				EINENTS, TRAI	VSPORTATIO	JN ALIEKNAI	IVES < 5K S	OUDPROGRAI	VI 45,2.
·		O, TRANSFORTATION F	LILINIA IIVES S		\$6 54	ው	.	0 '	ተດ	0
75014 75015	325.01 Projects of Opportunity			TA TA	\$651	\$0 \$651			\$0 \$ \$0 \$	
75015 75016				TA	\$0 \$0	\$651 \$0			\$0 \$	
75016 75017				TA	\$0 \$0	\$(\$(
75017 75018				TA	\$0 \$0	\$0			\$0 \$65	-
				-	\$651	\$651				
		SUMMARY TOTAL OF	DOADCIDE FACILITI	EC IMPROVI	F	,	F	, ,	F	

HIGHWAYS - SCENARIO C
All amounts are in thousands (\$000)

ItemNo/TRACS	Rout	ite	ВМР	СО	District Resource	Location Type of Work	Length	Funding	FY 2014	FY 2015	FY 2016 F	Y 2017 F	Y 2018 S	Summary
SYSTEM	IMPR	OV	EME	NTS	5		<u> </u>							,
						ENHANCEMENT PRO	JECTS - STATE	VIDE						
75314	325.02							TA	\$7,460	\$0	\$0	\$0	\$0	
7531 4 75315	020.02	00113	detion	/ DC31	911			TA	\$0	\$7,460		\$0	\$0	
75316								TA	\$0	\$(\$0	\$0	
75317								TA	\$0	\$0	\$0	\$7,460	\$0	
75318								TA	\$0	\$0) \$0	\$0	\$7,460	
									\$7,460	\$7,460	9 \$7,460	\$7,460	\$7,460	
						SUMMARY TOTAL OF R	ROADSIDE FACILITIES	S IMPROVEI	MENTS, ENHA	NCEMENT P	ROJECTS - STA	TEWIDE SUE	BPROGRAM	\$37,300
♦ ROADSID	E FACILI	ITIES	IMPR	ROVE	MENTS,	RECREATIONAL TRA	AILS PROGRAM -	STATE P	ARK MATC	<u>:H</u>				
78614	326.01	Recre	eational	Trails	Program -	State Park Match		GVT	\$88	 \$0	\$0	\$0	\$0	
78615					3			GVT	\$0	\$88		\$0	\$0	
78616								GVT	\$0	\$0	\$88	\$0	\$0	
78617								GVT	\$0	\$0		\$88	\$0	
78618								GVT _	\$0	\$0		\$0	\$88	
									\$88	\$88	s \$88	\$88	\$88	
				SUI	MMARY TO	TAL OF ROADSIDE FACILI	TIES IMPROVEMENT	S, RECREAT	TIONAL TRAIL	S PROGRAM	I - STATE PARK	MATCH SUE	BPROGRAM	\$440
♦ MAJOR C	APACITY	Y/OP	ERATI	IONA	L SPOT	IMPROVEMENTS, RO	ADSIDE IMPROV	EMENTS						
79714	336.00	Cattle	e Guard,	, Mino	r Drainage,	Fencing		FA	\$200	\$0	\$0	\$0	\$0	
79715						· ·		FA	\$0	\$200	\$0	\$0	\$0	
79716								FA	\$0	\$0		\$0	\$0	
79717								FA _	\$0	\$0		\$0	\$0	
									\$200	\$200	0 \$0	\$0	\$0	
					5	SUMMARY TOTAL OF MAJO	OR CAPACITY/OPERA	TIONAL SP	OT IMPROVE	MENTS, ROA	DSIDE IMPROV	EMENTS SUE	BPROGRAM	\$400
	SUMMARY	TOTA	AL OF N	<i>NAJOF</i>	R CAPACIT	Y/OPERATIONAL SPOT IM	PROVEMENTS SUBP	ROGRAMS	\$19,145	\$13,718	§ \$31,245	\$31,745	\$31,745	\$127,598
							GRAND SUBPROGRA	M TOTALS	\$133,657	\$165,963	3 \$181,492	\$278,055	\$327,278	\$1,086,445

HIGHWAYS - SCENARIO C
All amounts are in thousands (\$000)