

Public Meeting Summary

Revised July 2023

### Public Involvement Executive Summary

As part of ADOTs 2050 Long-Range Transportation Plan (LRTP) update, ADOT and the LRTP consultant team conducted significant public and key stakeholder outreach to seek input on the plan development and transportation priorities.

### **Outreach Conducted**

The following outreach activities occurred from October 2022 through March 31, 2023.

- An online survey in English and Spanish using the MetroQuest platform, conducted from October 24, 2022 to January 4, 2023. The survey was linked on the plan website.
- A series of in-person and virtual public meetings throughout the state from Feb. 28 March 31, 2023. In-person meetings were held in Phoenix, Flagstaff and Tucson. Virtual
  meetings included an online Zoom meeting, a Telephone Town Hall (targeted to those
  without high speed Internet or digital device access) and a self-guided, virtual meeting
  room on the study website. Meetings included Spanish interpretation.
- Key Stakeholder Outreach: The LRTP team conducted a key stakeholder survey to Councils of Government (COGs) / Metropolitan Planning Organizations (MPOs), tribes, other state agencies, community/industry organizations and other key stakeholders to seek input on their desires and concerns related to the LRTP update, as well as how they would like to be involved. The ADOT LRTP project team conducted 18 individual meetings with representatives from tribes, COGs/MPOs and other key stakeholders to seek their input during the plan development.
- Long-Range Transportation Plan website: A comprehensive website (<u>adot2050plan.com</u>)
  was launched in October 2022 and remains active through the LRTP update. The website
  includes information about the Plan, how to participate, a virtual meeting room and ways
  to provide input.
- **Commenting opportunities:** Multiple options for commenting on the Plan were provided including: the online survey, public meetings, email, phone and mail.
- Notification: ADOT used numerous methods to notify the public of opportunities to
  engage in the LRTP update including: digital and print ads, GovDelivery email alerts, news
  releases, social media, the website, newsletters and providing information to key
  stakeholders to share with their constituencies. Notices and materials were provided in
  English and Spanish.

### **Participation Results**

- **7,862 online survey** responses.
- **693 attendees** at public meetings.
- 1,145 comments received (588 survey comments, 152 LRTP virtual meeting room/website comments, 126 virtual public meeting comments, 64 in-person public

- meeting comments, 44 email comments, 41 telephone town hall questions, 41 website comments, 1 phone comment and 1 mailed comment)
- **15,339 website views**, with approximately 12,000 unique users.

### What We Heard

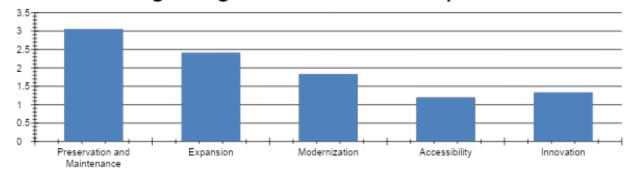
### Common themes expressed by the public included:

- The importance of maintaining existing ADOT roads and infrastructure. System preservation and maintenance was consistently mentioned as one of the highest priorities. Pavement maintenance and repairs were the most commonly mentioned, followed by litter clean up.
- Prioritizing projects that increase capacity on existing highways to address congestion
  or developing new highway corridors to address growth. While LRTP educational
  materials emphasized that the plan isn't project specific but identifies overall priorities,
  many Arizonans requested specific projects for their communities.
- Improving pedestrian and bicycle facilities and safety on state highways.
- Expanding transit to provide multimodal transportation options.
- The need for improving highways outside Maricopa County, with a perception there is a lack of equity for improvements in rural areas.
- The importance of extending the transportation tax in Maricopa County to help fund improvements.

### **Survey Highlights**

Survey participants were asked how they would allocate transportation spending among several budget categories, using a 10-point scale. The chart below shows how the public would allocate funding each category, with preservation and maintenance (~30%) and expansion (~24%) the highest priorities, followed by modernization, innovation and accessibility.

### Average Budget Allocation of All Respondents



### Introduction

The Arizona Department of Transportation (ADOT) Multimodal Planning Division (MPD) is developing the Long Range Transportation Plan (LRTP) - ADOT's principal operating document that links long-range visioning with cost-constrained investment planning and programming. The LRTP establishes a policy framework for ADOT over the next twenty-five years.

### Public Meetings

### Purpose

The project team held a series of public meetings and a 30-day comment period between February 28, 2023 – March 31, 2023, to provide the opportunity for the public to learn more about the Plan and give feedback before the draft Long Range Transportation Plan is finalized. The public meetings included information about the project background and timeline, and discussion of the vision, goals, needs, revenue and budget forecast for the draft LRTP. Public feedback was collected to inform the draft Long Range Transportation Plan, with a special focus on the needs and revenue portion.

Public meetings were held in-person at three locations (North, Central and South) across the state to maximize statewide participation. A virtual meeting was also held and advertised statewide, and a telephone town hall was promoted as an option for those with limited access to the internet, especially in rural areas. Finally, a virtual meeting room was provided on the website to give participants an easy way to access the meeting information if they were unable to attend the in-person, virtual or telephone town hall meetings. Question and answer sessions were conducted during or after all meetings to promote public engagement and encourage feedback.



Image 1 - A member of the public at the South Region Public Meeting

### Format

### In-Person Public Meetings

The in-person public meetings began with an open-house with display boards on key components of the upcoming presentation, as seen in Appendix A. A formal presentation described the vision, goals, needs, revenue and budget forecast as well as public involvement and the results of a previous online survey (Appendix H).

After the presentation concluded, the speakers were available to answer questions and take comments. Participants were also invited to complete the comment card and the optional ADOT Self-ID survey to determine race demographics.

### Central Region Meeting

The Central Region Meeting was held on February 28, 2023, at GateWay Community College in Phoenix. Approximately 17 people attended the meeting and left 18 comments (verbal and written.)



Image 2 - Central Region Open House




Image 2 - Central Region attendee fills out a comment form



Image 4 - Central Region Public Meeting Presentation

### South Region Public Meeting

The South Region public meeting was held on Thursday, March 2, 2023, at the Donna R. Liggins Recreation Center in Tucson, AZ. Approximately 36 members of the public attended the meeting and 27 left comment cards or asked questions.



Image 3 - South Region Public Meeting Open House



Image 4 - South Region Public Meeting Open House



Image 5 - South Region Public Meeting Presentation

### North Region Public Meeting

The North Region public meeting was held on Wednesday, March 8, 2023, at the Flagstaff Aquaplex Center. Approximately 19 participants attended the meeting and provided 19 comments (verbal and written.)



Image 6 - North Region Public Meeting Open House

### Virtual Meeting

The virtual meeting was advertised with the in-person public meetings and consisted of a presentation and Q&A session at the end of the presentation. Approximately 307 attendees joined. The meeting was held simultaneously in English and in Spanish and included a call-in option for telephone users. A recording of the virtual meeting was made available in English and Spanish in the virtual meeting room after the presentation for those that were unable to participate. Approximately 126 comments were gathered via the Q&A function during the meeting.

### Telephone Town Hall

The Telephone Town Hall was an audio-only telephone meeting and was advertised along with the other meeting options. Participants were given the option to sign up early to be called immediately prior to the meeting; the majority of participants joined by accepting marketing calls to mobile and landline numbers outside of the major cities of Flagstaff, Phoenix and Tucson. If dialed numbers were not picked up or declined, the telephone town hall coordinator automatically left a voicemail in the potential participant's voicemail. If the caller opted to join the event, they were placed into the conference and given the opportunity to make a verbal comment or leave a voicemail comment. The project voicemail hotline was also provided to those who wanted to leave a comment after the event.

During the course of the telephone town hall, 41 attendees requested to speak and were approved through the screening process. Six questions were answered live on-air and 35 additional attendees submitted questions. An additional 11 participants joined the speaker queue but were removed from the queue due to non-responsive or abusive answers.

Description	Contacts
Accepted calls (call recipients who listened to the prompt and joined the	8,455
telephone town hall)	
Declined calls (call recipients who hung up after hearing the call prompt)	3,891
Voicemails (call recipients who did not answer the phone and instead received	14,997
a recorded voicemail prompt)	
Accepted calls - 1 minute+ (call recipients who listened for at least 1 minute)	7,144
Accepted calls - 5 minute+ (call recipients who listened for at least 5 minutes)	1,686
Accepted calls - 15 minute+ (call recipients who listened for at least 5 minutes)	260

Table 2 - Telephone Town Hall Responses

The telephone town hall was provided in both English and Spanish. The event script has been added to this report as Appendix B.

### Virtual Meeting Room

The virtual meeting room was hosted on the adot2050plan.com website and advertised via ADOT email blasts during the comment period. The virtual meeting room provided all materials in English, Spanish and accessible formats. It also featured an online form for comments. Additional comments were collected via the website through the general comment section. After the virtual meeting was conducted, a recording of the presentation was uploaded to the virtual room in English and Spanish.



Image 7 - Virtual Public Meeting Room Screenshot

### Notification

The public meetings were advertised in a variety of ways, including messaging on the project webpage, ADOT social media channels, email notifications and custom advertisements to tribal partners and other key stakeholders. Additional methods included:

- Printed ads in the Arizona Republic, Arizona Daily Star, Arizona Daily Sun and La Voz (see Appendix C for relevant tear sheets of the printed ads.)
- Geo-tracked digital advertising on Tucson.com
- Geo-tracked digital advertising on the Arizona Daily Sun website at <a href="https://azdailysun.com/">https://azdailysun.com/</a>

### Printed Ads and Digital Advertising

A printed ad describing the upcoming public meeting opportunities was distributed in various newspapers throughout the state. A Spanish ad was also listed in La Voz/TV Y mas, a prominent Spanish-language publication. A full list of publications and dates are provided below. Public meeting ad affidavits of publication are provided in Appendix C. Additional digital advertising was displayed on Tucson.com and AZDailySun.com. The web banners are available for review in Appendix D.

Publication	Arizona Republic	La Voz/TV Y	Arizona Daily Star	Arizona Daily Sun
		Mas		
Digital Metric	None	None	33,333 impressions	114 link clicks
Print Dates	2/8/2023	2/10/23	2/8/2023	2/15/2023
Digital Dates	N/A	N/A	2/8/2023 – 2/20/2023	2/15/2023

Table 1 - Advertisements Information

### Email Messages via GovDelivery

The table below lists email messages that were sent out by the ADOT Communications team via email to an established email list for the LRTP plan and other ADOT subscriber groups.

Email Message Title	Date	Recipient Pool	Open Rate	Unique Clicks
ADOT to host public meeting Feb. 28 in Phoenix for the 2050 Long Range Transportation Plan	2/17/2023	11,907	39%	4,241
ADOT News: Feb 28 meeting to focus on Arizona Long Range Transportation Plan	2/22/2023	43,149	35%	755
Reminder: ADOT to host in-person public meeting tomorrow, Feb. 28 in Phoenix to receive input on the 2050 Long Range Transportation Plan	2/27/2023	11,883	35%	304
Public meeting March 2 in Tucson on the 2050 Long Range Transportation Plan	2/28/2023	25,002	34%	443
ADOT to host in-person public meeting March 8 in Flagstaff to receive input on the 2050 Long Range Transportation Plan	3/1/2023	15,532	33%	236
Reminder: ADOT to host in-person public meeting today, March 2 in Tucson to receive input on the 2050 Long Range Transportation Plan	3/2/2023	25,011	34%	378
ADOT to host in-person public meeting March 8 in Flagstaff to receive input on the 2050 Long Range Transportation Plan	3/7/2023	15,460	36%	278
ADOT News: ADOT to host virtual meetings about Long Range Transportation Plan	3/7/2023	43,280	36%	558
ADOT to host virtual meeting March 9 on the 2050	3/8/2023	81,926	40%	1,522

Long Range Transportation Plan				
ADOT to host Telephone Town Hall March 22 on the	3/15/2023	11,804	36%	3,947
2050 Long Range				
Transportation Plan				
Reminder: ADOT to host Telephone Town Hall	3/21/2023	11,800	33%	3,557
tomorrow, March 22 on the 2050 Long Range				
Transportation Plan				
Missed our public meetings? Comments are being	3/23/2023	8,670	32%	277
accepted on the Long Range Transportation Plan				
through March 31				
Long Range Transportation commenting period closes	3/30/2023	8,686	38%	387
tomorrow, March 31				

Table 4 - Email Messages and Metrics

Overall, email notices were sent to a combined 314,110 recipients. The email notices had a median open rate of 35%, which is higher than the typical median open rate seen by other users of the same email platform (21%). The notices also generated 16,883 unique clicks on links within the body of the email, which included the LRTP website, ADOT website or registration pages for the virtual meeting or telephone town hall.

#### Social Media

The project team developed social media posts and verbiage to advertise the public meeting, which ADOT distributed via their Facebook, LinkedIn and Twitter social media channels. Social media posts are listed in Appendix E.

### *Tribal Partner Advertisements*

The public meeting advertisement was reformatted and customized to engage tribal partners, and included information about meetings, driving instructions to the closest in-person meeting and additional commenting options. A copy of the tribal advertisements is included in Appendix F.

#### Earned Media

The LRTP public meetings received media coverage regarding the public meeting in Tucson and virtual meeting room. A list of media clips is included in Appendix M.

### Text Message Notifications

Text messages were sent out as an additional notification for the telephone town hall. Approximately 20,000 cell phones from cities outside of Flagstaff, Phoenix or Tucson were sent a message to ask them to join the priority call list for the telephone town hall, or to provide comments on the LRTP via the website. Participants could also opt-out of being contacted and were not included in the telephone town hall dial out.

### Meeting Materials

The ADOT 2050 Long Range Transportation Plan website was established as a primary communication tool, including project overview and purpose, Frequently Asked Questions and resource center that included completed documents and fact sheets. In-person meeting attendees were provided fact sheets, meeting boards and comment forms in English and Spanish. A virtual meeting room also provided digital copies of the fact sheets, meeting boards, comment forms and

presentation slides for virtual meeting attendees in English and Spanish. The recording of the presentation was also uploaded to the virtual meeting room in English and Spanish and linked to on the website. The fact sheets and comment forms have been included in this document under Appendix G.

#### Website

The ADOT 2050 Long Range Transportation Plan website was established at the beginning of the project and contains general information including an overview and purpose of the plan, how to get involved and submit feedback, Frequently Asked Questions and a resource center. The resource center contained recently completed public documents such as the 2050 Multimodal Needs Analysis, 2050 Baseline and Projected Revenues and 2050 LRTP Vision and Goals. Fact sheets were developed to help summarize these key documents and provided in English and Spanish. User analytics during the public outreach period are provided in Appendix N.

#### Presentation

The presentation (English and Spanish) can be found in Appendix H and covered the following topics:

- Project purpose and timeline
- Project vision and goals
- Project needs and anticipated revenue
- Public involvement overview
- Future opportunities for public input

### Meeting Boards

Meeting boards were created in English and in Spanish for the open house portion of the public meeting. The public were invited to review the boards and ask questions before and after the formal presentation. Copies of the meeting boards are included in Appendix A.

### Fact Sheets

Fact sheets to help summarize the first two working papers (2050 LRTP Vision and Goals and the 2050 LRTP Current Conditions Report) were created in English and in Spanish and provided at the public meeting. They were also added to the website and virtual meeting room. They can be viewed in Appendix G.

### Comment Cards

Online and printed comments were collected via digital and printed comment forms, as well as verbally in question and answer sessions during all five meetings. The public was encouraged to share their ideas and concerns. A virtual comment form, email address, mailing address and phone number were also provided as additional ways to provide comments. Scans of the blank comment form are available in Appendix G.

### Metrics

### Self ID Survey

Participants were encouraged to submit race and ethnicity information in order to ensure thorough participation from a broad spectrum of Arizonans. The below graphs show the response rate of ADOT Self-Id surveys for the public meetings comment period, which is reflective of similar response rates throughout the project.

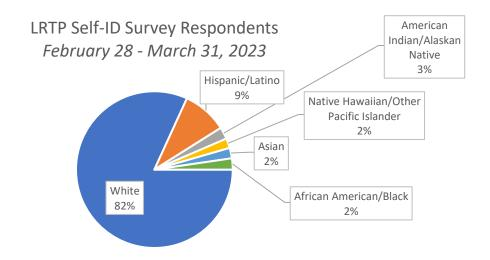


Figure 1 - Self-ID Survey Race and Ethnicity (February 28 – March 31, 2023)

### Meeting Attendance

Meeting	Date	Number of Attendees	Number of Pre- Registrants	Number of Comments Collected	Comments List In:
Central Region	February 28, 2023	17	Not applicable	18	Appendix L
South Region	March 2, 2023	36	Not applicable	27	Appendix L
North Region	March 8, 2023	19	Not applicable	19	Appendix L
Virtual Meeting	March 9, 2023	307	659	126	Appendix K
Telephone Town Hall	March 22, 2023	260	95	41	Appendix K

Table 5 - Meeting Attendance Metrics

Prior registration was not required for the in-person meetings in the Central, South and North regions. Scans of the meeting sign-in sheets are in Appendix I.

For the purposes of the telephone town hall, the Number of the Attendees is defined as callers who accepted the call and listened for 15 minutes or more.

### Feedback

Over 500 public comments were collected throughout the public meeting period via public meetings, the website, emails and social media.

### Virtual Room Comment Form

General themes and trends are included in the table below in order of the most common sentiments received. Participants were given the opportunity to self-identify the area of interest on the comment forms for the public meetings and virtual meeting room.

Area of Interest	Comm	ent Themes
Vision and Goals	1.	Promoting bicycle infrastructure and facilities
	2.	Expanding public transit
	3.	Increased modernization and safety measures
	4.	Maintaining the existing roadways
	5.	Increasing opportunities for electric and autonomous vehicles
	6.	Creating more transportation partnerships between cities
Anticipated Needs	1.	Fixing or maintaining roads in poor condition
	2.	Promoting bicycle infrastructure and facilities
	3.	Expanding public transit, including urban and high-speed rail
	4.	Prioritizing active projects or expediting current projects
	5.	Expanding transportation options throughout the state
	6.	Expanding active roads in rural parts of the state
Anticipated	1.	Extending the transportation tax to help fund road projects
Revenues	2.	Prioritizing active projects or expediting current projects
	3.	Expanding active roads in rural parts of the state
<b>Funding Priorities</b>	1.	Prioritizing active projects or expediting current projects
	2.	Promoting mobility, accessible and reliable transportation
	3.	Promoting bicycle infrastructure and facilities
	4.	Expanding public transit, including urban and high-speed rail
	5.	Expanding transportation options throughout the state
	6.	Fixing or maintaining roads in poor condition
Other	1.	Prioritizing active projects or expediting current projects
	2.	Increased safety measures for highways
	3.	Expanding public transit, including urban and high-speed rail
	4.	Expanding active roads in rural parts of the state
	5.	Reducing noise and environmental impact for trains and highways

Table 6 - Virtual Meeting Room Common Feedback Themes

### Website Comments and Emails

Members of the public had the opportunity to email their comments and questions to the project email address or via the website comment form throughout the comment period. A list of comments and their responses are listed in Appendix K.

### *Public Meeting Comments*

Comments were provided at the public meetings either by physical comment form or verbally. Comments were provided at the virtual meetings either by participants typing into the Q & A field or verbally. A list of comments is provided in Appendix L.

### Appendices

Appendix A—Display Boards	2
Appendix B—Telephone Town Hall Event Script	3
Appendix C—Public Meeting Ad Tear Sheets	12
Appendix D—Web Banners	16
Appendix E—ADOT Social Media Posts	17
Appendix F—Tribal Partner Advertisements	23
Appendix G—Fact Sheets and Comment Forms	45
Fact Sheets	45
Comment Forms	48
Appendix H—Presentation	50
Appendix I—Public Meeting Sign In Sheets	68
Appendix J—Emailed Comments and Responses	69
Appendix K—Public Meeting Comments	120
Virtual Meeting Comments	121
Telephone Town Hall Polling and Questions	123
Virtual Room and Website Comments	124
Appendix L—Additional Public Meeting Comment Scans	169
Appendix M—Earned Media Clips	170
Appendix N—Website Analytics	171

### Appendix A—Display Boards



# Public Meeting Welcome! Please sign in.

5:30 p.m. Open House

6 p.m. Presentation and Q&A

## How to comment:

- Return comment card at tonight's meeting.
- Online: adot2050plan.com
- Email: LRTP@azdot.gov

- Phone: 855.712.8530
- Mail: Attn: ADOT LRTP,
   1655 W. Jackson St., Room 179,
   MD 126F, Phoenix, AZ 85007

Comments accepted through March 31.

# For more info and to sign up for future updates visit:

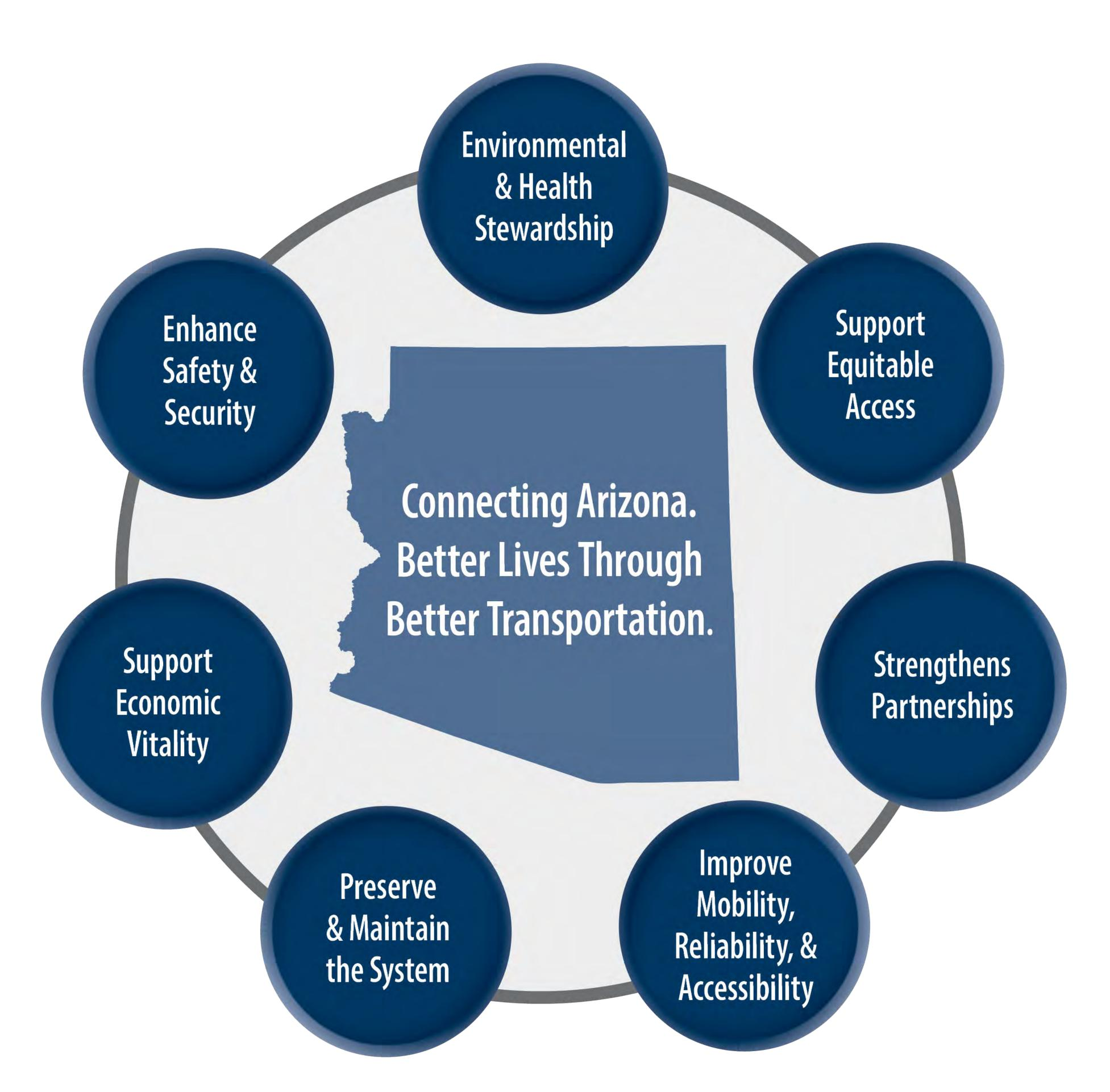
adot2050plan.com



Please see a staff member if you need Spanish interpretation assistance. Consulte a un miembro del personal si necesita asistencia de interpretación en Español.



# Vision & Goals



# Goals

- Preserve and Maintain the System
- Enhance Safety and Security
- Improve Mobility, Reliability, and Accessibility
- Environmental and Health Stewardship
- Support Equitable Access to the State Highway System
- Strengthen Partnerships
- Support Economic Vitality







# Snapshot of the State Transportation System

Arizona's transportation system encompasses:



ADOT-OWNED ROADWAYS
INTERSTATES, FREEWAYS
& PRINCIPAL ARTERIALS

ACCOUNT FOR

ROADWAY

ACCOMMODATE

50% OF VEHICLE
MILES TRAVELED

## AVIATION

PUBLIC-USE AIRPORTS IN AZ

67

OF TOTAL COMMERCIAL AIR TRAVEL . . .

88% PHOENIX SKY HARBOR

70/o TUCSON INTERNATIONAL

5% OTHER AIRPORTS

### BRIDGES

APPROXIMATELY

8,500

BRIDGES

57% ADOT-OWNED

<1%
ARE IN POOR CONDITION

## **FREIGHT**



TRUCKS

PROVIDE APPROXIMATELY

70%

OF TOTAL FREIGHT TRANSPORTED

### TRANSIT



2 URBAN

[PHOENIX & TUCSON]

5 SMALL URBAN SYSTEMS


29 RURAL SYSTEMS

## RAIL

PROVIDES APPROXIMATELY

30% OF TOTAL FREIGHT TRANSPORTED

## PORTS OF ENTRY (POE)



POE ALONG
MEXICO BORDER

\$30B

OF GOODS













State Highway System (SHS)	National Highway System (NHS) Non-NHS Facilities
	State Ports of Entry

Other Facilities

Public transit funding	Aviation infrastructure funding
Statewide planning funding	HSIP, CMAQ, and TA funding
Passenger rail funding	Non-NHS bridge inspections and funding

Transportation Infrastructure			
Municipal County			
Federal	Tri	bal	Private
Phoenix and Tucson Public Transit Systems			
Private Transit Systems Private Rail Facilities			
Public and Private Airports			ederal ts of Entry



Rest Areas/ Truck Parking along SHS

Grand Canyon Airport





# ADOT Stewardship

Needs Source	Total Needs (2026 Dollars in Millions)
Public Transit Funding	\$3,457
Aviation Infrastructure Funding	\$19,968
Passenger Rail Funding	\$17,504
Non-SHS Bridge Inspections and Funding	\$826
Statewide Planning Funding	\$1,748
HSIP, CMAQ, and TA Funding	\$13,147
EV Charging and CRP Funding	\$59
Public At-Grade Highway-Rail Crossings Safety Funding	\$306
Total	\$57,014







# ADOT Infrastructure

	Needs Source	Total Needs (2026 Dollars in Millions)
	Pavement	\$47,118
hway SHS)	Bridge	\$8,842
High Family Sh	Mobility	\$88,062
State Syste	Safety	\$5,892
	Freight	\$4,404
_ O O	State Ports of Entry	\$1,085
Other-acilities	Rest Areas/Truck Parking	\$2,785
	Grand Canyon Airport	\$34
	Total	\$158,223





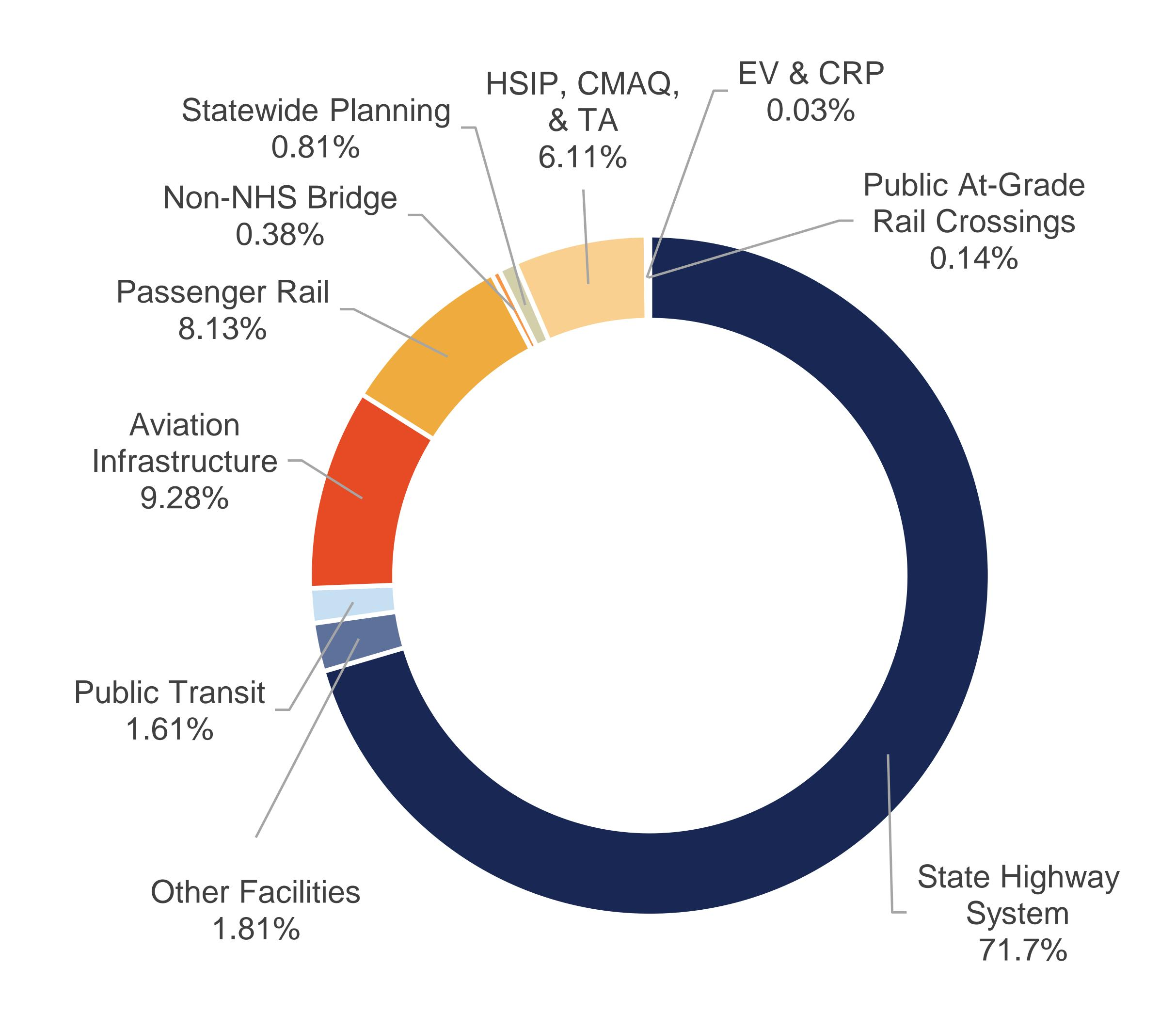


# Multimodal Needs Analysis

# Future Needs (2026-2050)

- ADOT Infrastructure: \$158 Billion
- ADOT Stewardship: \$57 Billion
- Complementary Transportation Systems: Not Included

Total of \$215 Billion









# Revenue Forecast

# ALTERNATIVE FORECAST LOW

## Assumes:

- Funding of HURF gas tax at current levels
- Expiration of RARF in 2026
- Return to lower federal funding levels after expiration of IIJA/BIL

# BASE FORECAST

## Assumes:

- Funding of HURF gas tax at current levels
- Extension of RARF tax in Maricopa County beyond Proposition 400
- Current federal authorization levels with the IIJA/BIL federal funding

# HIGH

ALTERNATIVE FORECAST

## Assumes:

- Funding of HURF gas tax at current levels
- Extension of RARF tax in Maricopa County beyond Proposition 400
- \$200 million increase per year with the IIJA/BIL federal funding



HURF: Highway User Revenue Fund

RARF: Regional Area Road Fund

IIJA/BIL: Infrastructure Investment and Jobs Act/Bipartisan Infrastructure Act



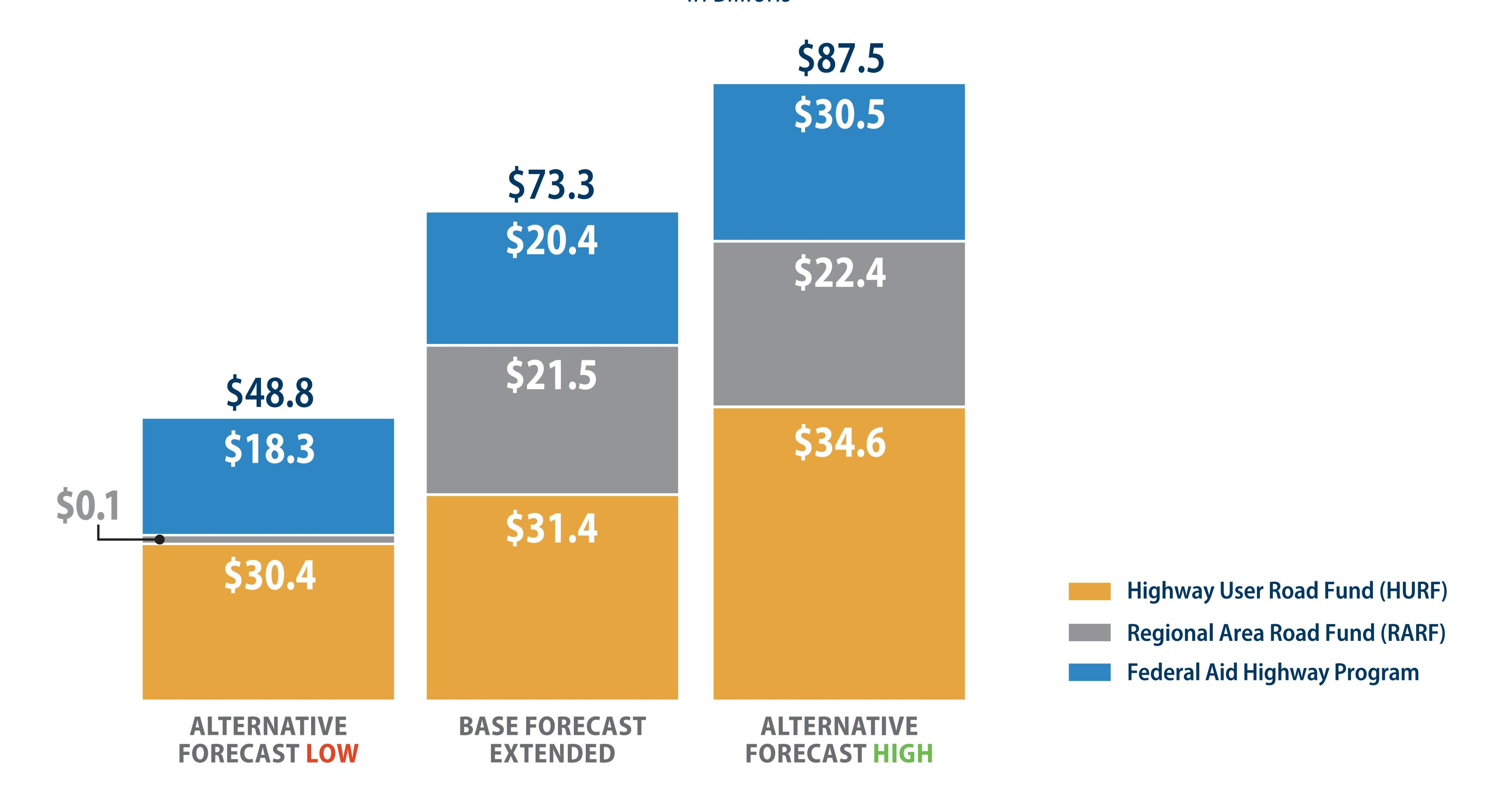




# Revenues

# Total Value for Fiscal Years 2026–2050

In Billions









# Public Input Timeline

Fall 2022

Winter 2022 - Spring 2023

Spring - Summer 2023

Plan Visioning Phase

Planning Phase

Plan Finalization Phase

Final Report available for public comment in July 2023

- Stakeholder engagement survey
- 2050 LRTP website launch

- ADOT LRTP public survey (October 2022 -January 2023)
- Public meetings (February -March 2023)
- Draft LRTP document available for public comment in May 2023







## ADOT'S NONDISCRIMINATION NOTICE TO THE PUBLIC

The Arizona Department of Transportation (ADOT) hereby gives public notice that it is the Agency's policy to assure full compliance with Title VI of the Civil Rights Act of 1964, Title II of the Americans with Disabilities Act of 1990 (ADA), and other related authorities in all of its programs and activities.

ADOT's Title VI and ADA Programs require that no person shall, on the grounds of race, color, national origin, or disability, be excluded from participation in, be denied the benefits of, or be otherwise subjected to discrimination under any program or activity.

Any person, who believes his/her Title VI or ADA rights have been violated, may file a complaint. Any such complaint must be in writing and filed with the ADOT Civil Rights Office within one hundred eighty (180) days following the date of the alleged discriminatory occurrence. For additional information about ADOT's Civil Rights programs and the procedures to file a complaint contact ADOT Civil Rights Office via the information listed below:

# AVISO PÚBLICO DE LA LEY DE NO-DISCRIMINACIÓN DE ADOT

El Departamento de Transporte del Estado de Arizona (ADOT) informa al público que esta agencia tiene como regla asegurar el cumplimiento total del Título VI de la Ley de los Derechos Civiles de 1964, del Título II de la Ley de ciudadanos Americanos con Discapacidades de 1990 (ADA) y otras normas relacionadas con todos sus programas y actividades.

Los programas del Título VI y ADA de ADOT exigen que a ninguna persona se le excluya de participar, se le nieguen beneficios o de ninguna otra manera sea sujeta a discriminación en ningún programa o actividad de ADOT por motivo de raza, color, país de origen, o discapacidad.

Cualquier persona que crea que se han violado sus derechos bajo el Título VI o el ADA, puede presentar una queja. Esta queja debe presentarse por escrito a la Oficina de Derechos Civiles de ADOT dentro de ciento ochenta (180) días a partir de la fecha en que se alega que ocurrió la discriminación. Para recibir más información sobre los programas de Derechos Civiles de ADOT y los procedimientos para presentar una queja, por favor póngase en contacto con la Oficina de Derechos Civiles de ADOT a través la información que aparece abajo:

## **KRYSTAL SMITH**

ADA/TITLE VI NONDISCRIMINATION PROGRAM COORDINATOR KSMITH2@AZDOT.GOV

## **ADOT Civil Rights Office**

206 S. 17th Avenue, Mail Drop 155-A
Phoenix, AZ 85007
602.712.8946
602.239.6257 FAX
azdot.gov
CivilRightsOffice@azdot.gov









## **AUXILIARY AIDS AND SERVICES**

In compliance with Title II of the Americans with Disabilities Act (ADA), Section 504 of the Rehabilitation Act of 1973, the Arizona Department of Transportation (ADOT) does not discriminate against qualified individuals with disabilities on the basis of disability in its programs, services, and activities.

ADOT will make reasonable modifications to ensure that individuals with disabilities have an equal opportunity to enjoy ADOT's programs, services, and activities.

If you require an accommodation please notify an ADOT staff member.

For additional information or questions about ADOT's External ADA Program, please contact the Civil Rights Office at 602.712.8946.

## SERVICIOS Y ASISTENCIA ADICIONAL

En cumplimiento con el Título II de la ley de ciudadanos Americanos con Discapacidades (ADA por sus siglas en ingles) y la Sección 504 de la Ley de Rehabilitación de 1973, el Departamento de Transporte del estado de Arizona no discrimina contra individuos con discapacidades en sus programas, servicios y actividades administrados por el departamento.

ADOT hará modificaciones razonables para asegurar que individuos con discapacidades tengan las mismas oportunidades de disfrutar y participar en todos los programas, servicios y actividades de ADOT.

Las personas que requieran asistencia o una adaptación razonable por discapacidad por favor infórmele a un empleado de ADOT.

Si tiene cualquier pregunta o desea más información sobre el programa de no discriminación de ADOT, por favor póngase en contacto con la Oficina de Derechos Civiles de ADOT al 602.712.8946.







# Reunión Pública Bienvenido!

5:30 p.m. Casa abierta

o 6 p.m. Presentación y preguntas y respuestas

## Para comentar:

- Deja su encuesta completado al fin de esta reunión.
- En la red: adot2050plan.com
- Correo electrónico: LRTP@azdot.gov

- Teléfono: 855.712.8530 Sitio web: adot2050plan.com
- Correo postal: Attn: ADOT LRTP, 1655 W. Jackson St. MD126F, Phoenix, AZ 85007

Envíenos sus comentarios hasta el 31 de marzo.

# Para más información y para recibir actualizaciones del plan:

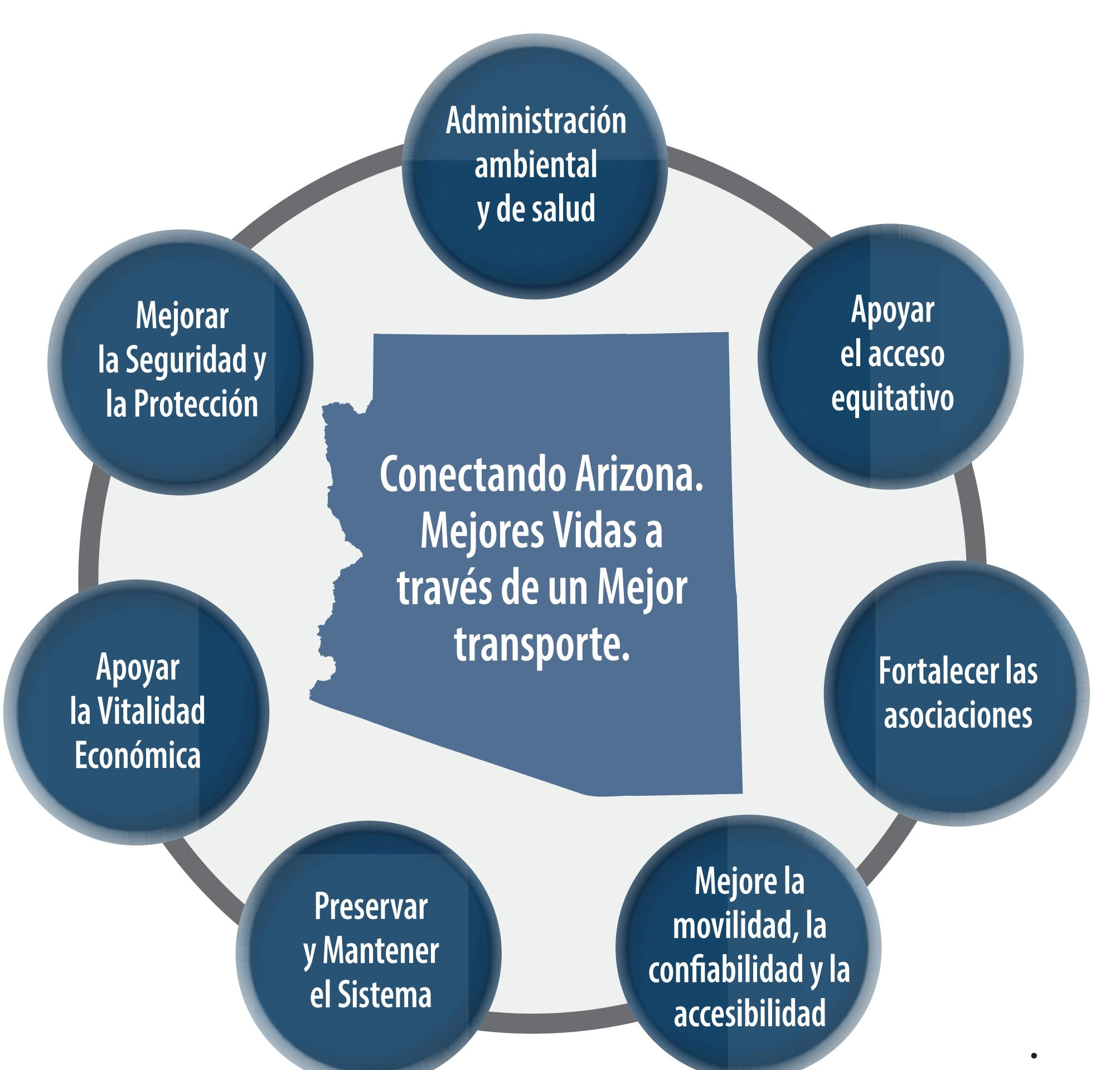
adot2050plan.com



Please see a staff member if you need Spanish interpretation assistance. Consulte a un miembro del personal si necesita asistencia de interpretación en Español.



# Visión y metas



# Metas de Transporte de Arizona

- Administración ambiental y de salud
- Apoyar el acceso equitativo
- Fortalecer las asociaciones
- Mejore la movilidad, la confiabilidad y la accesibilidad
- Preservar y Mantener el Sistema
- Apoyar la Vitalidad Económica
- Mejorar la Seguridad y la Protección





# Descripción del sistema de carreteras del estado

El sistema de transporte de Arizona abarca:



CARRETERAS PROPIEDAD DE ADOT INTERESTATAL, AUTOPISTAS Y PRINCIPALES ARTERIAS

**CUENTA DEL** 

**ACOMODA EL** 

500 DE LAS MILLAS VIAJADAS DEL VEHÍCULO

## **AVIACIÓN**

USO PÚBLICO AEROPUERTOS EN AZ

DEL TOTAL VIAJE AÉREO COMERCIAL . . .

> **PHOENIX** SKY HARBOR

**TUCSON** INTERNACIONAL

## **PUENTES**

APROXIMADAMENTE

**PUENTES** EN TODO EL ESTADO

PROPIEDAD DE ADOT

ESTAN EN MAL ESTADO

## **TRANSPORTE**



## **CAMIONES**

PROPORCIONAR APROXIMADAMENTE

70%

DEL TOTAL **CARGA TRANSPORTADA** 


## **TRÁNSITO**



SISTEMAS **PEQUEÑOS URBANOS** SISTEMAS

## **CARRIL**

**PROPORCIONA APROXIMADAMENTE** 



OTROS AEROPUERTOS DEL TOTAL

CARGA TRANSPORTADA

## **PUERTOS DE ENTRADA (PDE)**



Q PDE A LO ARGO DE LA FRONTERA DE MÉXICO

**PROPORCIONA** DE BIENES







# Necesidades





pasajeros

Recarga de

vehículos

eléctricos y

financiación

de CRP

# SISTEMAS COMPLEMENTARIOS **DE TRANSPORTE**

Sistema de carreteras del estado

Sistema Nacional de Carreteras (NHS)

Instalaciones no pertenecientes al NHS

Otras facilidades

Puertos de entrada estatales

Áreas de descanso/Estaciona miento de camiones a lo largo de SHS

Aeropuerto del Gran Cañón

Financiación del transporte público	Financiamiento de infraestructura de aviación
Financiamiento de planificación estatal	Financiamiento de HSIP, CMAQ y TA
Financiación de trenes de	Inspecciones y financiación de puentes

que no pertenecen al NHS

Financiamiento público a

nivel de la seguridad de

los cruces ferroviarios y

de carreteras

**DE ADOT** 

Infraestructura de transporte Municipal Condado Federal Tribal Privado Sistemas de transporte público de Phoenix y Tucson

Sistemas de Tránsito Privado

Instalaciones ferroviarias privadas

Aeropuertos Públicos y Privados

Puertos Federales de Entrada







# Análisis de Necesidades Multimodales

Necesidades futuras (2026-2050)

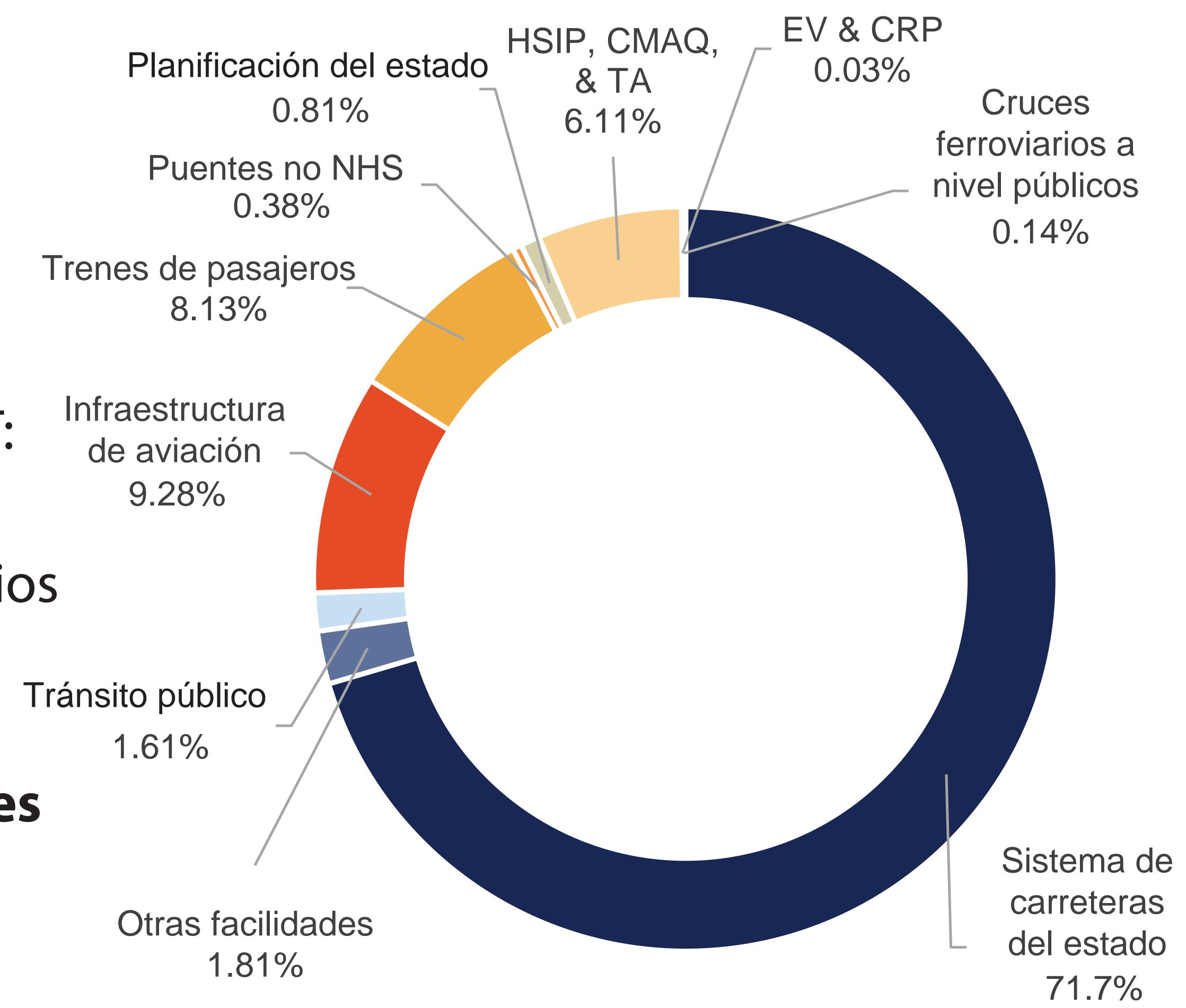
> • Infraestructura ADOT: \$158 mil millones

 Administración De ADOT: \$57 mil millones

 Sistemas Complementarios De Transporte:

No incluido

Total de \$215 mil millones









# Administración De ADOT

Necesidades	Necesidades totales (En millones)
Fondos por tránsito público	\$3,457
Fondos por infraestructura de aviación	\$19,968
Fondos por trenes de pasajeros	\$17,504
Fondos y inspecciones por puentes no NHS	\$826
Fondos por planificación del estado	\$1,748
Fondos por HSIP, CMAQ & TA	\$13,147
Fondos por cargando vehículos eléctricos y CRP	\$59
Financiamiento público a nivel de la seguridad de los cruces ferroviarios y de carreteras	\$306
Total	\$57,014







# Infraestructura ADOT

Necesidades		Necesidades totales (En millones)
Sistema de carreteras del estado	Acera	\$47,118
	Puente	\$8,842
	Movilidad	\$88,062
	Seguridad	\$5,892
	Carga	\$4,404
Otras facilidades	Puerto de entrada del estado	\$1,085
	Zona de descanso/estacionamiento de camiones	\$2,785
	Aeropuerto Grand Canyon	\$34
Total		\$158,223







# Pronóstico de ingresos

# PREVISIÓN ALTERNATIVA DE INGRESOS

# Supone:

# Supone:

# Supone:

- Financiación del impuesto HURF
- En los niveles actuales,
- Vencimiento del RARF en 2026, niveles anteriores de financiación federal más bajos después del vencimiento de IIJA/BIL
- Financiación del impuesto HURF en los niveles actuales,

PRONÓSTICO BASE

- Extensión del RARF en condado Maricopa más allá de la proposición 400,
- Niveles actuales de financiación federal con IIJA/BIL

Financiación del impuesto
 HURF

PRONÓSTICO

**ALTERNATIVO ALTO** 

- En los niveles actuales, extensión del RARF en condado Maricopa más allá de la proposición 400,
- Incremento de \$200
  millones de financiación
  federal con IIJA/BIL

PRONÓSTICO OFICIAL

HURF: Fondos de ingresos de usuarios de carreteras

RARF: Fondos de caminos en la región

IIJA/BIL: Ley de inversión en infraestructura y empleo/ley de infraestructura bipartidista



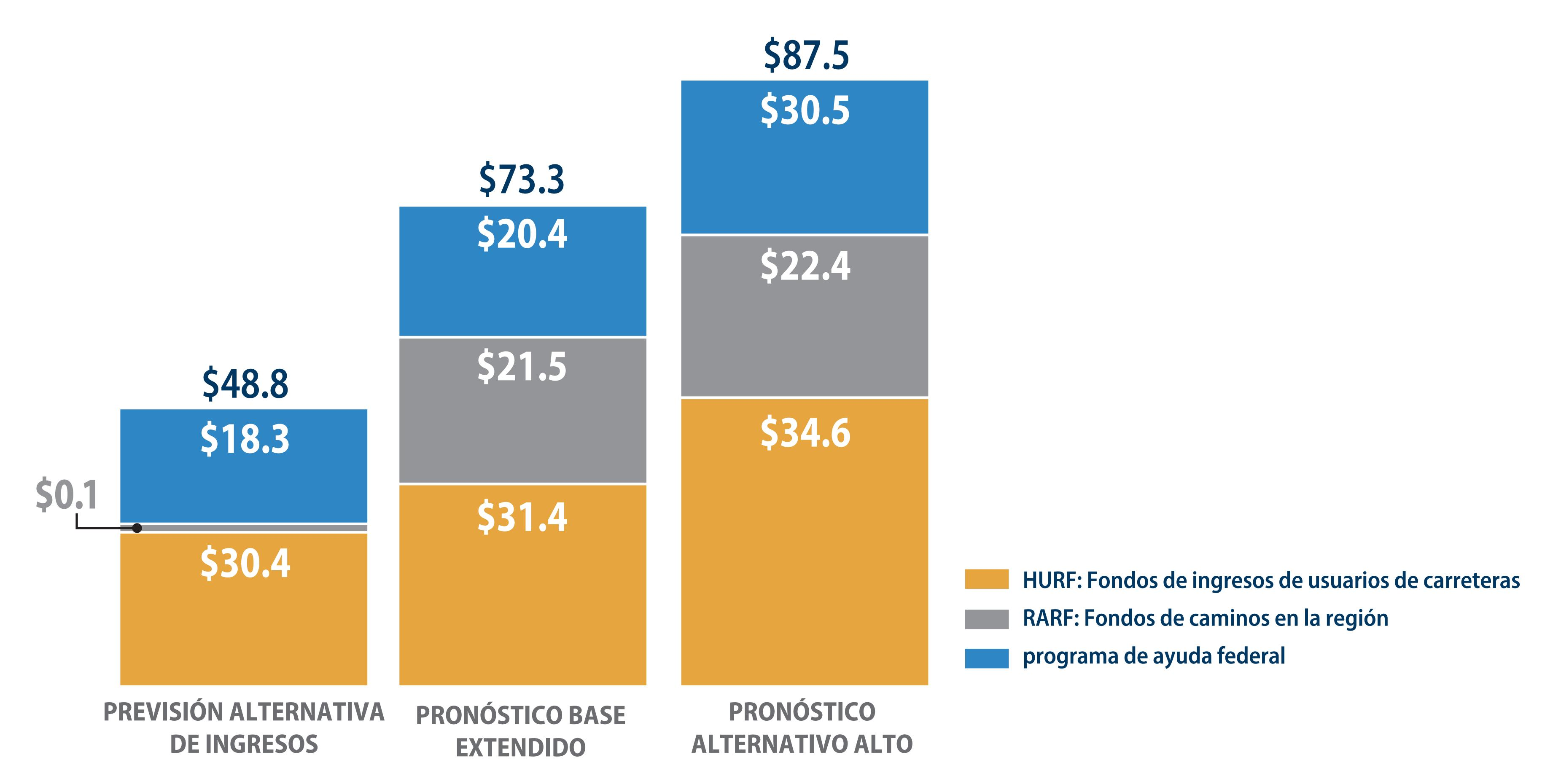




# Ingresos

## Valor total por años fiscales 2026-2050

en miles de millones







# Reunión Pública

Otoño 2022

Invierno 2022 - Primavera 2023

Primavera - Verano 2023

## Fase de visualización delplan

Fase de planeamiento

Fase de finalización delplan

Informe final disponible para comentario público en julio de 2023

- Encuesta de participación de las partes interesadas
- Lanzamiento del sitio web LRTP 2050

- Encuesta pública **ADOT LRTP**
- Reuniones Públicas

 Borrador del documento LRTP disponible para comentario público en mayo de 2023



#### Appendix B—Telephone Town Hall Event Script

#### **ADOT LRTP Telephone Town Hall Script 3.22.23**

•
TTH Roles:
Moderator – Telephone Town Hall Vendor
Speakers—Jason James, Scott Omer, Scott Beck
Q&A Decider—Jessica

Relevant Links to Know	Link
Project Website:	https://www.adot2050plan.com/
ADOT LRTP Self-ID Survey (English)	https://azdot.gov/LRTP-SelfID
ADOT LRTP Self-ID Survey (Spanish)	https://azdot.gov/LRTP-SelfIDSpanish
ADOT Tentative 5-Year Plan	https://azdot.gov/planning/transportation-programming/tentative-five-year-program

<b>Event Setup Notes</b>	
Speakers:  • Jason James, ADOT 2050 Long Range Transportation Plan Project Manager	
	Scott Omer, WSP Consulting Project Manager
	Scott Beck, WSP Consulting Transportation Systems Manager
Project Voicemail:	855.712.8530
PSA (to be read by	Share your input on the ADOT 2050 Long Range Transportation Plan through March 31:
Moderator) • Comment or ask a question tonight.	
	Online Comment Form: adot2050plan.com
	Email: LRTP@azdot.gov
	Phone: 855.712.8530
	<ul> <li>Mail: Attn: ADOT LRTP, 1655 W. Jackson St., Room 179, MD 126F, Phoenix, AZ 85007</li> </ul>
PSA (to be read by	The 2050 The ADOT 2050 Long Range Transportation Plan Virtual Meeting Room is Now Available: Access
Moderator)	all of our meeting materials, watch a recording of our virtual meeting and share your input at
	adot2050plan.com
PSA (to be read by	This isn't the last opportunity the public will have to comment on this plan. The draft LRTP will be available

Moderator)	for public comment in May 2023, so stay tuned.

#### Script:

Time	Topic	Talking Points	Speaker
	Welcome	Thank you and welcome to the Arizona Department of Transportation Live Telephone Town Hall!	Jason
		<ul> <li>My name is Jason James, the ADOT Project Manager. I'm here to talk about the vision, goals, priorities and needs for Arizona's transportation over the next 25 years.</li> </ul>	
		We're going to be taking your calls tonight to answer your questions and take your comments on the Long Range Transportation Plan, or LRTP.	
		We'll also have some audience polling to get a sense of who we have on the line and what you want to talk about.	
		Before we get started we would like to provide the following notices to the public.	
	ADOT's	ADOT complies with Title VI of the Civil Rights Act of 1964, Title II of the Americans with	Moderator
	Nondiscrimination	Disabilities Act of 1990, and other related authorities in all of its programs and	
	Notice to the	activities. Any person, who believes his/her Title VI or ADA rights have been violated,	
	Public	may file a complaint by contacting the ADOT Civil Rights Office at 602-712-8946 or by	
		email at civilrightsoffice@azdot.gov within 180 days of the alleged violation.	
	Auxiliary Aids and	ADOT will make reasonable accommodations to ensure that individuals with disabilities	Moderator
	Services Notice	have an equal opportunity to enjoy ADOT's programs, services, and activities. If you	
		require an accommodation please contact Nancy Becerra at 855-712-8530 or	
		NGBecerra@azdot.gov.	
	ADOT LRTP	I want to talk about what the Long Range Transportation Plan is:	Jason
	Introduction		

Time	Topic	Talking Points	Speaker
		<ul> <li>The LRTP is a policy document to guide future transportation decisions for the next 25 years.</li> </ul>	
		It identifies ADOT's system needs, revenues and priorities.	
		It's updated every 5 years to reflect new conditions.	
		Now, what it isn't:	
		<ul> <li>The plan doesn't identify specific projects. Rather, it's a guide for where we want to go in the future.</li> </ul>	
	PSA	In addition to asking a question or making a comment at our meeting tonight, you can share your input on the ADOT 2050 Long Range Transportation Plan through March 31 in the following ways	Moderator
		<ul> <li>Online Comment Form: adot2050plan.com</li> <li>Email: LRTP@azdot.gov</li> <li>Phone: 855.712.8530</li> </ul>	
		<ul> <li>Mail: Attn: ADOT LRTP, 1655 W. Jackson St., Room 179, MD 126F, Phoenix, AZ 85007</li> </ul>	
6:10 p.m.	Additional Intro	Now, to join me tonight, I want to bring on Scott Omer, a consulting Project Manager from WSP USA and Scott Beck, a Consulting Transportation Systems Manager from WSP.	Jason
	Speaker Intro	Thanks, Jason.	Scott Omer/Scott Beck
		<ul> <li>Scott Omer intro—discuss background and role with the project.</li> </ul>	

Time	Topic	Talking Points	Speaker
		<ul> <li>Scott Beck intro—discuss background and role with the project.</li> </ul>	
	First Poll Intro	Before we get started, I'd like to get a sense of how you joined us tonight.	Moderator
	Poll 1 Launch	How did you learn about the telephone town hall?	
		1. Text Message	
		2. Phone call	
		3. Newspaper ad or news story	
		4. ADOT Email or Social Media	
		5. Word of Mouth	
	Poll 1 Results / Schedule	Comment on poll 1 results	Jason
		Today we're finishing our fifth public meeting on the Long Range Transportation	
		Plan! We're still accepting comments through March 31, so we're glad you're joining us tonight.	
		The comments and questions you make tonight will help us develop the draft	
		plan to guide the future transportation system for the next 25 years.	
	Vision/Goals	I'm going to go briefly over the Vision of the Long Range Transportation Plan, and our goals.	Jason
		The vision for the plan is Connecting Arizona. Better lives through better transportation.	
		Our goals are:	
		Preserve and Maintain the System	
		Enhance Safety and Security	
		Improve Mobility, Reliability and Accessibility	
		Support Economic Vitality	
		Environmental and Health Stewardship	

Time	Topic	Talking Points	Speaker
		<ul> <li>Support Equitable Access to the State Highway System and</li> <li>Strengthen Partnerships</li> </ul>	
6:15 p.m.	Question Prompt	Do we have any questions about the goals for the LRTP? Participants can hit 0 on their phone dial pad to ask a question or press 7 to provide your email for future updates on the Long Range Transportation Plan and complete our Self-ID survey.	Moderator
	Q&A	Jessica will pull a question(s) from the FAQ or have a live caller ask a question.	Moderator
	Needs	<ul> <li>Now, I want to give us an opportunity to talk about the Multimodal Needs of the Long Range Transportation Plan.</li> <li>ADOT future needs in 2026-2050 are estimated to be about \$215 billion. Of that, ADOT's Infrastructure needs are \$158 billion.</li> <li>That primarily covers the state highway system and the infrastructure involved, like the pavement, bridges, and safety improvements statewide.</li> <li>It also includes other facilities like state ports of entry, rest areas and truck parking, and the Grand Canyon Airport.</li> <li>An additional \$57 billion covers a category we call stewardship, which is for projects outside the state highway system that ADOT either administers or serves as the federal grant recipient for various projects on behalf of the local jurisdiction. These include things like rural transit systems, aviation infrastructure and bridges not on the state highway system. It is important to note that ADOT does not implement passenger rail, light rail, bus or other transit projects and the LRTP does not reflect all the funding that regional and local transit systems receive – only those that ADOT would be involved in some</li> </ul>	Scott Beck
		way.	
6:25 p.m.	Poll 2 Set up	Now, we're going to do something a bit different. We're going to let the audience choose what they're most interested in discussing.	Moderator

Time	Topic	Talking Points	Speaker
	Poll 2	What ADOT infrastructure needs would you like to know more about?	Moderator
		a. Pavement and Bridge Needs	
		b. Mobility and Safety Needs	
		c. Freight and Commerce Needs	
		d. Other Facilities like state ports of entry and the Grand Canyon Airport	
	Poll 2 Results	Comment on poll results (first two categories)	Jason / Scott O. / Scott B.
6:30	Q&A	Jessica will pull a question(s) from the FAQ or have a live caller ask a question.	Moderator
p.m.			
	Poll 3 Set Up.	Let's do another audience poll. We're still talking about the needs of the state	Moderator
		transportation plan. This time, we want to talk about ADOT's stewardship	
		responsibilities, which are projects that ADOT administers and/or serves as the federal	
		grant recipient. So let us know:	
	Poll 3	<ol> <li>What ADOT stewardship needs would you like to know more about?</li> </ol>	Moderator
		a. Public transit needs.	
		b. Aviation Infrastructure needs.	
		c. Passenger rail needs.	
		d. Statewide planning funding	
		e. Environmental funding	
	Q&A	Jessica will pull a question(s) from the FAQ or have a live caller ask a question.	Moderator
6:40	Revenue	Now, let's talk about the Revenue that ADOT needs for the state transportation plan.	Scott Omer
p.m.		ADOT funding sources come from a few different places:	
		The Highway User Revenue Fund – or HURF – includes gas use taxes, motor	
		carrier taxes and MVD registration/fees.	
		The Federal Highway program	

Time	Topic	Talking Points	Speaker
		<ul> <li>The Regional Area Road Fund, which is the voter-approved sales tax in Maricopa County for transportation and expires 12/31/25</li> </ul>	
		Infrastructure Investment & Jobs Act/Bipartisan Infrastructure Act (IIJA/BIL)	
	Question Prompt	We know that ADOT funding is complex. Are there any questions about these funding sources?	Moderator
		Participants can hit 0 on their phone dial pad to ask a question or press 7 to provide your email for future updates on the Long Range Transportation Plan and complete our Self-ID survey.	
	Q&A	Jessica will pull a question(s) from the FAQ or have a live caller ask a question.	Moderator
6:45	Revenue Analysis	Now, let's discuss the revenue analysis for the Long Range Transportation Plan.	Scott Omer
p.m.		<ul> <li>We developed three forecasts for future ADOT funding, to project the low, medium and high-end of possible future funding scenarios.</li> <li>The Alternative Low Forecast assumes that the gas tax will stay the same. It assumes the Regional Area Road Fund will expire in 2025 and not be renewed, and that federal funding levels will return to lower levels after the expiration of the Infrastructure Investment and Jobs Act.</li> <li>The Base Forecast assumes funding of the gas tax at current levels, extension of the Regional Area Road Fund in Maricopa County beyond 2025 and assumes current federal authorization levels with the Infrastructure Investment and Jobs Act/Bipartisan Infrastructure Act.</li> <li>The Alternative High Forecast assumes funding of the gas tax at current levels,</li> </ul>	
		extension of the Regional Area Road Fund in Maricopa County beyond 2025 and	

Time	Topic	Talking Points	Speaker
		assumes a \$200 million increase per year with the Infrastructure Investment and Jobs Act/Bipartisan Infrastructure Act.	
	Q&A	Jessica will pull a question(s) from the FAQ or have a live caller ask a question.	Moderator
	PSA	The 2050 The ADOT 2050 Long Range Transportation Plan Virtual Meeting Room is Now Available: Access all of our meeting materials, watch a recording of our virtual meeting and share your input at adot2050plan.com	Moderator
6:50 p.m.	Public Involvement	<ul> <li>Lastly, I want to share what we've heard so far from the public on your priorities for Arizona's transportation future.</li> </ul>	Scott Omer
		<ul> <li>We conducted an online survey with more than 7,000 responses from Arizonans who told us that safety and security, improving mobility, reliability and accessibility, and preserving and maintaining the system are all very important to them.</li> <li>Since we are conducting this meeting for those who may not have been able to participate in other ways, we'd like to have you weigh in on your priorities.</li> </ul>	
	Poll 4	What's the most important priority for future transportation investment?  1. Preservation and Maintenance 2. Expansion 3. Safety and modernization 4. Accessibility 5. Innovation	Moderator
	Poll 4 Results	Comment on poll results – give top 3 priorities	Scott Omer
6:55 p.m.	Q&A	Jessica will pull a question(s) from the FAQ or have a live caller ask a question.	Moderator

Time	Topic	Talking Points	Speaker
	PSA (to be read by	This isn't the last opportunity the public will have to comment on this plan. The draft	Moderator
	Moderator)	LRTP will be available for public comment in May 2023, so stay tuned.	
6:59	Close	I want to thank everyone for their time and attendance tonight.	Moderator
p.m.			
		As a final reminder, the 2050 The ADOT 2050 Long Range Transportation Plan Virtual Meeting Room is Now Available: you can access all of our meeting materials, watch a recording of our virtual meeting and share your input at <b>adot2050plan.com</b> . For those of you who have provided an email address, we will send you a confidential, one question survey following the meeting to help us determine who attended the meeting.	
		Thank you for attending!	

#### Appendix C—Public Meeting Ad Tear Sheets

Arizona Republic, February 8, 2023

------

#### 13 police officers may face discipline in Nichols case

Adrian Sainz

MEMPILE, Tona. Thirisen Memphis officers creal ord up being disclined in consection with the violent arms of Tyon Michols, officiate said trassing, as ofly coursel members exposured frustration with the police and fine chiefs during a mosting for not moving quickly on policy reforms fellowing the total beating.

Six officers already have been then and one more has been relieved of duty after Nichola was pulled over the an alleged traffic violation and bession by Morrobia redire.

Prosculors say the Jun. 7 armst, which was political on politic video camorus, led to Nichold death three than bilar.

Chief Logal Officer Jennifer Shi half the council that the number of of finest descripted for policy violations could rise to 21. Police spolessecome Keen Burdoph said day officers whose law-decreased has not been disclose could fine and minimization of charges. Endojoh sitosood that an interm

could charge.

Of those who have been fired, five hose bose charged with second-dogue murial and other criminal of finance to the pass of Nichole, a Shack man whose death has do calle for man whose death has do calle for

Morphile Police Director Corolyn "CJ" Darks sold during the council mosting list bestder the internal investing list, there is also in orgoing assessment of the department's specialized police units. The five charged officers wase part of the Secquious sait, a crime-expression team, that has

been distanted.
Shit said the city could release more information about officer discipline by the end of root week, below ing administrative hourings. More video of the arrest also will be re-

louant, Shk said.
Video siready made public shows officers practeing, kicking, people



Memphis, rems, Chief Legal Officer
Jennifer Shik told the city council
that the number of officers
disciplined for policy violations
related to the death of Tyre Nichola
could rise to 12.

Nichole, who had lied after being hit with a stan gun at a traffic stop. After want, multiple officers shood around and chatted as he sat limply against a

"We will be prepared to upload orde a website sill of the flootage, all of the decisions, the entirety of the file," Sink

Davis and the chief Gira fevora were called before the council to the case policy changes or reforms pair in plue since Nichols' attest and death. but passentiations had proceedings that were planned or in place proviously.

Davis clied paid reviews of police procedures; charges in Intinting, said early, recultament and causer devel operant; data sheckessors, adding more supervisors, and policy reforms including dely in literature and render aid, which were exacted after the death of George Ford.

That did not sailedy council members who were expecting to hear about changes since Nichola' arrest. "I beloned to the presentation as:

about discussions and conversations," council moreher JR Serliny Jr. said. "Wire 30 days out and I howev? heard anything specifically to addresse" policy changes, brillay said.



A black plume rises over East Polestine, Ohio, following a controlled detonation of a control of the densited train Monday, one ... was sure

#### Residents kept out as air checked near derailment

-

TASTPALISTING, Obe - Evenelos when swerzulard not desir might be obtraction being to the area where offclair released and burned once cheerinis from the senetage of a detailed train, Onle Gov. Miles DeWine said

Residents near the site in Gast Palesthan, close to the Petranylaumic lists, seem ordered beforehand to leave bemane of the risk of death or serious injury from latic farms. Pamps and black smales billowed into the sky Montayevening when crows released and barned vinyl chloride from five derailed hasker care that were in fanger of ge-

DeWine said on Year & Friends' on Tanday morning that officials and closely morning that officials and closely morning that is family out at the immedials are said that if a 'so far, so good,' Ohlo Moltona Guardinasbers wearing protective government and to be sent into the same closer to the after with security to check the sai, he

Residente just outside the evacuation zone in faut Palestine and in neighboting Reover County, Petropitants, were urged to stay industs as a precau-

Authorities belowed most, if not all, suddents in the danger man had left. They went through the arm lines times trying to get people out before missains the very chloride, DeWins said.

Officials warned the controlled harm would send phospine and hydrogen children the air. Prospers is a highly look gar that can cause ventiling and breathing treshis and was used as a sempon in World War I.

Doing the release thring the dayline alrewed the furner to disperse more quickly and prevented the rail can from exploding and sending singuest and other dotted frying through the neighborhood, said Scott Deutsch, of rail op

The process involves using a serul charge to hiow a hole in the care, slow ing the material to go into a treach and barring it off before it's released in the alt, hexaid. The crows handling the carirodica release had done this safety before, Destinch said.

About three hours into the proceciate, Northik Southern bound a statement saying that experts and first responders had branched the nill cars, classificate were burning off and the cars were expected to drain for several more

The site is very close to the state time, and the executation area extends into a spacedy populated area of Prescripturia. About half of the 4,000 moldents of East Palentine had been warmed to leave over the weekend before officials dischaled Monday to tase the controlled minuse.

over the weekend before officials decision.

of Monday to use the controlled delicities.

Pennsylvania Gov. Josh Stapire said
that the oversalites annet included about
20 Pennsylvania residencies, and that
he was told residentic within a prile of
the residential them had been

About 50 care, textinating 30 carrying incorrious emeticals, denied in a fivey case bridge sight while investing from Macilion, Billion, to Diersea, phenapi-waria, according to Norfoli. Beathers and the National Transportation Rainty Board. No injuries to now resembers. No injuries to now resembers, mississists of Bost responses were reported. Bederal investigations say a machinal textination of the Case of the





#### Newborn saved from rubble in Syria

#### **GHAITH ALSAYED** AND BASSEM MROUE Associated Press

JINDERIS, Syria - Residents digging through a collapsed building in a northwest Syrian town discovered a crying infant whose mother appeared to have given birth to her while buried underneath rubble from this week's devastating earthquake, relatives and a doctor said Tuesday.

The newborn girl's umbilical cord was still connected to her mother, Afraa Abu Hadiya, who was dead. they said. The baby was the only member of her immediate family to survive a building collapse Monday in the small town of Jindires, next to the Turkish border, Ramadan Sleiman, a relative, told The Associated

Monday's pre-dawn 7.8 aftershocks caused widespread destruction across southern Turkey and northern Syria. Thousands have others rushed with the baby condition, Masrouf said.



**GHAITH ALSAYED, ASSOCIATED PRESS** 

A baby girl who was born under rubble caused by an earthquake that hit Syria and Turkey receives treatment Tuesday Inside an incubator at a children's hospital in the town of Afrin, Aleppo province, Syria.

rescues also have occurred. nearby town of Afrin, where Elsewhere in Jindires, a she has been kept in an inyoung girl was found alive, cubator, said Dr. Hani Maarburied inconcrete under the ouf, who is treating the baby. wreckage of her home.

The newborn baby was lated on social media. rescued Monday afternoon, quake struck. After rescuers dug her out, a female neigh-

been killed but dramatic to a children's hospital in the

Video of the rescue circu-

The baby's body temperamagnitude earthquake and morethan 10 hours after the ture fell to 95 degrees Fahrenheit and she had bruises, including a large one on her bor cut the cord, and she and back, but she is in stable



#### 2050 Long-Range Transportation Plan

#### ADOT

### Don't miss it!

The Arizona Department of Transportation (ADOT) is seeking your feedback on transportation priorities for the 2050 Long Range Transportation Plan (LRTP)the statewide plan that provides a blueprint and vision for the state's future transportation system over the next 25 years.

#### Learn More at Our Public Meetings

Review the LRTP update with plan staff and provide your input.

#### Central Region

GateWay Community College 108 N 40th St, Phoenix 5:30 - 7 p.m. February 28, 2023

#### North Region

Flagstaff Aquaplex 1702 N Fourth St, Flagstaff 5:30 - 7 p.m. March 8, 2023

#### Telephone Town Hall

March 22, 2023

https://bit.ly/ADOTLRTPtth

#### South Region

Donna R. Liggans Recreation Center 2160 N 6th Ave, Tucson 5:30 - 7 p.m. March 2, 2023

#### Virtual Meeting

6-7:30 p.m. March 9, 2023

https://bit.ly/ADOTLRTPVirtual



More Details

· Scan the QR code

· Visit adot2050plan.com

#### work for you! Can't attend?

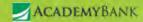
HIGH YIELD 13-MONTH CD

HIGH YIELD 24-MONTH CD

Make your money

PREMIER MONEY MARKET

Visit academybank.com to open an account online or visit us today.



Provide comments through March 31:

Email: LRTP@azdot.gov

Phone: 855,712,8530

Website: adot2050plan.com

Mail: Attn: ADOT LRTP, 1655 W. Jackson St. MD126F, Phoenix, AZ 85007

Pursuant to Title VI of the Civil Rights Act of 1964, the Americans with Disabilities Act (ADA) and other nondiscrimination laws and authorities, ADOT does not discriminate on the basis of race, color, national origin, sex, age, or disability. Persons who require a reasonable accommodation based on language or disability should contact Nancy Becerra at 623.695.7411 or NGBecerra@azdot.gov. Requests should be made as early as possible to ensure the State has an opportunity to address the accommodation.

De acuerdo con el Título VI de la Ley de Derechos Civiles de 1964, la Ley de Estadounidenses con Discapacidades (ADA por sus siglas en inglés) y otras normas y leyes antidiscriminatorias, el Departamento de Transporte de Arizona (ADOT) no discrimina por motivos de raza, color, origen nacional, sexo, edad o discapacidad. Personas que requieren asistencia (dentro de lo razonable) ya sea por el idioma o por disca-pacidad deben ponerse en contacto con Nancy Becerra al 623.695.7411 o en NGBecerra@azdot.gov. Las solicitudes deben hacerse lo más pronto posible para asegurar que el equipo encargado del proyecto tenga la oportunidad de hacer los arreglos necesarios.

8 | VIERNES 10 DE FEBRERO DE 2023 | LA VOZ ARIZONA



#### 2050 Long-Range Transportation Plan

#### ADOT

¡No te lo pierdas!

Al Departamento de Transporte de Arizona (ADOT) le gustaría obtener su opinión sobre las prioridades de transporte para el Plan de Transporte a Largo Plazo 2050 (2050 Long Range Transportation Plan, LRTP), el plan estatal que proporciona una hoja de ruta y visión para el futuro sistema de transporte del estado en los próximos 25 años.

#### Conozca más en nuestras reuniones públicas

Revise la actualización del LRTP con el personal del plan y denos su opinión.

Para más información, visite nuestro sitio web.

#### Región central

GateWay Community College 108 N 40th St, Phoenix 5:30 – 7 p.m. 28 de febrero de 2023

#### Región del norte

Flagstaff Aquaplex 1702 N Fourth St, Flagstaff 5:30 – 7 p.m. 8 de marzo de 2023

#### Reunión pública por vía

|telefónica 6 – 7 p.m. 22 de marzo de 2023 https://bit.ly/ADOTLRTPtth

#### Región del sur

Donna R. Liggans Recreation Center 2160 N 6th Ave, Tucson 5:30 – 7 p.m. 2 de marzo de 2023

#### Reunión virtual

Seminario web por Zoom

6 – 7:30 p.m. 9 de marzo de 2023

https://bit.ly/ADOTLRTPVirtual



#### Más información: • Escanee el código QR

Escanee el código QR
 Visite adot2050plan.com

#### ¿No puede asistir?

Envienos sus comentarios hasta el 31 de marzo

Correo electrónico: LRTP@azdot.gov

Teléfono: 855.712.8530

Sitio web: adot2050plan.com

Correo postal: Attn: ADOT LRTP, 1655 W. Jackson St. MD126F, Phoenix, AZ 85007

Pursuant to Title VI of the Civil Rights Act of 1964, the Americans with Disabilities Act (ADA) and other nondiscrimination laws and authorities, ADOT does not discriminate on the basis of race, color, national origin, sex, age, or disability. Persons who require a reasonable accommodation based on language or disability should contact Nancy Becerra at 623.695,7411 or NGBecerra@azdot.gov. Requests should be made as early as possible to ensure the State has an opportunity to address the accommodation.

De acuerdo con el Titulo VI de la Ley de Derechos Civiles de 1964, la Ley de Estadounidenses con Discapacidades (ADA por sus siglas en ingles) y otras normas y leyes antidiscriminatorias, el Departamento de Transporte de Arizona (ADOT) no discrimina por motivos de raza, color, origen nacional, sexo, edad o discapacidad. Personas que requieren asistencia (dentro de lo razonable) ya sea por el lídioma o por disca-pacidad deben ponerse en contacto con Nancy Becerra al 623.695.7411 o en NGBecerra@azdot.gov. Las solicitudes deben hacerse lo más pronto posible para asegurar que el equipo encargado del proyecto tenga la oportunidad de hacer los arreglos necesarios.

#### TV Y MÁS



Marco Antonio Solís anunció su espectacular El Buki World Tour 2023 desde la cubierta de un lujoso yate anclado en Miami, Florida. PRENSA DANNA/CORTESIA

#### Marco Antonio Solís anuncia su gira El Buki World Tour 2023

Diana García

Corresponsal en la Cd. de México

El cantante Marco Antonio Solis anunció su gira El Buki World Tour 2023 con la cual recorrerá 40 ciudades de Estados Unidos, Latinoamérica y Europa, iniciando el 3 de marzo en el SAP Center en San José, CA, para seguir por toda la Unión Americana en grandes recintos de Los Ángeles, Denver, Houston, Miami y Nueva Jersey, entre muchos más, en Phoenix se presentará el sábado 19 de agosto en el Footprint Center.

Los tickets estarán a la venta al público el Viernes 3 de febrero 10 am hora local en: marcoantoniosolis.com. Los tarjetahabientes de Citi tendrán acceso a boletos de preventa en Estados Unidos, a partir de este martes 31 de enero a las 10 a.m. Et hasta el 3 de febrero a las 9:00 am hora local a través del programa Citi Entertainment. Para obtener detalles completos de la preventa, visite www.citientertainment.com.

visite www.citientertainment.com.
Con una carrera musical de casi 50
años, Marco Antonio Solís ha logrado
ser reconocido en todo el mundo, como
uno de los máximos exponentes de la
música mexicana, no solo como intérprete, sino también como arreglista,
productor, músico, director artístico y
por supuesto como compositor de un
enorme catálogo de canciones profundas y romántica.





#### Spelling







#### US inflation slows to 6.4%

US inflation slows to 6.4% or each class seconding. In the figure is any company or the company of the company



2050 Long-Range Transportation Plan

ADDT

#### Don't miss it!

The Antonia Department of Tiampartellon (ADDT) is assisting your feedback transportation potoides by the ADDD Long Burger Transportation Film (JRTP) the statewide pain that provides a bisusportal and which for the state in the provides and the provides and the provides and the provides and the state from potentials regulated over the most 20 years.

#### Learn More at Our Public Meetings

10'C N Scarm 12, Flagetall
10'C N Scarm 12, Flagetall
10'C N Farm
March 1, 20'21
10'C N Scarm 12, Flagetall
10'C N Scarm 12, Flag

Virtual Meeting 6-7:30 p.m. Meeti 9, 2022



#### Can't attend?

Provide comments through March 17: Small: URThij and ot gov Phone: NSS 71 2:8530 Websiths: ubcl 2055 plant com. Mail: Alm, ACCT 1817; 1655 W. Jackson St. 8671287. Phoness. AZ 65907

Williams (Mark 1984) in the Event manner of the College of the Event Reprint Act of 1994, the Americans with Daubilities Act 4/AMA and other conclude threat lines and unthorties. ADDI does not discriminate on the basis of sour color, national rigids, see. ADDI does not discriminate on the basis of sour color, national rigids, see. ADDI does not discriminate on the basis of sour color, national rigids, see and source are security of the College of the C

De acuerdo con el Titulo VI de la Ley de Derechos Civilies de 1964, la Ley de

#### Appendix D—Web Banners











#### Appendix E—ADOT Social Media Posts




Date: February 26, 2023

Platform: Twitter Impressions: 5,617 Engagements: 37 Comments: None



Date: February 26, 2023 Platform: Facebook Impressions: 9,864 Engagements: 9 Comments: None



Date: March 1, 2023 Platform: Twitter Impressions: 4,444 Engagements: 22 Comments: None




Date: March 1, 2023 Platform: Facebook Impressions: 8,705 Engagements: 9 Comments: 1

• Car-Free Tucson




Date: March 2, 2023 Platform: Twitter Impressions: 4,794 Engagements: 62 Comments: 2

- Time for high speed trains. Not extra freeway lanes.
- Do you know that #EV's like the little pod car below can be built locally by small shops and have heat and air conditioning and be used on protected bike paths? It's a great #climate and #economy solution that helps reduce traffic and emissions.




Date: March 2, 2023 Platform: Facebook Impressions: 11,066 Engagements: 118 Comments: 6

- Thank you #ADOT for working so hard to clear the roads. I finally made it home.
- Hey, whatever happened to the I-11 freeway project going to Vegas!! 😟
- need environmental study to be completed and find ROW between US 93 and I-8.
- it took 20 years for Nevada to build their 16 miles from Henderson around Boulder City.
- Too bad that these "studies" take as long as they do As far as RoW north of I-8 goes, one would think that redesignating AZ 85 between Gila Bend and Buckeye as I-11 would be a logical choice. Granted, a full interchange at I-8 would nee... See more
- Sure is taking a LONG time though!!



Date: March 7, 2023 Platform: Twitter Impressions: 4,089 Engagements: 20 Comments: None



Date: March 7, 2023 Platform: Facebook Impressions: 9,258 Engagements: 4 Comments: None



Date: March 8, 2023 Platform: Twitter Impressions: 3,389 Engagements: 23 Comments: 1

• Build the 303



Date: March 8, 2023 Platform: Facebook Impressions: 11,041 Engagements: 13 Comments: 1

• https://www.facebook.com/groups/951633179169667/ ?ref=share&mibextid=NSMWBT



Date: March 15, 2023 Platform: Twitter Impressions: 3,782 Engagements: 21 Comments: None



Date: March 15, 2023 Platform: Facebook Impressions: 10,789 Engagements: 12 Comments: 3

- How about finish widening hwy 260 between Payson and ShowLow and opening the closed rest stops
- How about spending some time and money cleaning the 1-10 corridor from Casa Grande to Sierra Vista. Its filthy and an embarrassment when out of town guest come to town. I hate driving back into Tucson because it is so nasty. We went to an event in P... See more
- Start enforcement on the bicycles violating traffic laws non stop and making the roads more dangerous for everyone

#### Appendix F—Tribal Partner Advertisements

Ak-Chin Indian Community Notification



## 2050 Long-Range Transportation Plan

#### **Ak-Chin Indian Community**

The Arizona Department of Transportation (ADOT) is seeking your feedback on transportation priorities for the 2050 Long Range Transportation Plan (LRTP)— the statewide plan that provides a blueprint and vision for the state's future transportation system over the next 25 years.

#### LEARN MORE AT OUR PUBLIC MEETINGS

Review the LRTP update with plan staff and provide your input.

#### NEAREST IN-PERSON MEETING:



#### PHOENIX

GateWay Community College 108 N 40th St, Phoenix February 28, 2023, 5:30 – 7 p.m



Drive Time: 50 minutes



Drive Distance: 35 miles



#### **Driving Directions:**

From Maricopa, take SR 347 North to I-10 West
Take Exit 153A for SR 143 North
Take Exit 4 for Washington St, turn left
Turn right onto 40th St, turn left onto Van Buren St
The destination is on the left

#### OTHER MEETING OPTIONS:

#### TUCSON

Donna R. Liggans Recreation Center 2160 N 6th Ave, Tucson March 2, 2023, 5:30 – 7 p.m.

#### FLAGSTAFF

Flagstaff Aquaplex 1702 N Fourth St, Flagstaff March 8, 2023, 5:30 – 7 p.m.

#### VIRTUAL MEETING

March 9, 2023, 6 – 7:30 p.m. https://bit.ly/ADOTLRTPVirtual

#### **TELEPHONE TOWN HALL**

March 22, 2023, 6 – 7 p.m. https://bit.ly/ADOTLRTPtth



#### **MORE DETAILS**

- Scan the QR code
- Visit adot2050plan.com

#### CAN'T ATTEND?

Provide comments through March 31, 2023:

Email: LRTP@azdot.gov | Phone: 855.712.8530 | Website: adot2050plan.com

Mail: Attn: ADOT LRTP, 1655 W. Jackson St. MD126F, Phoenix, AZ 85007

Pursuant to Title VI of the Civil Rights Act of 1964, the Americans with Disabilities Act (ADA) and other nondiscrimination laws and authorities, ADOT does not discriminate on the basis of race, color, national origin, see, age, or disability. Persons who require a reasonable accommodation based on language or disability should contact Narcy Becerra at 623-895.7411 or NGBccerra@azdot.gov. Requests should be made as early as possible to ensure the State has an opportunity to address the accommodation.

De acuerdo con el Tátulo VI de la Ley de Derechos Civiles de 1964, la Ley de Estadounidenses con Discapacidades (ADA por sus siglas en inglÁ®s) y otras normas y leyes antidiscriminatorias, el Departamento de Transporte de Arizona (ADOT) no discrimina por motivos de raza, color, origen nacional, sexo, edad o discapacidad. Personas que requieren asistencia (dentro de lo razonable) ya sea por el idioma o por disca-pacidad deben ponerse en contacto con Nancy Becerra al 623.695.7411.0 en NGBecerra@azdot.gov. Las solicitudes deben hacerse lo mÁis pronto posible para asegurar que el equipo encargado del proyecto tenga la oportunidad de hacer los arregios necesarios.



#### ADOT

#### Cocopah Indian Tribe

The Arizona Department of Transportation (ADOT) is seeking your feedback on transportation priorities for the 2050 Long Range Transportation Plan (LRTP)—the statewide plan that provides a blueprint and vision for the state's future transportation system over the next 25 years.

#### LEARN MORE AT OUR PUBLIC MEETINGS

Review the LRTP update with plan staff and provide your input.

#### **NEAREST IN-PERSON MEETING:**



#### PHOENIX

GateWay Community College 108 N 40th St, Phoenix February 28, 2023, 5:30 – 7 p.m



Drive Time: 3.5 hours



Drive Distance: 200 miles



#### **Driving Directions:**

From Somerton, take US 95 North, turn right onto County 14th St Turn left onto SR 195 to I-8 East, take Exit 115 for Gila Bend Turn left onto SR 85 North, take I-10 East Take Exit 147A for SR 202 East, take Exit 2 for 40th St, turn right Turn right onto Van Buren St, the destination is on the left

#### OTHER MEETING OPTIONS:

#### TUCSON

#### Donna R. Liggans Recreation Center 2160 N 6th Ave, Tucson March 2, 2023, 5:30 – 7 p.m.

#### FLAGSTAFF

Flagstaff Aquaplex 1702 N Fourth St, Flagstaff March 8, 2023, 5:30 – 7 p.m.

#### VIRTUAL MEETING

#### March 9, 2023, 6 – 7:30 p.m. https://bit.ly/ADOTLRTPVirtual

#### TELEPHONE TOWN HALL

March 22, 2023, 6 - 7 p.m. https://bit.ly/ADOTLRTPtth



#### MORE DETAILS

- Scan the QR code
- Visit adot2050plan.com

#### CAN'T ATTEND?

Provide comments through March 31:

Email: LRTP@azdot.gov | Phone: 855.712.8530 | Website: adot2050plan.com

Mail: Attn: ADOT LRTP, 1655 W. Jackson St. MD126F, Phoenix, AZ 85007

Pursuant to Title VI of the Civil Rights Act of 1964, the Americans with Disabilities Act (ADA) and other nondiscrimination laws and authorities, ADOT does not discriminate on the basis of race, color, national origin, sex, age, or disability. Persons who require a reasonable accommodation based on language or disability should contact Nancy Becerra at 623.693.7411 or NGBecerra@azdot.gov. Requests should be made as early as possible to ensure the State has an opportunity to address the accommodation.

De acuerdo con el TÁtulo VI de la Ley de Derechos Civiles de 1964, la Ley de Estadounidenses con Discapacidades (ADA por sus siglas en inglÁ©s) y otras normas y leyes antidiscriminatorias, el Departamento de Transporte de Arizona (ADOT) no discrimina por motivos de raza, color, origen nacional, sexo, edad o discapacidad. Personas que requieren asistencia (dentro de lo razonable) ya sea por el idioma o por disca-pacidad deben ponerse en contacto con Nancy Becerra al 673.693.7411 o en NGBecerra@azdot.gov. Las solicitudes deben hacerse lo mÁis pronto posible para asegurar que el equipo encargado del proyecto tenga la oportunidad de hacer los arregios noceasios.



#### Colorado River Indian Tribes

The Arizona Department of Transportation (ADOT) is seeking your feedback on transportation priorities for the 2050 Long Range Transportation Plan (LRTP)— the statewide plan that provides a blueprint and vision for the state's future transportation system over the next 25 years.

#### LEARN MORE AT OUR PUBLIC MEETINGS

Review the LRTP update with plan staff and provide your input.

#### **NEAREST IN-PERSON MEETING:**



#### PHOENIX

GateWay Community College 108 N 40th St, Phoenix February 28, 2023, 5:30 – 7 p.m



Drive Time: 3.25 hours



Drive Distance: 159 miles



#### **Driving Directions:**

From Parker, take SR 95 South, turn right onto Kelles Ave Continue to I-10 East, take Exit 147A for SR 202 East Take Exit 2 for 40th St, turn right Turn right on Van Buren St, the destination is on the left

#### OTHER MEETING OPTIONS:

#### TUCSON

Donna R. Liggans Recreation Center 2160 N 6th Ave, Tucson March 2, 2023, 5:30 – 7 p.m.

#### FLAGSTAFF

Flagstaff Aquaplex 1702 N Fourth St, Flagstaff March 8, 2023, 5:30 – 7 p.m.

#### VIRTUAL MEETING

March 9, 2023, 6 – 7:30 p.m. https://bit.ly/ADOTLRTPVirtual

#### TELEPHONE TOWN HALL

March 22, 2023, 6 – 7 p.m. https://bit.ly/ADOTLRTPtth



#### MORE DETAILS

- Scan the QR code
- Visit adot2050plan.com

#### CAN'T ATTEND?

Provide comments through March 31:

Email: LRTP@azdot.gov | Phone: 855.712.8530 | Website: adot2050plan.com

Mail: Attn: ADOT LRTP, 1655 W. Jackson St. MD126F, Phoenix, AZ 85007

Pursuant to Title VI of the Civil Rights Act of 1964, the Americans with Disabilities Act (ADA) and other nondiscrimination laws and authorities, ADOT does not discriminate on the basis of race, color, national origin, sex, age, or disability. Persons who require a reasonable accommodation based on language or disability should contact Nancy Becerra at 623.695.7411 or NGBecerra@azdot.gov. Requests should be made as early as possible to ensure the State has an opportunity to address the accommodation.

De acuerdo con el Tátulo VI de la Ley de Derechos Civiles de 1964, la Ley de Estadounidenses con Discapacidades (ADA por sus siglas en inglAØs) y otras normas y leyes antidiscriminatorias, el Departamento de Transporte de Arizona (ADOT) no discrimina por motivos de raza, color, origen nacional, esxo, edad o discapacidad. Personas que requieren asistencia (dentro de lo razonable) ya sea por el idioma o por disca-pacidad deben ponerse en contacto con Nancy Becerra al 623.695.7411 o en NGBecerra@azdot gov. Las solicitudes deben hacerse lo más pronto posible para asegurar que el equipo encargado del proyecto tenga la oportunidad de hacer los arregios necesarios.



#### Fort McDowell Yavapai Nation

The Arizona Department of Transportation (ADOT) is seeking your feedback on transportation priorities for the 2050 Long Range Transportation Plan (LRTP)—the statewide plan that provides a blueprint and vision for the state's future transportation system over the next 25 years.

#### LEARN MORE AT OUR PUBLIC MEETINGS

Review the LRTP update with plan staff and provide your input.

#### **NEAREST IN-PERSON MEETING:**



#### PHOENIX

GateWay Community College 108 N 40th St, Phoenix February 28, 2023, 5:30 – 7 p.m



Drive Time: 45 minutes



Drive Distance: 28 miles



#### **Driving Directions:**

From Fort McDowell, take SR 87 South to SR 202 West Take Exit 4 for Van Buren St/52nd St, turn left onto Van Buren St The destination is on your left

#### OTHER MEETING OPTIONS:

#### TUCSON

#### Donna R. Liggans Recreation Center 2160 N 6th Ave, Tucson March 2, 2023, 5:30 – 7 p.m.

#### FLAGSTAFF

Flagstaff Aquaplex 1702 N Fourth St, Flagstaff March 8, 2023, 5:30 – 7 p.m.

#### VIRTUAL MEETING

#### March 9, 2023, 6 - 7:30 p.m. https://bit.ly/ADOTLRTPVirtual

#### **TELEPHONE TOWN HALL**

March 22, 2023, 6 - 7 p.m. https://bit.ly/ADOTLRTPtth



#### MORE DETAILS

- Scan the QR code
- Visit adot2050plan.com

#### CAN'T ATTEND?

Provide comments through March 31:

Email: LRTP@azdot.gov | Phone: 855.712.8530 | Website: adot2050plan.com

Mail: Attn: ADOT LRTP, 1655 W. Jackson St. MD126F, Phoenix, AZ 85007

Pursuant to Title VI of the Civil Rights Act of 1964, the Americans with Disabilities Act (ADA) and other nondiscrimination laws and authorities, ADOT does not discriminate on the basis of race, color, national origin, sex, age, or disability. Persons who require a reasonable seconomodation based on language or disability should contact Nancy Becerra et 63.693.7411 or NGBecerra@asdot.gov. Requests should be made as early as obssible to ensure the State has an opportunity to a disress the accommodation.

De acuerdo con el TÁtulo VI de la Ley de Derechos Civiles de 1964, la Ley de Estadounidenses con Discapacidades (ADA por sus siglas en inglÁ©s) y otras normas y leyes antidiscriminatorias, el Departamento de Transporte de Arizona (ADOT) no discrimina por motivos de raza, color, origen nacional, sexo, edad o discapacidad. Personas que requieren asistencia (dentro de lo razonable) ya sea por el idioma o por disca-pacidad deben ponerse en contacto con Nancy Becerra al 623.693.7411 o en NGBecerra@azdot.gov. Las solicitudes deben hacerse lo mÁis pronto posible para asegurar que el equipo encargado del proyecto tenga la oportunidad de hacer los arregios necesarios.



#### Fort Mojave Indian Tribe

The Arizona Department of Transportation (ADOT) is seeking your feedback on transportation priorities for the 2050 Long Range Transportation Plan (LRTP)- the statewide plan that provides a blueprint and vision for the state's future transportation system over the next 25 years.

#### LEARN MORE AT OUR PUBLIC MEETINGS

Review the LRTP update with plan staff and provide your input.

#### NEAREST IN-PERSON MEETING:



#### FLAGSTAFF

Flagstaff Aquaplex 1702 N Fourth St, Flagstaff March 8, 2023, 5:30 - 7 p.m.



Drive Time: 4 hours



Drive Distance: 200 miles



#### **Driving Directions:**

From Mojave Valley, take SR 95 North to SR 68 East Take I-40 East to Exit 198 for Butler Ave, turn right Turn left onto Fourth Ave The destination will be on the right

#### OTHER MEETING OPTIONS:

#### PHOENIX

#### GateWay Community College 108 N 40th St, Phoenix February 28, 2023, 5:30 - 7 p.m

#### TUCSON

Donna R. Liggans Recreation Center 2160 N 6th Ave, Tucson March 2, 2023, 5:30 - 7 p.m.

#### VIRTUAL MEETING

March 9, 2023, 6 - 7:30 p.m. https://bit.ly/ADOTLRTPVirtual https://bit.ly/ADOTLRTPtth

#### TELEPHONE TOWN HALL

March 22, 2023, 6 - 7 p.m.



#### MORE DETAILS

- Scan the QR code
- Visit adot2050plan.com

#### CAN'T ATTEND?

Provide comments through March 31:

Email: LRTP@azdot.gov | Phone: 855.712.8530 | Website: adot2050plan.com

Mail: Attn: ADOT LRTP, 1655 W. Jackson St. MD126F, Phoenix, AZ 85007



#### Fort Yuma Quechan Tribe

The Arizona Department of Transportation (ADOT) is seeking your feedback on transportation priorities for the 2050 Long Range Transportation Plan (LRTP)—the statewide plan that provides a blueprint and vision for the state's future transportation system over the next 25 years.

#### LEARN MORE AT OUR PUBLIC MEETINGS

Review the LRTP update with plan staff and provide your input.

#### **NEAREST IN-PERSON MEETING:**



#### PHOENIX

GateWay Community College 108 N 40th St, Phoenix February 28, 2023, 5:30 – 7 p.m



Drive Time: 3.5 hours



Drive Distance: 191 miles



#### **Driving Directions:**

From Yuma, take I-8 East

Take Exit 115 for Gila Bend to SR 85 North, take I-10 East Take Exit 147A for SR 202 East, take Exit 2 for 40th St, turn right Turn right onto Van Buren St, the destination is on the left

#### OTHER MEETING OPTIONS:

#### TUCSON

Donna R. Liggans Recreation Center 2160 N 6th Ave, Tucson March 2, 2023, 5:30 – 7 p.m.

#### FLAGSTAFF

Flagstaff Aquaplex 1702 N Fourth St, Flagstaff March 8, 2023, 5:30 – 7 p.m.

#### VIRTUAL MEETING

March 9, 2023, 6 - 7:30 p.m. https://bit.ly/ADOTLRTPVirtual

#### TELEPHONE TOWN HALL

March 22, 2023, 6 - 7 p.m. https://bit.ly/ADOTLRTPtth



#### MORE DETAILS

- Scan the QR code
- Visit adot2050plan.com

#### CAN'T ATTEND?

Provide comments through March 31:

Email: LRTP@azdot.gov | Phone: 855.712.8530 | Website: adot2050plan.com

Mail: Attn: ADOT LRTP, 1655 W. Jackson St. MD126F, Phoenix, AZ 85007

Pursuant to Title VI of the Civil Rights Act of 1964, the Americans with Disabilities Act (ADA) and other nondiscrimination laws and authorities, ADOT does not discriminate on the basis of race, color, national origin, sex, age, or disability. Persons who require a reasonable accommodation based on language or disability should contact Nancy Becerra at 63,653,7410 or NoBecerra/August zov. Requests should be made as early as possible to ensure the State has an opportunity to a disress the accommodation.

De acuerdo con el TÁtulo VI de la Ley de Derechos Civiles de 1964, la Ley de Estadounidenses con Discapacidades (ADA por sus siglas en inglÁ©s) y otras normas y leyes antidiscriminatorias, el Departamento de Transporte de Arizona (ADOT) no discrimina por motivos de raza, color, origen nacional, sexo, edad o discapacidad. Personas que requieren asistencia (dentro de lo razonatie) ya sea por el idioma o por disca-pacidad deben ponerse en contacto con Nancy Becerra al 623.693.7411 o en NGBecerra@azdot.gov. Las solicitudes deben hacerse lo mÁis pronto posible para aseguar que el equipo encargado del proyecto tenga la oportunidad de hacer los arregios necesarios.



#### Gila River Indian Community

The Arizona Department of Transportation (ADOT) is seeking your feedback on transportation priorities for the 2050 Long-Range Transportation Plan (LRTP) – the statewide plan that provides a blueprint and vision for the state's future transportation system over the next 25 years.

#### LEARN MORE AT OUR PUBLIC MEETINGS

Review the LRTP update with plan staff and provide your input.

#### **NEAREST IN-PERSON MEETING:**



#### PHOENIX

GateWay Community College 108 N 40th St, Phoenix February 28, 2023, 5:30 – 7 p.m



Drive Time: 45 minutes



Drive Distance: 33 miles



#### **Driving Directions:**

From Sacaton, take Casa Blanca Rd West to I-10 West
Take Exit 153A for SR 143 North
Take Exit 4 for Washington St, turn left, turn right onto 40<sup>th</sup> St
Turn left onto Van Buren St, the destination is on the left

#### OTHER MEETING OPTIONS:

#### TUCSON

#### Donna R. Liggans Recreation Center 2160 N 6th Ave, Tucson March 2, 2023, 5:30 – 7 p.m.

#### FLAGSTAFF

Flagstaff Aquaplex 1702 N Fourth St, Flagstaff March 8, 2023, 5:30 – 7 p.m.

#### VIRTUAL MEETING

#### March 9, 2023, 6 – 7:30 p.m. https://bit.ly/ADOTLRTPVirtual

#### **TELEPHONE TOWN HALL**

March 22, 2023, 6 - 7 p.m. https://bit.ly/ADOTLRTPtth



#### MORE DETAILS

- Scan the QR code
- Visit adot2050plan.com

#### CAN'T ATTEND?

Provide comments through March 31:

Email: LRTP@azdot.gov | Phone: 855.712.8530 | Website: adot2050plan.com

Mail: Attn: ADOT LRTP, 1655 W. Jackson St. MD126F, Phoenix, AZ 85007

Pursuant to Title VI of the Civil Rights Act of 1964, the Americans with Disabilities Act (ADA) and other prodiscrimination laws and authorities, ADDT does not discriminate on the basis of race, color, national origin, see, age, or disability. Persons who require a reasonable economodation based on language or disability should contact Nancy Becerra at 623,693,7441 or NGBecerra@nastot.gov. Requests should be made as early as possible to ensure the State has an opportunity to address the accommodation.

De acuerdo con el TÂtulo VI de la Ley de Derechos Civiles de 1964, la Ley de Estadounidenses con Discapacidades (ADA por sus siglas en ingl©s) y otras normas y leyes antidiscriminatorias, el Departamento de Transporte de Arizona (ADOT) no discrimina por motivos de raza, color, origen nacional, sexo, edad o discapacidad. Personas que requieren asistencia (dentro de lo razonable) ya sea por el idioma o por disca-pacidad deben ponerse en contacto con Nancy Becerra al 623.693.7411 o en NGBecerra@azdot.gov. Las solicitudes deben hacerse lo mÃis pronto posible para segurar que el equipo encargado del proyecto tenga la oportunidad de hacer los arregios



#### Havasupai Tribe

The Arizona Department of Transportation (ADOT) is seeking your feedback on transportation priorities for the 2050 Long Range Transportation Plan (LRTP)—the statewide plan that provides a blueprint and vision for the state's future transportation system over the next 25 years.

#### LEARN MORE AT OUR PUBLIC MEETINGS

Review the LRTP update with plan staff and provide your input.

#### NEAREST IN-PERSON MEETING:



#### FLAGSTAFF

Flagstaff Aquaplex 1702 N Fourth St, Flagstaff March 8, 2023, 5:30 – 7 p.m.



Drive Time: 3 hours



Drive Distance: 170 miles



**Driving Directions:** 

From Havasupai Trailhead, take Indian Rd 18
Turn left onto SR 66 East
Take I-40 East to Exit 198 for Butler Ave, turn right
Turn left onto Fourth St, the destination is on the right

#### OTHER MEETING OPTIONS:

#### PHOENIX

GateWay Community College 108 N 40th St, Phoenix February 28, 2023, 5:30 – 7 p.m.

#### TUCSON

Donna R. Liggans Recreation Center 2160 N 6th Ave, Tucson March 2, 2023, 5:30 – 7 p.m.

#### VIRTUAL MEETING

March 9, 2023, 6 – 7:30 p.m. https://bit.ly/ADOTLRTPVirtual

#### **TELEPHONE TOWN HALL**

March 22, 2023, 6 - 7 p.m. https://bit.ly/ADOTLRTPtth



#### MORE DETAILS

- Scan the QR code
- Visit adot2050plan.com

#### CAN'T ATTEND?

Provide comments through March 31:

Email: LRTP@azdot.gov | Phone: 855.712.8530 | Website: adot2050plan.com

Mail: Attn: ADOT LRTP, 1655 W. Jackson St. MD126F, Phoenix, AZ 85007

Pursuant to Title VI of the Civil Rights Act of 1964, the Americans with Disabilities Act (ADA) and other nondiscrimination laws and authorities, ADDT does not discriminate on the basis of race, color, national origin, sex, age, or disability. Persons who require a reasonable accommodation based on language or disability should contact Nancy Becerra at 623,693,7441 or NGBecerra@axdoc.gov. Requests should be made as early as possible to ensure the State has an opportunity to address the accommodation.

De acuerdo con el TÁtulo VI de la Ley de Derechos Civiles de 1964, la Ley de Estadounidenses con Discapecidades (ADA por sus siglas en inglA©s) y otras normas y leyes antidiscriminatorias, el Departamento de Transporte de Arizona (ADOT) no discrimina por motivos de raza, color, origen nacional, sexo, edad o discapacidad. Personas que requieren assistencia (dentro de lo razonable) ya sea por el idioma o por discapacidad deben ponerse en contacto con Nancy Becerra al 623.695.7411.0 en NGBecerra@azdot.gov. Las solicitudes deben hacerse lo máis pronto posible para exegurar que el equipo encargado del proyecto tenga la oportunidad de hacer los arregios necesarios.



#### Hopi Tribe

The Arizona Department of Transportation (ADOT) is seeking your feedback on transportation priorities for the 2050 Long Range Transportation Plan (LRTP)—the statewide plan that provides a blueprint and vision for the state's future transportation system over the next 25 years.

#### LEARN MORE AT OUR PUBLIC MEETINGS

Review the LRTP update with plan staff and provide your input.

#### NEAREST IN-PERSON MEETING:



#### FLAGSTAFF

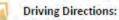
Flagstaff Aquaplex 1702 N Fourth St, Flagstaff March 8, 2023, 5:30 – 7 p.m.



Drive Time: 1.5 hours



Drive Distance: 90 miles



From Kykotsmovi Village, take Indian Rd 2 South
Turn right on Indian Rd 15, turn right on Townsend-Winona Rd
Turn left onto Cosnino Rd, take I-40 West
Take Exit 201 for US 180 West, turn right, take US 89 South
Turn left onto Fourth St, the destination is on the right

#### OTHER MEETING OPTIONS:

#### PHOENIX

GateWay Community College 108 N 40th St, Phoenix February 28, 2023, 5:30 – 7 p.m

#### TUCSON

Donna R. Liggans Recreation Center 2160 N 6th Ave, Tucson March 2, 2023, 5:30 – 7 p.m.

#### VIRTUAL MEETING

March 9, 2023, 6 – 7:30 p.m. https://bit.ly/ADOTLRTPVirtual

#### **TELEPHONE TOWN HALL**

March 22, 2023, 6 - 7 p.m. https://bit.ly/ADOTLRTPtth



#### MORE DETAILS

- Scan the QR code
- Visit adot2050plan.com

#### CAN'T ATTEND?

Provide comments through March 31:

Email: LRTP@azdot.gov | Phone: 855.712.8530 | Website: adot2050plan.com

Mail: Attn: ADOT LRTP, 1655 W. Jackson St. MD126F, Phoenix, AZ 85007

Pursuant to Title VI of the Civil Riights Act of 1964, the Americans with Disabilities Act (ADA) and other nondiscrimination Taws and authorities, ADDT does not discriminate on the basis of race, color, national origin, sex, age, or disability. Persons who require a reasonable accommodation based on language or disability should contact Mancy Becera at 632.693.74110 n/GBecera-Basedot.gov. Requests should be made as early as possible to ensure the State has an opportunity to address the accommodation.

De acuerdo con el TÁtulo VI de la Ley de Derechos Civiles de 1964, la Ley de Estadounidenses con Discapacidades (ADA por sus siglas en inglÁ©s) y otras normas y leyes antidiscriminatorias, el Departamento de Transporte de Arizona (ADOT) no discrimina por motivos de raza, color, origen nacional, sexo, edad o discapacidad. Personas que requieren asistencia (dentro de lo razonable) ya sea por el idioma o por disca-pacidad deben ponerse en contacto con Nancy Becerra al 623.693.7411 o en NGBecerra@azdot.gov. Las solicitudes deben hacerse lo máis pronto posible para asegurar que el equipo encargado del proyecto tenga la oportunidad de hacer los arregios necesarios.



#### **Hualapai** Tribe

The Arizona Department of Transportation (ADOT) is seeking your feedback on transportation priorities for the 2050 Long Range Transportation Plan (LRTP)—the statewide plan that provides a blueprint and vision for the state's future transportation system over the next 25 years.

#### LEARN MORE AT OUR PUBLIC MEETINGS

Review the LRTP update with plan staff and provide your input.

#### NEAREST IN-PERSON MEETING:



#### FLAGSTAFF

Flagstaff Aquaplex 1702 N Fourth St, Flagstaff March 8, 2023, 5:30 – 7 p.m.



Drive Time: 2 hours



Drive Distance: 117 miles



**Driving Directions:** 

From Peach Springs, take SR 66 East, take I-40 East Take Exit 198 for Butler Ave, turn right Turn left onto Fourth St The destination is on the right

#### OTHER MEETING OPTIONS:

#### PHOENIX

GateWay Community College 108 N 40th St, Phoenix February 28, 2023, 5:30 – 7 p.m

#### TUCSON

Donna R. Liggans Recreation Center 2160 N 6th Ave, Tucson March 2, 2023, 5:30 – 7 p.m.

#### VIRTUAL MEETING

March 9, 2023, 6 – 7:30 p.m. https://bit.ly/ADOTLRTPVirtual

#### TELEPHONE TOWN HALL

March 22, 2023, 6 - 7 p.m. https://bit.ly/ADOTLRTPtth



#### MORE DETAILS

- Scan the QR code
- Visit adot2050plan.com

#### CAN'T ATTEND?

Provide comments through March 31:

Email: LRTP@azdot.gov | Phone: 855.712.8530 | Website: adot2050plan.com

Mail: Attn: ADOT LRTP, 1655 W. Jackson St. MD126F, Phoenix, AZ 85007

Pursuant to Title VI of the Civil Rights Act of 1964, the Americans with Disabilities Act (ADA) and other nondiscrimination laws and authorities, ADOT does not discriminate on the basis of race, color, national origin, sex, age, or disability. Persons who require a reasonable accommodation based on language or disability should contact Nancy Becerra at 623.693.7411 or NGBecerra@azdot.gov. Requests should be made as early as possible to ensure the State has an opportunity to address the accommodation.

De acuerdo con el TÁtulo VI de la Ley de Derechos Civiles de 1964, la Ley de Estadounidenses con Discapacidades (ADA por sus siglas en inglÁ©s) y otras normas y leyes antidiscriminatorias, el Departamento de Transporte de Arizona (ADOT) no discrimina por motivos de raza, color, origen nacional, sexo, edad o discapacidad. Personas que requieren asistencia (dentro de lo razonable) ya sea por el idioma o por disca-pacidad deben ponerse en contacto con Nancy Becerra al 623.695.7411 o en NGBecerra@azdot.gov. Las solicitudes deben hacerse lo mÃis pronto posible para asequiar que el equipo encargado del proyecto tenga la oportunidad de hacer los arregios necesarios.



#### Kaibab Band of Paiute Indians

The Arizona Department of Transportation (ADOT) is seeking your feedback on transportation priorities for the 2050 Long Range Transportation Plan (LRTP)— the statewide plan that provides a blueprint and vision for the state's future transportation system over the next 25 years.

#### LEARN MORE AT OUR PUBLIC MEETINGS

Review the LRTP update with plan staff and provide your input.

#### NEAREST IN-PERSON MEETING:



#### FLAGSTAFF

Flagstaff Aquaplex 1702 N Fourth St, Flagstaff March 8, 2023, 5:30 – 7 p.m.



Drive Time: 3.5 hours



Drive Distance: 208 miles



#### **Driving Directions:**

From Kaibab, take Pipe Spring Rd South, turn left on SR 389 East Turn right onto Main St, turn right onto US 89 South Turn left onto Fourth St The destination is on the right

#### OTHER MEETING OPTIONS:

#### PHOENIX

GateWay Community College 108 N 40th St, Phoenix February 28, 2023, 5:30 – 7 p.m

#### TUCSON

Donna R. Liggans Recreation Center 2160 N 6th Ave, Tucson March 2, 2023, 5:30 – 7 p.m.

#### VIRTUAL MEETING

March 9, 2023, 6 – 7:30 p.m. https://bit.ly/ADOTLRTPVirtual

#### **TELEPHONE TOWN HALL**

March 22, 2023, 6 - 7 p.m. https://bit.ly/ADOTLRTPtth



#### MORE DETAILS

- Scan the QR code
- Visit adot2050plan.com

#### CAN'T ATTEND?

Provide comments through March 31:

Email: LRTP@azdot.gov | Phone: 855.712.8530 | Website: adot2050plan.com

Mail: Attn: ADOT LRTP, 1655 W. Jackson St. MD126F, Phoenix, AZ 85007

Pursuant to Title VI of the Civil Rights Act of 1964, the Americans with Disabilities Act (ADA) and other nondiscrimination laws and authorities, ADDI does not discriminate on the basis of race, color, national origin, see, age, or disability. Persons who require a reasonable accommodation based on language or disability should contact Nancy Becerra at 623,693,7441 or NGBecerra@asdoc.gov. Requests should be made as early as possible to ensure the State has an opportunity to address the accommodation.

De acuerdo con el TÁtulo VI de la Ley de Derechos Civiles de 1964, la Ley de Estadounidenses con Discapacidades (ADA por sus siglas en inglÁ©s) y otras normas y leyes antidiscriminatorias, el Departamento de Transporte de Arizona (ADOT) no discrimina por motivos de raza, color, origen nacional, sexo, edad o discapacidad. Personas que requieren assistencia (dentro de lo razonable) ya sea por el idioma o por discapacidad deben ponerse en contecto con Nancy Becerra al 623.695.7411.0 en NGBecerra@azdot.gov. Las solucitudes deben hacerse lo máis pronto posible para esegurar que el equipo encargado del proyecto tenga la oportunidad de hacer los arregios necesarios.



#### Navajo Nation

The Arizona Department of Transportation (ADOT) is seeking your feedback on transportation priorities for the 2050 Long Range Transportation Plan (LRTP)—the statewide plan that provides a blueprint and vision for the state's future transportation system over the next 25 years.

#### LEARN MORE AT OUR PUBLIC MEETINGS

Review the LRTP update with plan staff and provide your input.

#### NEAREST IN-PERSON MEETING:



#### FLAGSTAFF

Flagstaff Aquaplex 1702 N Fourth St, Flagstaff March 8, 2023, 5:30 – 7 p.m.



Drive Time: 3.5 hours



Drive Distance: 185 miles



#### **Driving Directions:**

From Window Rock, take SR 264 West, turn left on Indian Rd 12 Take I-40 West to Exit 201 for US 180 West, turn right Turn left onto US 89 South, turn left onto Fourth St The destination is on the left

#### OTHER MEETING OPTIONS:

#### PHOENIX

GateWay Community College 108 N 40th St, Phoenix February 28, 2023, 5:30 – 7 p.m

#### TUCSON

Donna R. Liggans Recreation Center 2160 N 6th Ave, Tucson March 2, 2023, 5:30 – 7 p.m.

#### VIRTUAL MEETING

March 9, 2023, 6 – 7:30 p.m. https://bit.ly/ADOTLRTPVirtual

#### **TELEPHONE TOWN HALL**

March 22, 2023, 6 - 7 p.m. https://bit.ly/ADOTLRTPtth



#### MORE DETAILS

- Scan the QR code
- Visit adot2050plan.com

#### CAN'T ATTEND?

Provide comments through March 31:

Email: LRTP@azdot.gov | Phone: 855.712.8530 | Website: adot2050plan.com

Mail: Attn: ADOT LRTP, 1655 W. Jackson St. MD126F, Phoenix, AZ 85007

Pursuant to Title VI of the Civil Rights Act of 1964, the Americans with Disabilities Act (ADA) and other nondiscrimination laws and authorities, ADOT does not discriminate on the basis of race, color, national origin, sex, age, or disability. Persons who require a reasonable accommodation based on language or disability should contact Nancy Becern at 32.593.7410 or NGBecern@Assot.gov. Requests should be made as early as possible to ensure the State has an opportunity to a defines the accommodation.

De acuerdo con el TÁtulo VI de la Ley de Derechos Civiles de 1964, la Ley de Estadounidenses con Discapacidades (ADA por sus siglas en inglÁ©s) y otras normas y leyes antidiscriminatorias, el Departamento de Transporte de Arizona (ADOT) no discrimina por motivos de raza, color, origen nacional, sexo, edad o discapacidad. Personas que requieren asistencia (dentro de lo razonable) ya sea por el idioma o por disca-pacidad deben ponerse en contacto con Nancy Becerra al 623.693.7411 o en NGBecerra@azdot.gov. Las solicitudes deben hacerse lo máis pronto posible para asegurar que el equipo encargado del proyecto tenga la oportunidad de hacer los arreglos necesarios.



#### Pascua Yaqui Tribe

The Arizona Department of Transportation (ADOT) is seeking your feedback on transportation priorities for the 2050 Long Range Transportation Plan (LRTP)—the statewide plan that provides a blueprint and vision for the state's future transportation system over the next 25 years.

#### LEARN MORE AT OUR PUBLIC MEETINGS

Review the LRTP update with plan staff and provide your input.

#### NEAREST IN-PERSON MEETING:



#### THICSON

Donna R. Liggans Recreation Center 2160 N 6th Ave, Tucson March 2, 2023, 5:30 – 7 p.m.



Drive Time: 40 minutes



Drive Distance: 15 miles



#### **Driving Directions:**

From Valencia Rd/Camino De Oeste, take Valencia Rd East, Take I-19 North and merge onto I-10 West Take Exit 257 for Speedway Blvd and turn right Turn left onto 6<sup>th</sup> Ave, the destination is on the right

#### OTHER MEETING OPTIONS:

#### PHOENIX

GateWay Community College 108 N 40th St, Phoenix February 28, 2023, 5:30 – 7 p.m

#### FLAGSTAFF

Flagstaff Aquaplex 1702 N Fourth St, Flagstaff March 8, 2023, 5:30 – 7 p.m.

#### VIRTUAL MEETING

March 9, 2023, 6 – 7:30 p.m. https://bit.ly/ADOTLRTPVirtual

#### TELEPHONE TOWN HALL

March 22, 2023, 6 – 7 p.m. https://bit.ly/ADOTLRTPtth



#### MORE DETAILS

- Scan the QR code
- Visit adot2050plan.com

#### CAN'T ATTEND?

Provide comments through March 31:

Email: LRTP@azdot.gov | Phone: 855.712.8530 | Website: adot2050plan.com

Mail: Attn: ADOT LRTP, 1655 W. Jackson St. MD126F, Phoenix, AZ 85007

Pursuant to Title VI of the Civil Rights Act of 1964, the Americans with Disabilities Act (ADA) and other nondiscrimination Taws and authorities, ADOT does not discriminate on the basis of race, color, national origin, see, age, or disability. Persons who require a reasonable accommodation based on language or disability should contact Nancy Becerra at 623-653-7410 or N@Becerra#Bazotte.co. Requests should be made as early as ossible to ensure the State has an opportunity to a oddress the accommodation.

De acuerdo con el Tátulo VI de la Ley de Derechos Civiles de 1964, la Ley de Estadounidenses con Discapacidades (ADA por sus siglas en inglá©s) y otras normas y leyes antidiscriminatorias, el Departamento de Transporte de Arizona (ADOT) no discrimina por motivos de raza, color, origen nacional, sexo, edad o discapacidad. Personas que requieren asistencia (dentro de lo razonable) ya sea por el idioma o por disca-pacidad deben ponerse en contacto con Nancy Becerra al 623.693.7411 o en NGBecerra@azdot.gov. Las solicitudes deben hacerse lo máis pronto posible para asegurar que el equipo encargado del proyecto tenga la oportunidad de hacer los arregios necesarios.



#### Pueblo of Zuni

The Arizona Department of Transportation (ADOT) is seeking your feedback on transportation priorities for the 2050 Long Range Transportation Plan (LRTP)—the statewide plan that provides a blueprint and vision for the state's future transportation system over the next 25 years.

#### LEARN MORE AT OUR PUBLIC MEETINGS

Review the LRTP update with plan staff and provide your input.

#### NEAREST IN-PERSON MEETING:



#### FLAGSTAFF

Flagstaff Aquaplex 1702 N Fourth St, Flagstaff March 8, 2023, 5:30 – 7 p.m.



Drive Time: 3.5 hours



Drive Distance: 176 miles



#### **Driving Directions:**

From Zuni, take NM 53 West, turn right onto Northwell Rd Turn right onto US 191 North, turn left onto Indian Rd 2030 Turn right onto Indian Rte 2015, turn left onto Navajo Rd Take I-40 West, take Exit 201 for US 180 West, turn right Turn right onto US 89 South, turn left onto Fourth St The destination is on the right

#### OTHER MEETING OPTIONS:

#### PHOENIX

GateWay Community College 108 N 40th St, Phoenix February 28, 2023, 5:30 – 7 p.m

#### TUCSON

Donna R. Liggans Recreation Center 2160 N 6th Ave, Tucson March 2, 2023, 5:30 – 7 p.m.

#### VIRTUAL MEETING

March 9, 2023, 6 – 7:30 p.m. https://bit.ly/ADOTLRTPVirtual

#### **TELEPHONE TOWN HALL**

March 22, 2023, 6 - 7 p.m. https://bit.ly/ADOTLRTPtth



#### MORE DETAILS

- Scan the QR code
- Visit adot2050plan.com

#### CAN'T ATTEND?

Provide comments through March 31:

Email: LRTP@azdot.gov | Phone: 855.712.8530 | Website: adot2050plan.com

Mail: Attn: ADOT LRTP, 1655 W. Jackson St. MD126F, Phoenix, AZ 85007

Pursuant to Title VI of the Civil Rights Act of 1964, the Americans with Disabilities Act (ADA) and other nondiscrimination Taws and authorities, ADDT does not discriminate on the basis of race, color, national origin, sex, age, or disability. Persons who require a reasonable accommodation based on language or disability should contact Nancy Becerra at 632.693.7411 or NGBecerra@acade.cov. Requests should be made as early as possible to ensure the State has an opportunity to address the accommodation.

De acuerdo con el Tâtulo VI de la Ley de Derechos Civiles de 1964, la Ley de Estadounidenses con Discapacidades (ADA por sus siglas en inglâ®s) y otras normas y leyes antidiscriminatorias, el Departamento de Transporte de Arizona (ADOT) no discrimina por motivos de raza, color, origen nacional, sexo, edad o discapacidad. Personas que requieren asistencia (dentro de lo razonable) ya sea por el idioma o por disca-pacidad deben ponerse en contacto con Nancy Becerra al 623.695.7411.0 en NGBecerra@azdot.gov. Las solicitudes deben hacerse lo mâis pronto posible para esegurar que el equipo encargado del proyecto tenga la oportunidad de hacer los arregios necesarios.



### San Carlos Apache Tribe

The Arizona Department of Transportation (ADOT) is seeking your feedback on transportation priorities for the 2050 Long-Range Transportation Plan (LRTP) – the statewide plan that provides a blueprint and vision for the state's future transportation system over the next 25 years.

#### LEARN MORE AT OUR PUBLIC MEETINGS

Review the LRTP update with plan staff and provide your input.

#### NEAREST IN-PERSON MEETING:



### PHOENIX

GateWay Community College 108 N 40th St, Phoenix February 28, 2023, 5:30 – 7 p.m



Drive Time: 2.25 hours



Drive Distance: 105 miles



#### **Driving Directions:**

From San Carlos, use Aravaipa Rd East, turn left onto San Carlos Ave Turn left onto Indian Rd 6, turn right onto US 70 West Take Exit 176B for SR 101 North, take Exit 51A for SR 202 West Take Exit 4 for Van Buren/52<sup>nd</sup> St, turn left onto Van Buren St The destination is on the left

#### OTHER MEETING OPTIONS:

#### TUCSON

Donna R. Liggans Recreation Center 2160 N 6th Ave, Tucson March 2, 2023, 5:30 – 7 p.m.

#### FLAGSTAFF

Flagstaff Aquaplex 1702 N Fourth St, Flagstaff March 8, 2023, 5:30 – 7 p.m.

#### VIRTUAL MEETING

March 9, 2023, 6 – 7:30 p.m. https://bit.ly/ADOTLRTPVirtual

#### **TELEPHONE TOWN HALL**

March 22, 2023, 6 - 7 p.m. https://bit.ly/ADOTLRTPtth



#### MORE DETAILS

- Scan the QR code
- Visit adot2050plan.com

#### CAN'T ATTEND?

Provide comments through March 31:

Email: LRTP@azdot.gov | Phone: 855.712.8530 | Website: adot2050plan.com

Mail: Attn: ADOT LRTP, 1655 W. Jackson St. MD126F, Phoenix, AZ 85007

Pursuant to Title VI of the Civil Rights Act of 1964, the Americans with Disabilities Act (ADA) and other nondiscrimination laws and authorities, ADDT does not discriminate on the basis of race, color, national origin, sex, age, or disability. Persons who require a reasonable accommodation based on language or disability should contact Nancy Becerra at 623,693,7441 or NGBecerra@asdoc.gov. Requests should be made as early as possible to ensure the State has an opportunity to address the accommodation.

De ecuerdo con el TÁtulo VI de la Ley de Derechos Civiles de 1964, la Ley de Estadounidenses con Discapacidades (ADA por sus siglas en inglÁDs) y otras normas y leyes antidiscriminatorias, el Departamento de Transporte de Arizona (ADOT) no discrimina por motivos de raza, color, origen nacional, sexo, edad o discapacidad. Personas que requieren assistencia (dentro de lo razonable) ya sea por el idioma o por disca-pacidad deben ponerse en contacto con Nancy Becerra al 623.695.7411 o en NGBecerra@azdot.gov. Las solicitudes deben hacerse lo mÁis pronto posible para segurar que el equipo encargado del proyecto tenga la oportunidad de hacer los arregios



### San Juan Southern Paiute Tribe

The Arizona Department of Transportation (ADOT) is seeking your feedback on transportation priorities for the 2050 Long Range Transportation Plan (LRTP)—the statewide plan that provides a blueprint and vision for the state's future transportation system over the next 25 years.

#### LEARN MORE AT OUR PUBLIC MEETINGS

Review the LRTP update with plan staff and provide your input.

#### NEAREST IN-PERSON MEETING:



#### FLAGSTAFF

Flagstaff Aquaplex 1702 N Fourth St, Flagstaff March 8, 2023, 5:30 – 7 p.m.



Drive Time: 1.75 hours



Drive Distance: 76 miles



**Driving Directions:** 

From Tuba City, take US 160 West, turn left onto US 89 South Turn left onto Fourth St The destination will be on the right

#### OTHER MEETING OPTIONS:

#### PHOENIX

GateWay Community College 108 N 40th St, Phoenix February 28, 2023, 5:30 – 7 p.m

#### TUCSON

Donna R. Liggans Recreation Center 2160 N 6th Ave, Tucson March 2, 2023, 5:30 – 7 p.m.

#### VIRTUAL MEETING

March 9, 2023, 6 – 7:30 p.m. https://bit.ly/ADOTLRTPVirtual

#### TELEPHONE TOWN HALL

March 22, 2023, 6 – 7 p.m. https://bit.ly/ADOTLRTPtth

#### MORE DETAILS

- Scan the QR code
- Visit adot2050plan.com

#### CAN'T ATTEND?

Provide comments through March 31:

Email: LRTP@azdot.gov | Phone: 855.712.8530 | Website: adot2050plan.com

Mail: Attn: ADOT LRTP, 1655 W. Jackson St. MD126F, Phoenix, AZ 85007

Pursuant to Title VI of the Civil Rights Act of 1964, the Americans with Disabilities Act (ADA) and other nondiscrimination laws and authorities, ADOT does not discriminate on the basis of race, color, national origin, sex, age, or disability. Persons who require a reasonable accommodation based on language or disability should contact Nancy Becerra at 623.693.7411 or NGBecerra@azdot.gov. Requests should be made as early as possible to ensure the State has an opportunity to address the accommodation.

De acuerdo con el TÁtulo VI de la Ley de Derechos Civiles de 1964, la Ley de Estadounidenses con Discapacidades (ADA por sus siglas en inglÁ©s) y otras normas y leyes antidiscriminatorias, el Departamento de Transporte de Arizona (ADOT) no discrimina por motivos de raza, color, origen nacional, sexo, edad o discapacidad. Personas que requieren asistencia (dentro de lo razonable) ya sea por el idioma o por disca-pacidad deben ponerse en contacto con Nancy Becerra al 623.693.7411 o en NGBecerra@azdot.gov. Las solicitudes deben hacerse lo mÃis pronto posible para asequa que el equipo encargado del proyecto tenga la oportunidad de hacer los arregios necesarios.



### Salt River Pima-Maricopa Indian Community

The Arizona Department of Transportation (ADOT) is seeking your feedback on transportation priorities for the 2050 Long-Range Transportation Plan (LRTP) – the statewide plan that provides a blueprint and vision for the state's future transportation system over the next 25 years.

#### LEARN MORE AT OUR PUBLIC MEETINGS

Review the LRTP update with plan staff and provide your input.

#### NEAREST IN-PERSON MEETING:



### PHOENIX

GateWay Community College 108 N 40th St, Phoenix February 28, 2023, 5:30 – 7 p.m



Drive Time: 30 minutes



Drive Distance: 7 miles



#### **Driving Directions:**

From the Two Waters facility, take Longmore Rd South
Turn right onto Thomas Rd, take SR 101 South
Take Exit 51 for SR 202 West
Take Exit 4 for Van Buren St/52nd St, turn left onto Van Buren St
The destination is on the right

#### OTHER MEETING OPTIONS:

#### TUCSON

Donna R. Liggans Recreation Center 2160 N 6th Ave, Tucson March 2, 2023, 5:30 – 7 p.m.

#### FLAGSTAFF

Flagstaff Aquaplex 1702 N Fourth St, Flagstaff March 8, 2023, 5:30 – 7 p.m.

#### VIRTUAL MEETING

March 9, 2023, 6 – 7:30 p.m. https://bit.ly/ADOTLRTPVirtual

#### **TELEPHONE TOWN HALL**

March 22, 2023, 6 - 7 p.m. https://bit.ly/ADOTLRTPtth



#### MORE DETAILS

- Scan the QR code
- Visit adot2050plan.com

#### CAN'T ATTEND?

Provide comments through March 31:

Email: LRTP@azdot.gov | Phone: 855.712.8530 | Website: adot2050plan.com

Mail: Attn: ADOT LRTP, 1655 W. Jackson St. MD126F, Phoenix, AZ 85007

Pursuant to Title VI of the Civil Rights Act of 1964, the Americans with Disabilities Act (ADA) and other nondiscrimination laws and authorities, ADDI does not discriminate on the basis of race, color, national origin, sex, age, or disability. Persons who require a reasonable accommodation based on language or disability should contact Nancy Becerra at 623.693.7411 or NGBecerra@azdot.gov. Requests should be made as early as possible to ensure the State has an opportunity to address the accommodation.

De acuerdo con el TÁtulo VI de la Ley de Derechos Civiles de 1964, la Ley de Estadounidenses con Discapacidades (ADA por sus siglas en inglÁ©s) y otras normas y leyes antidiscriminatorias, el Departamento de Transporte de Arizona (ADOT) no discrimina por motivos de raza, color, origen nacional, sexo, edad o discapacidad. Personas que requieren asistencia (dentro de lo razonable) ya sea por el idioma o por disca-pacidad deben ponerse en contacto con Nancy Becerra al 623,693,7411 o en NGBecerra@azdot.gov. Las solicitudes deben hacerse lo mÁis pronto posible para asegurar que el equipo encargado del proyecto tenga la oportunidad de hacer los arregios necesarios.



### Tohono O'odham Nation

The Arizona Department of Transportation (ADOT) is seeking your feedback on transportation priorities for the 2050 Long Range Transportation Plan (LRTP)—the statewide plan that provides a blueprint and vision for the state's future transportation system over the next 25 years.

#### LEARN MORE AT OUR PUBLIC MEETINGS

Review the LRTP update with plan staff and provide your input.

#### NEAREST IN-PERSON MEETING:





Drive Time: 1.5 hours



Drive Distance: 63 miles



Donna R. Liggans Recreation Center 2160 N 6th Ave, Tucson March 2, 2023, 5:30 – 7 p.m.



Driving Directions:
From Sells, take SR 86 East to I-19 North
Merge onto I-10 West, take Exit 257 for Speedway Blvd, turn right
Turn left onto 6th Ave

The destination will be on the right

#### OTHER MEETING OPTIONS:

#### PHOENIX

GateWay Community College 108 N 40th St, Phoenix February 28, 2023, 5:30 – 7 p.m

#### FLAGSTAFF

Flagstaff Aquaplex 1702 N Fourth St, Flagstaff March 8, 2023, 5:30 – 7 p.m.

#### VIRTUAL MEETING

March 9, 2023, 6 – 7:30 p.m. https://bit.ly/ADOTLRTPVirtual

#### TELEPHONE TOWN HALL

March 22, 2023, 6 - 7 p.m. https://bit.ly/ADOTLRTPtth



#### MORE DETAILS

- Scan the QR code
- Visit adot2050plan.com

#### CAN'T ATTEND?

Provide comments through March 31:

Email: LRTP@azdot.gov | Phone: 855.712.8530 | Website: adot2050plan.com

Mail: Attn: ADOT LRTP, 1655 W. Jackson St. MD126F, Phoenix, AZ 85007

Pursuant to Title VI of the Civil Rights Act of 1964, the Americans with Disabilities Act (ADA) and other nondiscrimination Taws and authorities, ADOT does not discriminate on the basis of race, color, national origin, see, age, or disability. Persons who require a reasonable accommodation based on language or disability should contact Nancy Becera at 63.693.7410 n NGBecera@Bastot.gov. Requests should be made as early as consider to ensure the State has an opportunity to address the accommodation.

De acuerdo con el TÁtulo VI de la Ley de Derechos Civiles de 1964, la Ley de Estadounidenses con Discapacidades (ADA por sus siglas en inglÁ©s) y otras normas y leyes antidiscriminatorias, el Departamento de Transporte de Arizona (ADOT) no discrimina por motivos de raza, color, origen nacional, sexo, edad o discapacidad. Personas que requieren asistencia (dentro de lo razonable) ya sea por el idioma o por disca-pacidad deben ponerse en contacto con Nancy Becerra al 623.695.7411 o en NGBecerra@azdot.gov. Las solicitudes deben hacerse lo mÃis pronto posible para asequiar que el equipo encargado del proyecto tenga la oportunidad de hacer los arregios necesarios.



### **Tonto Apache Tribe**

The Arizona Department of Transportation (ADOT) is seeking your feedback on transportation priorities for the 2050 Long-Range Transportation Plan (LRTP) – the statewide plan that provides a blueprint and vision for the state's future transportation system over the next 25 years.

#### LEARN MORE AT OUR PUBLIC MEETINGS

Review the LRTP update with plan staff and provide your input.

#### NEAREST IN-PERSON MEETING:



#### PHOENIX

GateWay Community College 108 N 40th St, Phoenix February 28, 2023, 5:30 – 7 p.m



Drive Time: 1.5 hours



Drive Distance: 83 miles



#### **Driving Directions:**

From Payson, take SR 87 South to SR 202 West
Take Exit 4 for Van Buren St/52<sup>nd</sup> St, turn left onto Van Buren St
The destination is on the left

#### OTHER MEETING OPTIONS:

#### TUCSON

#### Donna R. Liggans Recreation Center 2160 N 6th Ave, Tucson March 2, 2023, 5:30 – 7 p.m.

#### FLAGSTAFF

Flagstaff Aquaplex 1702 N Fourth St, Flagstaff March 8, 2023, 5:30 – 7 p.m.

#### VIRTUAL MEETING

March 9, 2023, 6 – 7:30 p.m. https://bit.ly/ADOTLRTPVirtual

#### **TELEPHONE TOWN HALL**

March 22, 2023, 6 - 7 p.m. https://bit.ly/ADOTLRTPtth



#### MORE DETAILS

- Scan the QR code
  - Visit adot2050plan.com

#### CAN'T ATTEND?

Provide comments through March 31:

Email: LRTP@azdot.gov | Phone: 855.712.8530 | Website: adot2050plan.com

Mail: Attn: ADOT LRTP, 1655 W. Jackson St. MD126F, Phoenix, AZ 85007

Pursuant to Title VI of the Civil Rights Act of 1964, the Americans with Disabilities Act (ADA) and other nondiscrimination laws and authorities, ADOT does not discriminate on the basis of race, color, national origin, sex, age, or disability. Persons who require a reasonable accommodation based on larguage or disability should contact Nancy Becera at 63,653,7410 or NGBecera Pagadot.cov., Requests should be made as early as possible to ensure the State has an opportunity to address the accommodation.

De acuerdo con el TÁtulo VI de la Ley de Derechos Civiles de 1964, la Ley de Estadounidenses con Discapacidades (ADA por sus siglas en inglÁ©s) y otras normas y leyes antidiscriminatorias, el Departamento de Transporte de Arizona (ADOT) no discrimina por motivos de raza, color, origen nacional, sexo, edad o discapacidad. Personas que requieren asistencia (dentro de lo razonable) ya sea por el idioma o por disca-pacidad deben ponerse en contacto con Nancy Becerra al 623.693.74110 en NGBecerra@azdot.gov. Las solicitudes deben hacerse lo mÁis pronto posible para asegurar que el equipo encargado del proyecto tenga la oportunidad de hacer los arregios necesarios.



### White Mountain Apache Tribe

The Arizona Department of Transportation (ADOT) is seeking your feedback on transportation priorities for the 2050 Long Range Transportation Plan (LRTP)—the statewide plan that provides a blueprint and vision for the state's future transportation system over the next 25 years.

#### LEARN MORE AT OUR PUBLIC MEETINGS

Review the LRTP update with plan staff and provide your input.

#### **NEAREST IN-PERSON MEETING:**



### FLAGSTAFF

Flagstaff Aquaplex 1702 N Fourth St, Flagstaff March 8, 2023, 5:30 – 7 p.m.



Drive Time: 3 hours



Drive Distance: 168 miles



**Driving Directions:** 

From Whiteriver, take SR 73 North
Turn left onto SR 260 West, turn right onto Porter Mountain Rd
Turn left onto Hopi Dr to I-40 West
Take Exit 201 for US 180 West, turn right
Turn left onto US 89 South, turn left onto Fourth St
The destination will be on the right

#### OTHER MEETING OPTIONS:

#### PHOENIX

GateWay Community College 108 N 40th St, Phoenix February 28, 2023, 5:30 – 7 p.m

#### TUCSON

Donna R. Liggans Recreation Center 2160 N 6th Ave, Tucson March 2, 2023, 5:30 – 7 p.m.

#### VIRTUAL MEETING

March 9, 2023, 6 – 7:30 p.m. https://bit.ly/ADOTLRTPVirtual

#### TELEPHONE TOWN HALL

March 22, 2023, 6 - 7 p.m. https://bit.ly/ADOTLRTPtth



#### MORE DETAILS

- Scan the QR code
- Visit adot2050plan.com

#### CAN'T ATTEND?

Provide comments through March 31:

Email: LRTP@azdot.gov | Phone: 855.712.8530 | Website: adot2050plan.com

Mail: Attn: ADOT LRTP, 1655 W. Jackson St. MD126F, Phoenix, AZ 85007

Pursuant to Title VI of the Civil Rights Act of 1964, the Americans with Disabilities Act (ADA) and other nondiscrimination laws and authorities, ADDI does not discriminate on the basis of race, color, national origin, sex, age, or disability. Persons who require a reasonable accommodation based on language or disability should contact Nancy Becerra at 623.693.7441 or NGBecerra@exdot.gov. Requests should be made as early as possible to ensure the State has an apportunity to address the accommodation.

De acuerdo con el TÁtulo VI de la Ley de Derechos Civiles de 1964, la Ley de Estadounidenses con Discapacidades (ADA por sus siglas en inglÁ©s) y otras normas y leyes antidiscriminatorias, el Departamento de Transporte de Arizona (ADOT) no discrimina por motivos de raza, color, origen nacional, sexo, edad o discapacidad. Personas que requieren asistencia (dentro de lo razonable) ya sea por el idioma o por disca-pacidad deben ponerse en contacto con Nancy Becerra al 623.695.7411 o en NGBecerra@azdot.gov. Las solicitudes deben hacerse lo mÁis pronto posible para segurar que el equipo encargado del proyecto tenga la oportunidad de hacer los arregios



### Yavapai-Apache Tribe

The Arizona Department of Transportation (ADOT) is seeking your feedback on transportation priorities for the 2050 Long Range Transportation Plan (LRTP)—the statewide plan that provides a blueprint and vision for the state's future transportation system over the next 25 years.

#### LEARN MORE AT OUR PUBLIC MEETINGS

Review the LRTP update with plan staff and provide your input.

#### **NEAREST IN-PERSON MEETING:**



#### FLAGSTAFF

Flagstaff Aquaplex 1702 N Fourth St, Flagstaff March 8, 2023, 5:30 – 7 p.m.



Drive Time: 1 hour



Drive Distance: 58 miles



#### **Driving Directions:**

From Camp Verde, take Montezuma Castle Hwy North to I-17 North Take Exit 340A for I-40 East, take Exit 198 for Butler Ave, turn right Turn left onto Fourth St, the destination is on the right

#### OTHER MEETING OPTIONS:

#### PHOENIX

GateWay Community College 108 N 40th St, Phoenix February 28, 2023, 5:30 – 7 p.m

#### TUCSON

Donna R. Liggans Recreation Center 2160 N 6th Ave, Tucson March 2, 2023, 5:30 – 7 p.m.

#### VIRTUAL MEETING

March 9, 2023, 6 – 7:30 p.m. https://bit.ly/ADOTLRTPVirtual

#### **TELEPHONE TOWN HALL**

March 22, 2023, 6 - 7 p.m. https://bit.ly/ADOTLRTPtth



#### MORE DETAILS

- Scan the QR code
- Visit adot2050plan.com

#### CAN'T ATTEND?

Provide comments through March 31:

Email: LRTP@azdot.gov | Phone: 855.712.8530 | Website: adot2050plan.com

Mail: Attn: ADOT LRTP, 1655 W. Jackson St. MD126F, Phoenix, AZ 85007

Pursuant to Title VI of the Civil Rights Act of 1964, the Americans with Disabilities Act (ADA) and other nondiscrimination laws and authorities, ADDI does not discriminate on the basis of race, color, national origin, sex, age, or disability. Persons who require a reasonable accommodation based on language or disability should contact Nancy Becerra at 623.693.7411 or NGBecerra@azdot.gov. Requests should be made as early as possible to ensure the State has an opportunity to address the accommodation.

De acuerdo con el TÁtulo VI de la Ley de Derechos Civiles de 1964, la Ley de Estadounidenses con Discapacidades (ADA por sus siglas en inglÁ©s) y otras normas y leyes antidiscriminatorias, el Departamento de Transporte de Arizona (ADOT) no discrimina por motivos de raza, color, origen nacional, sexo, edad o discapacidad. Personas que requieren asistencia (dentro de lo razonable) ya sea por el idioma o por disca-pacidad deben ponerse en contacto con Nancy Becerra al 623.695.7411 o en NGBecerra@azdot.gov. Las solicitudes deben hacerse lo mÁis pronto posible para esegurar que el equipo encargado del proyecto tenga la oportunidad de hacer los arregios



ADOT

### Yavapai-Prescott Indian Tribe

The Arizona Department of Transportation (ADOT) is seeking your feedback on transportation priorities for the 2050 Long Range Transportation Plan (LRTP)—the statewide plan that provides a blueprint and vision for the state's future transportation system over the next 25 years.

#### LEARN MORE AT OUR PUBLIC MEETINGS

Review the LRTP update with plan staff and provide your input.

#### NEAREST IN-PERSON MEETING:



#### FLAGSTAFF

Flagstaff Aquaplex 1702 N Fourth St, Flagstaff March 8, 2023, 5:30 – 7 p.m.



Drive Time: 2 hours



Drive Distance: 98 miles



#### **Driving Directions:**

From Prescott, take SR 69 South, turn left onto SR 169 North Take I-17 North, take Exit 340A to I-40 East Take Exit 198 to Butler Ave, turn right, turn left onto Fourth St The destination is on the right

## OTHER MEETING OPTIONS:

#### PHOENIX

GateWay Community College 108 N 40th St, Phoenix February 28, 2023, 5:30 – 7 p.m

#### THICSON

Donna R. Liggans Recreation Center 2160 N 6th Ave, Tucson March 2, 2023, 5:30 – 7 p.m.

#### VIRTUAL MEETING

March 9, 2023, 6 - 7:30 p.m. https://bit.ly/ADOTLRTPVirtual

#### TELEPHONE TOWN HALL

March 22, 2023, 6 - 7 p.m. https://bit.ly/ADOTLRTPtth



#### MORE DETAILS

- 5can the QR code
- Visit adot 2050 plan.com

#### CAN'T ATTEND?

Provide comments through March 31:

Email: LRTP@azdot.gov | Phone: 855.712.8530 | Website: adot2050plan.com

Mail: Attn: ADOT LRTP, 1655 W. Jackson St. MD126F, Phoenix, AZ 85007

Pursuant to Title VI of the Chill Rights Act of 1964, the Americans with Disabilities Act (ADA) and other nondiscrimination laws and authorities, ADOT does not discriminate on the basis of race, color, national origin, use, age, or disability. Fercons who require a reasonable accommodation based on language or disability should contact Namoy Secrets at 623,695,7411 or NGSecens Seasonage and seasonage and

De acuerdo con el Tátulo VI de la Ley de Darechos Civiles de 1964, la Ley de Estadounidences con Discapacidade. (ADA por sus siglias en InglAØs) y citras normas y leyes entidiscriminatories, el Departamento de Transporte de Arbona (ADOT) no discrimina por motivos de racs, color, origen nacional, esco, edad o discapacidad. Personas que requieres asistencia (destro de lo reconable) ya sea por el bilosse o por disca-pacidad deben pomena en contacto con Nancy Becenta el 621.695.7411.0 en differente@acido.gov. Las collectudes deben hacema lo májo pronto positivo para segurar que el equipo encargado del proyecto tenga la oportunidad de hacer los arregios

#### Appendix G—Fact Sheets and Comment Forms

## Fact Sheets LRTP Vision Report Fact Sheet




Image 2 - LRTP Vision Report English-Language Fact Sheet




Image 1 - LRTP Vision Report Spanish-Language Fact Sheet

#### MAG/PAG Current Conditions



Image 3 - MAG/PAG Current Conditions English-Language Fact Sheet



Image 4 - MAG/PAG Current Conditions Spanish-Language Fact Sheet



Image 5 - IIJA/BIL Funding Analysis English-Language Fact Sheet


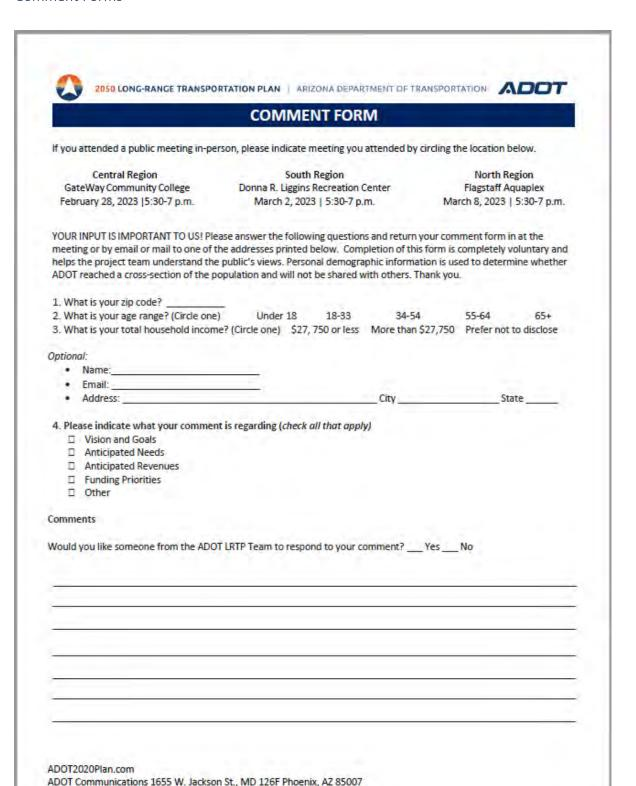


Image 6 - IIJA/BIL Funding Analysis Spanish-Language Fact Sheet









#### **FORMULARIO DE COMENTARIO**

Si asistió una reunión pública en persona, indique la reunión a la que asistió haciendo un círculo en el lugar a continuación.

**Region Central** February 28, 2023 | 5:30-7 p.m.

Región Sur GateWay Community College Donna R. Liggins Recreation Center March 2, 2023 | 5:30-7 p.m.

Región Norte Flagstaff Aquaplex March 8, 2023 | 5:30-7 p.m.

¡SUS SUGERENCIAS SON IMPORTANTES PARA NOSOTROS! Responda las siguientes preguntas y devuelva su formulario de comentarios en la reunión, por correo electrónico o postal a una de las direcciones impresas a continuación. Completar este formulario es completamente voluntario y ayuda al equipo del proyecto a comprender las opiniones del público. La información demográfica personal se usa para determinar si ADOT llegó a una muestra representativa de la población y no se compartirá con otros. Gracias.

	uál es su rango de edad? (Circula una opo uál es el ingreso total de su hogar? (Circu elar			
pcion	al:			
	Nombre:			
	Dirección Electronica:			
•	Dirección:		Ciudad	Estado
4. Ind	ique a qué se refiere su comentario (mo	arque todo lo que se aplique)		
	Vision y Metas			
	Necesidades anticipadas			
	Ingresos previstos			
	Prioridades de financiación			
	Otro			
-				
omen	tarios:			
omen	tarios:			
	tarios: staría que alguien del equipo del proyect	to ADOT LRTP respondiera a su	ı comentario? Si No	
		to ADOT LRTP respondiera a su	comentario? SiNo	_
		to ADOT LRTP respondiera a su	comentario? SiNo	
		o ADOT LRTP respondiera a su	comentario? Si No	
		o ADOT LRTP respondiera a su	ı comentario? Si No	
		o ADOT LRTP respondiera a su	ı comentario? Si No	5
		o ADOT LRTP respondiera a su	ı comentario? Si No _	
		o ADOT LRTP respondiera a su	ı comentario? Si No	-
		to ADOT LRTP respondiera a su	ı comentario? Si No	-
		to ADOT LRTP respondiera a su	ı comentario? Si No	
		to ADOT LRTP respondiera a su	comentario? Sí No	-
Le gus		to ADOT LRTP respondiera a su	comentario? Si No _	-,





ADOT

Public Meeting Presentation February 28 – March 31

ARIZONA DEPARTMENT OF TRANSPORTATION

Slide 1 - Presentation Introduction

## **Virtual Public Meeting**

## The meeting will begin shortly.

While you wait, we invite you to complete a voluntary survey to help ADOT understand who attends its public meetings and how the department can improve participation.

https://azdot.gov/LRTP-SelfID

## La Reunión Pública comenzará en breve.

Mientras espera, lo invitamos a completar una encuesta voluntaria para ayudar a ADOT a comprender quiénes asisten a sus reuniones públicas y como podrá mejorar la participación de miembros de minorías.

https://azdot.gov/LRTP-SelfIDSpanish

Slide 2 - Presentation Standby Message

#### ADOT

#### ADOT'S NONDISCRIMINATION NOTICE TO THE PUBLIC

The Arizona Department of Transportation (ADOT) hereby gives public notice that it is the Agency's policy to assure full compliance with Title VI of the Civil Rights Act of 1964, Title II of the Americans with Disabilities Act of 1990 (ADA), and other related authorities in all of its programs and activities.

ADOT's Title VI and ADA Programs require that no person shall, on the grounds of race, color, national origin, or disability, be excluded from participation in, be denied the benefits of, or be otherwise subjected to discrimination under any program or activity.

Any person, who believes his/her Title VI or ADA rights have been violated, may file a complaint. Any such complaint must be in writing and filed with the ADOT Civil Rights Office within one hundred eighty (180) days following the date of the alleged discriminatory occurrence. For additional information about ADOT's Civil Rights programs and the procedures to file a complaint contact ADOT Civil Rights Office via the information listed below:

ADOT Civil Rights Office 206 S. 17th Avenue, Mail Drop 155-A Phoenix, AZ 85007 602.712.8946 FAX 602.239.6257 CivilRightsOffice@azdot.gov

Danielle Valentine Title VI Coordinator DValentine@azdot.gov



2050 LONG-RANGE TRANSPORTATION PLAN | ARIZONA DEPARTMENT OF TRANSPORTATION



Slide 3 - ADOT Nondiscrimination Notice (English)

#### ADOT

### AVISO PÚBLICO DE LA LEY DE NO-DISCRIMINACIÓN DE ADOT

El Departamento de Transporte del Estado de Arizona (ADOT) informa al público que la agencia tiene como regla asegurar el cumplimiento de el Título VI de la Ley de los Derechos Civiles de 1964, del Título II de la Ley de ciudadanos Americanos con Discapacidades de 1990 (ADA) y otras normas relacionadas con todos sus programas y actividades.

Los programas del Título VI y ADA de ADOT exigen que a ninguna persona se le excluya de participar, se le nieguen beneficios o de ninguna otra manera sea sujeta a discriminación en ningún programa o actividad de ADOT por motivo de raza, color, país de origen, o discapacidad.

Cualquier persona que crea que se han violado sus derechos bajo el Título VI o el ADA, puede presentar una queja. Esta queja debe presentarse por escrito a la Oficina de Derechos Civiles de ADOT dentro de ciento ochenta (180) días a partir de la fecha en que se alega que ocurrió la discriminación. Para recibir más información sobre los programas de Derechos Civiles de ADOT y los procedimientos para presentar una queja, por favor póngase en contacto con la Oficina de Derechos Civiles de ADOT con la información que aparece abajo:

> ADOT Civil Rights Office 206 S. 17th Avenue, Mail Drop 155-A Phoenix, AZ 85007 602.712.8946, FAX 602.239.6257 CivilRightsOffice@azdot.gov

Danielle Valentine Title VI Coordinator DValentine@azdot.gov





#### **AUXILIARY AIDS AND SERVICES**

In compliance with Title II of the Americans with Disabilities Act (ADA), Section 504 of the Rehabilitation Act of 1973, the Arizona Department of Transportation (ADOT) does not discriminate against qualified individuals with disabilities on the basis of disability in its programs, services, and activities.

ADOT will make reasonable accommodations to ensure that individuals with disabilities have an equal opportunity to enjoy ADOT's programs, services, and activities.

If you require an accommodation please notify an ADOT staff member. For additional information or questions about ADOT's External ADA Program, please contact the Civil Rights Office at 602.712.8946.



2050 LONG-RANGE TRANSPORTATION PLAN | ARIZONA DEPARTMENT OF TRANSPORTATION



Slide 5 - Auxiliary Aids and Services Notice

#### ADOT

ARIZONA DEPARTMENT OF TRANSPORTATION

### Agenda

- · Purpose and Timeline
- · Vision and Goals
- · Needs and Revenue
- Public Involvement
- · Comments and Questions







ADOT

ARIZONA DEPARTMENT OF TRANSPORTATION

## Tonight's Presenters

- Jason James, ADOT LRTP Project Manager
- Scott Omer, Consulting Project Manager, WSP USA
- Scott Beck, Consulting Transportation Systems Manager, WSP USA
- Jessica Parks, Consulting Public Involvement Coordinator, WSP USA



2050 LONG-RANGE TRANSPORTATION PLAN | ARIZONA DEPARTMENT OF TRANSPORTATION ADDIT



Slide 7 - Panel of Speakers



### Overview





ADOT

ARIZONA DEPARTMENT OF TRANSPORTATION

### What is the Long-Range Transportation Plan (LRTP)?

- A policy document to guide future transportation decisions for the next 25 years.
- Identifies anticipated system needs, revenues and priorities.
- Does not identify specific projects.
- Updated every 5 years to reflect new conditions.



2050 LONG-RANGE TRANSPORTATION PLAN | ARIZONA DEPARTMENT OF TRANSPORTATION



Slide 9 - LRTP Description

ADOT

ARIZONA DEPARTMENT OF TRANSPORTATION

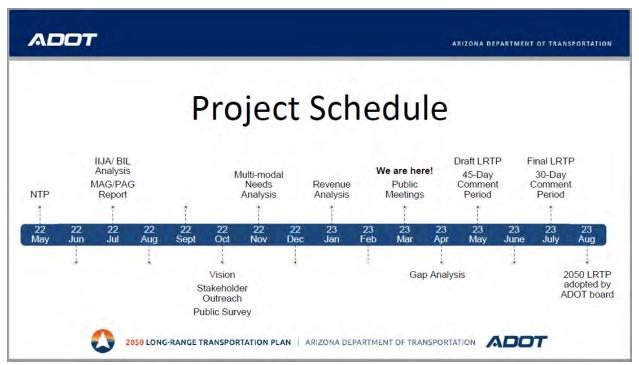
### Purpose of Tonight's Meeting

- Provide overview of the 2050 Long Range Transportation Plan vision, goals, needs and potential revenue.
- Provide opportunity for public to ask questions and make comments.






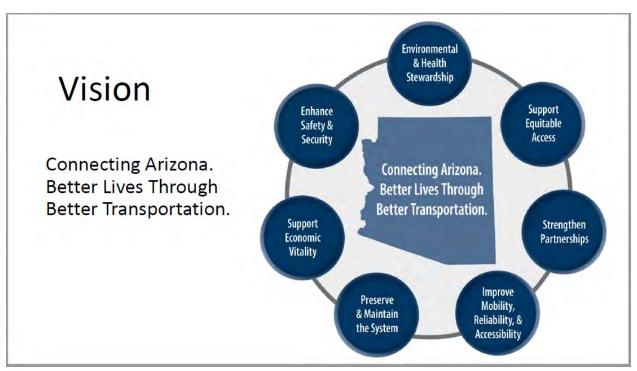




Slide 11 - Project Schedule

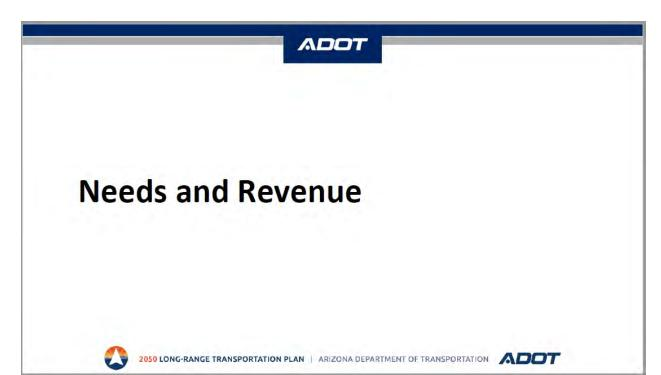


Slide 12 - Vision and Goals Title

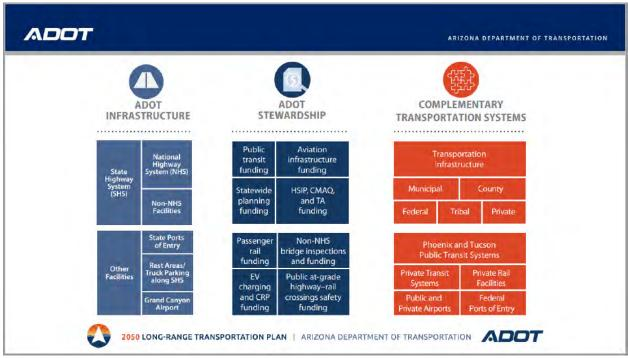


Slide 13 - LRTP Vision

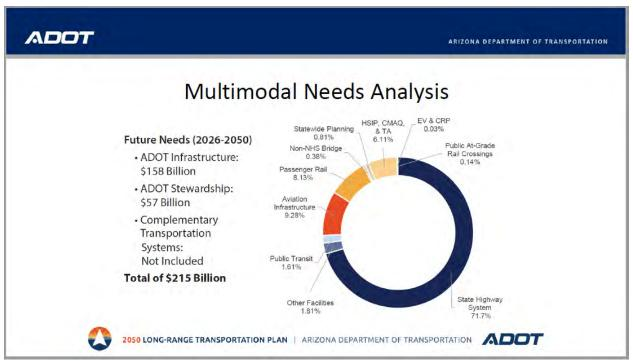




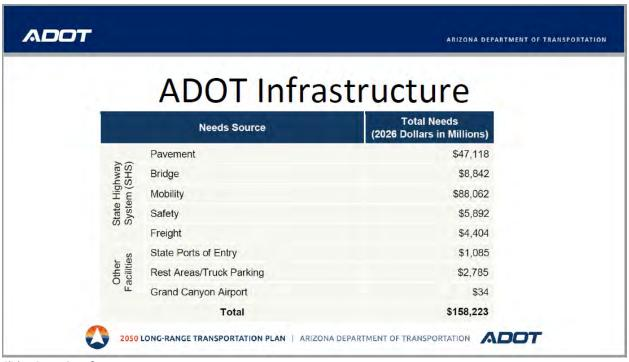
Slide 15 - Needs and Revenue Title



Slide 16 - ADOT Needs Graphics




Slide 17 - Multimodal Needs Analysis



Slide 18 - ADOT Infrastructure



Slide 19 - ADOT Stewardship



Slide 20 - Revenue Analysis Title



ARIZONA DEPARTMENT OF TRANSPORTATION

### **ADOT Funding Sources**


- Highway Revenue Fund (HURF)
  - Gas use taxes
  - Motor carrier taxes
  - MVD registration and other fees
- Federal Aid Highway Program
- Regional Area Road Fund (RARF)
  - Voter-approved sales tax in Maricopa County for transportation expires 12/31/25
- Infrastructure Investment & Jobs Act/Bipartisan Infrastructure Act (IIJA/BIL)



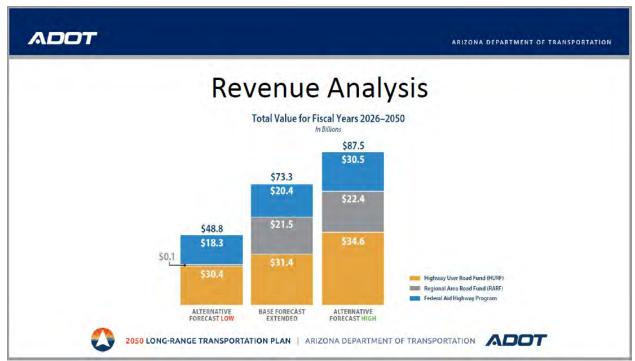
2050 LONG-RANGE TRANSPORTATION PLAN | ARIZONA DEPARTMENT OF TRANSPORTATION




Slide 21 - ADOT Funding Sources



Slide 22 - Revenue Analysis Explanation Graphic



Slide 23 - Revenue Analysis Forecast Breakdown



Slide 24 - Public Involvement Title

ADOT

ARIZONA DEPARTMENT OF TRANSPORTATION

### **Public Involvement**

- · ADOT seeking public and key stakeholder input in the development of the LRTP.
  - Stakeholder meetings (i.e. COG/MPO TAC meetings, 1:1 meetings with tribal partners, collaboration with MAG/PAG planning divisions)
  - Public survey
  - Public meetings
- Formal public comment period for draft and final LRTP document.



2050 LONG-RANGE TRANSPORTATION PLAN | ARIZONA DEPARTMENT OF TRANSPORTATION



Slide 25 - Public Involvement Overview

ADOT

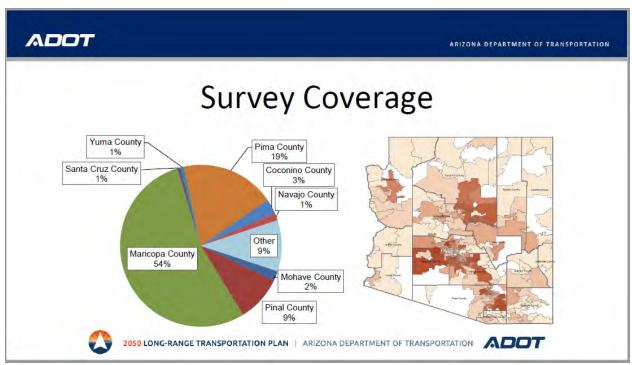
ARIZONA DEPARTMENT OF TRANSPORTATION

### **Public Survey**

- Conducted Oct. 2022-Jan. 2023
- · Sought the public's input on transportation goals and funding priorities
- · English and Spanish versions
- · Approximately 8k responses from a representative cross-section of Arizonans



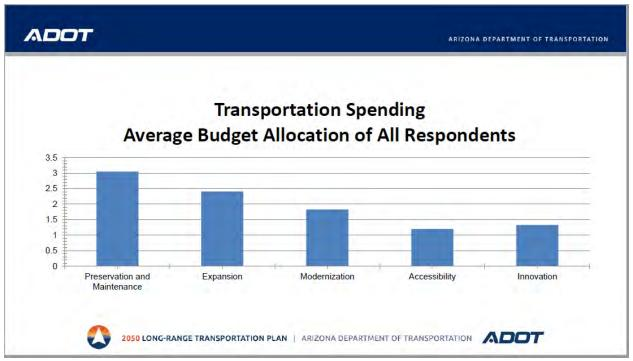




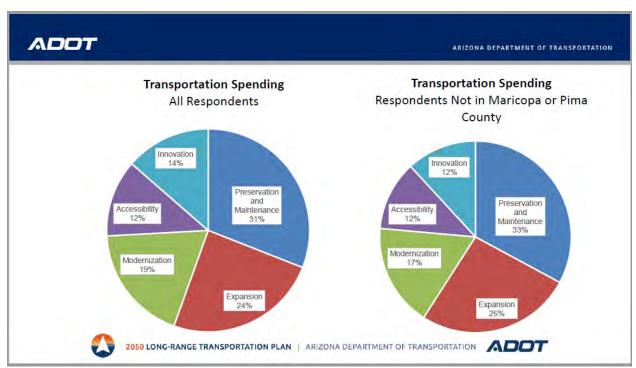
Slide 27 - Public Survey Coverage



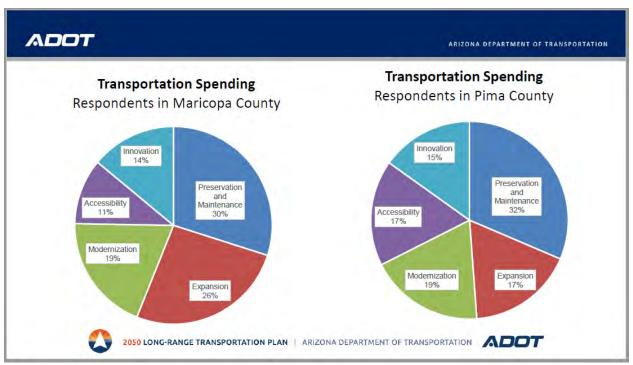
Slide 28 - Public Survey Funding Priorities



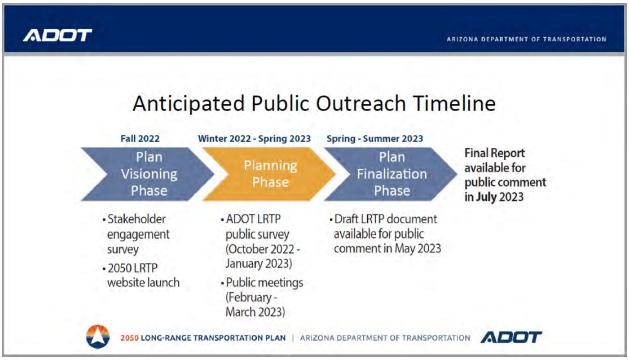
Slide 29 - Public Survey Transportation Spending



Slide 30 - Transportation Spending County Breakdown 1



Slide 31 - Transportation Spending County Breakdown 2



Slide 32 - Anticipated Public Outreach Timeline

ADOT

ARIZONA DEPARTMENT OF TRANSPORTATION

### **Public Comments**

Ways to provide comments through March 31:

- Tonight's meeting via written or verbal comment
- Online Comment Form: adot2050plan.com
- Email: LRTP@azdot.gov
- Phone: 855.712.8530
- Mail: Attn: ADOT LRTP, 1655 W. Jackson St., Room 179, MD 126F, Phoenix, AZ 85007



2050 LONG-RANGE TRANSPORTATION PLAN | ARIZONA DEPARTMENT OF TRANSPORTATION



Slide 33 - Public Comment Options

ADOT

ARIZONA DEPARTMENT OF TRANSPORTATION

### More Information

Project website: adot2050plan.com

- View virtual meeting presentation
- View final documents
- O Sign up for the mailing list to be notified of updates







### Thank you for attending!

For more information, to subscribe to email list or to watch recording of this presentation: adot2050plan.com



2050 LONG-RANGE TRANSPORTATION PLAN | ARIZONA DEPARTMENT OF TRANSPORTATION ADDT



Slide 35 - Thank You

Appendix I—Public Meeting Sign In Sheets





ADOT Long Range Transportation Plan Public Meeting / Reunión Publica

Tuesday, February 28, 2023

GateWay Community College

Completion of this sign-in sheet is completely voluntary and helps the project team keep an accurate record of meeting attendees. Under state law, any identifying information provided below will become part of the public and, as such, must be released to any individual upon request. Please print clearly. Llenar esta forma con sus datos es enteramente por su propia voluntad y ayuda al equipo del proyecto a mantener un registro veraz de los concurrentes a la reunión. Conforme a la ley estatal, datos que usted proporcione a continuación que lo puedan identificar personalmente pasarán a formar parte del registro público y, por lo tanto, se divulgarán previa solicitud. Por favor escriba con letra de imprenta, de manera legible.

Name / Nombre	Address / Domicilio	Email / Correo electrónico		earing? (You may check more than one) Idiencia? (Puede marcar más de uno)
CHARCES SELVENO	2209 N 16TH AVE PHOENIX, AZ 85007	CHUCH @ THENOISE, US	☐ Mailer / Correo ☐ Email / Correo electrónico ☐ Social Media / Redes sociales	<ul> <li>□ News media / Medios de comunicación</li> <li>□ Advertising (Radio/Newspaper) / Anuncio</li> <li>de radio o en el periódico</li> <li>□ Other / Otro</li> </ul>
Jim West	275 W. Juniper Ave #1219 Gilbert, Ariz 85233		☐ Mailer / Correo ☐ Email / Correo electrónico ☐ Social Media / Redes sociales	<ul> <li>□ News media / Medios de comunicación</li> <li>□ Advertising (Radio/Newspaper) / Anuncio</li> <li>de radio o en el periódico</li> <li>□ Other / Otro</li> </ul>
Dele Miller Pet Miller	7730 E Pasara Dr Scottsdale, AZ 25266	Amillererickengineering, com	☐ Mailer / Correo ☐ Email / Correo electrónico ☐ Social Media / Redes sociales	<ul> <li>□ News media / Medios de comunicación</li> <li>□ Advertising (Radio/Newspaper) / Anuncio</li> <li>de radio o en el periódico</li> <li>□ Other / Otro</li> </ul>
Katie Boligitz	515 W Riviera Dr Tempe 85282	Katherine boligitz @gmail.com	☐ Mailer / Correo  ☐ Email / Correo electrónico ☐ Social Media / Redes sociales	<ul> <li>□ News media / Medios de comunicación</li> <li>□ Advertising (Radio/Newspaper) / Anuncio</li> <li>de radio o en el periódico</li> <li>□ Other / Otro</li> </ul>
Myrna Bondor	16437 S. 34th St St. Phoeniy A7 89048	myrra. Dondor Egman to	☐ Mailer / Correo ☐ Email / Correo electrónico ☐ Social Media / Redes sociales	<ul> <li>□ News media / Medios de comunicación</li> <li>□ Advertising (Radio/Newspaper) / Anuncio</li> <li>de radio o en el periódico</li> <li>□ Other / Otro</li> </ul>
Didne E. Brown prigration		dbrown e arizonaping org	☐ Mailer / Correo ☐ Email / Correo electrónico ☐ Social Media / Redes sociales	<ul> <li>□ News media / Medios de comunicación</li> <li>□ Advertising (Radio/Newspaper) / Anuncio</li> <li>de radio o en el periódico</li> <li>□ Other / Otro</li> </ul>
Kriste Horson	Dickmput A 22324	KRONSON Wickenburgher Juv	Mailer / Correo  Email / Correo electrónico  Social Media / Redes sociales	▼ News media / Medios de comunicación ▼ Advertising (Radio/Newspaper) / Anuncio de radio o en el periódico □ Other / Otro
VINNY GALLEGO	PONES COTT AZ86501	Q YAVAPAJA 2. GOV	☐ Mailer / Correo ☐ Email / Correo electrónico ☐ Social Media / Redes sociales	<ul> <li>□ News media / Medios de comunicación</li> <li>□ Advertising (Radio/Newspaper) / Anuncio</li> <li>de radio o en el periódico</li> <li>□ Other / Otro</li> </ul>
TYLCI MCILIUCH-HOY	7311 C Sohthern AVC	t/mcmi@ymail.com	☐ Mailer / Correo ☐ Email / Correo electrónico ☐ Social Media / Redes sociales	<ul> <li>□ News media / Medios de comunicación</li> <li>□ Advertising (Radio/Newspaper) / Anuncio</li> <li>de radio o en el periódico</li> <li>☑ Other / Otro</li> </ul>
			☐ Mailer / Correo ☐ Email / Correo electrónico ☐ Social Media / Redes sociales	<ul> <li>□ News media / Medios de comunicación</li> <li>□ Advertising (Radio/Newspaper) / Anuncio</li> <li>de radio o en el periódico</li> <li>□ Other / Otro</li> </ul>





ADOT Long Range Transportation Plan Public Meeting / Reunión Publica

Tuesday, February 28, 2023

GateWay Community College

Completion of this sign-in sheet is completely voluntary and helps the project team keep an accurate record of meeting attendees. Under state law, any identifying information provided below will become part of the public and, as such, must be released to any individual upon request. Please print clearly. Llenar esta forma con sus datos es enteramente por su propia voluntad y ayuda al equipo del proyecto a mantener un registro veraz de los concurrentes a la reunión. Conforme a la ley estatal, datos que usted proporcione a continuación que lo puedan identificar personalmente pasarán a formar parte del registro público y, por lo tanto, se divulgarán previa solicitud. Por favor escriba con letra de imprenta, de manera legible.

Name / Nombre	Address / Domicilio	Email / Correo electrónico		earing? (You may check more than one) diencia? (Puede marcar más de uno)
Steve ABRAMM	31 N. PINML St. FIOVENCE AZ 85132	Steve Asserban & pival, gov	☐ Mailer / Correo Email / Correo electrónico ☐ Social Media / Redes sociales	<ul> <li>News media / Medios de comunicación</li> <li>Advertising (Radio/Newspaper) / Anuncio</li> <li>de radio o en el periódico</li> <li>Other / Otro</li> </ul>
MECHAEL RIBACK	114 U. MANS ST DHOWLY AZ 8503	MTyback @ FMI. con	☐ Mailer / Correo  ☐ Social Media / Redes sociales	<ul> <li>□ News media / Medios de comunicación</li> <li>□ Advertising (Radio/Newspaper) / Anuncio</li> <li>de radio o en el periódico</li> <li>□ Other / Otro</li> </ul>
Tom CARTY	609 E SAGUATO DI Tempe A7 85788	TJCARTYF18AOL-10-	☐ Mailer / Correo ☐ Email / Correo electrónico ☐ Social Media / Redes sociales	<ul> <li>News media / Medios de comunicación</li> <li>Advertising (Radio/Newspaper) / Anuncio</li> <li>de radio o en el periódico</li> <li>Other / Otro</li> </ul>
Shekhar Shah	175 5 Hamilton Place Blog #6, Sut #114 Gilbert AZ 85233	55hche Q1-AZ-com	☐ Mailer / Correo ☐ Email / Correo electrónico ☐ Social Media / Redes sociales	<ul> <li>News media / Medios de comunicación</li> <li>Advertising (Radio/Newspaper) / Anuncio</li> <li>de radio o en el periódico</li> <li>Other / Otro</li> </ul>
L'Henrin Moek Anako	17601 W Carmon Dr Surfrise AZ 85388	Chemin anako 02 @ gravi.com	☐ Mailer / Correo ☐ Email / Correo electrónico ☐ Social Media / Redes sociales	<ul> <li>News media / Medios de comunicación</li> <li>Advertising (Radio/Newspaper) / Anuncio</li> <li>de radio o en el periódico</li> <li>Other / Otro</li> </ul>
Mary Headley	30/ N. 70m St 127 Suttsdale, 1285253	earThins@asl.com	☐ Mailer / Correo ☐ Email / Correo electrónico ☐ Social Media / Redes sociales	<ul> <li>News media / Medios de comunicación</li> <li>Advertising (Radio/Newspaper) / Anuncio</li> <li>de radio o en el periódico</li> <li>Other / Otro</li> </ul>
Inere Higgs	211 N. Florence St Stc 103 Casa Grande, Az 85122	ihigg sod scarpolars	☐ Mailer / Correo ☐ Email / Correo electrónico ☐ Social Media / Redes sociales	<ul> <li>News media / Medios de comunicación</li> <li>Advertising (Radio/Newspaper) / Anuncio</li> <li>de radio o en el periódico</li> <li>Other / Otro</li> </ul>
John Willett	530 E Monroe Ave Buckeye Az 85326	jw.llett@buckeyeaz.gov.	☐ Mailer / Correo ☐ Email / Correo electrónico ☐ Social Media / Redes sociales	<ul> <li>News media / Medios de comunicación</li> <li>Advertising (Radio/Newspaper) / Anuncio</li> <li>de radio o en el periódico</li> <li>Other / Otro</li> </ul>
			☐ Mailer / Correo ☐ Email / Correo electrónico ☐ Social Media / Redes sociales	<ul> <li>News media / Medios de comunicación</li> <li>Advertising (Radio/Newspaper) / Anuncio</li> <li>de radio o en el periódico</li> <li>Other / Otro</li> </ul>
			☐ Mailer / Correo ☐ Email / Correo electrónico ☐ Social Media / Redes sociales	<ul> <li>□ News media / Medios de comunicación</li> <li>□ Advertising (Radio/Newspaper) / Anuncio</li> <li>de radio o en el periódico</li> <li>□ Other / Otro</li> </ul>



# 36 People attended



ADOT Long Range Transportation Plan Public Meeting / ReuniÓn Publica

Thursday, March 2, 2023

Donna R. Liggins Recreation Center

Completion of this sign-in sheet is completely voluntary and helps the project team keep an accurate record of meeting attendees. Under state law, any identifying information provided below will become part of the public and, as such, must be released to any individual upon request. Please print clearly. Llenar esta forma con sus datos es enteramente por su propia voluntad y ayuda al equipo del proyecto a mantener un registro veraz de los concurrentes a la reunión. Conforme a la ley estatal, datos que usted proporcione a continuación que lo puedan identificar personalmente pasarán a formar parte del registro público y, por lo tanto, se divulgarán previa solicitud. Por favor escriba con letra de imprenta, de manera legible.

Name / Nombre	Address / Domicilio	Email / Correo electrónico		aring? (You may check more than one) liencia? (Puede marcar más de uno)
Kevin Dard member	19It E Grant Rd.	Kevindan/ Etwasmazger	☐ Mailer / Correo ☐ Email / Correo electrónico ☐ Social Media / Redes sociales	<ul> <li>News media / Medios de comunicación</li> <li>□ Advertising (Radio/Newspaper) / Anuncio</li> <li>de radio o en el periódico</li> <li>□ Other / Otro</li> </ul>
CHMIESSEVERD	2208 N (ETH AL	CIFERE THENDISE HIS	☐ Mailer / Correo ☐ Email / Correo electrónico ☐ Social Media / Redes sociales	<ul> <li>News media / Medios de comunicación</li> <li>□ Advertising (Radio/Newspaper) / Anuncio</li> <li>de radio o en el periódico</li> <li>□ Other / Otro</li> </ul>
Scott Castrolin	1660 N Forgues Are	SCAST 13 @ COX. Not	☐ Mailer / Correo ☐ Email / Correo electrónico ☐ Social Media / Redes sociales	<ul> <li>News media / Medios de comunicación</li> <li>□ Advertising (Radio/Newspaper) / Anuncio</li> <li>de radio o en el periódico</li> <li>□ Other / Otro</li> </ul>
TOWARD P. Sparkins	P. D. BOX 43877 TUCHOW AZ 88733-3877	Megarkudecox. Wet	☐ Mailer / Correo ☐ Email / Correo electrónico ☐ Social Media / Redes sociales	<ul> <li>□ News media / Medios de comunicación</li> <li>□ Advertising (Radio/Newspaper) / Anuncio</li> <li>de radio o en el periódico</li> <li>□ Other / Otro</li> </ul>
JOHN MOFFATT	2365 E. EDISON ST. TUCSON, AZ 85719	MOFFATT CONSULTING Q	Carreo  Carreo electrónico  Social Media / Redes sociales	<ul> <li>□ News media / Medios de comunicación</li> <li>□ Advertising (Radio/Newspaper) / Anuncio de radio o en el periódico</li> <li>□ Other / Otro</li> </ul>
Jasmine Chan	2550 E RIVER RD TUCSON, AZ 85718	jasmineheichan@gnail con	☐ Mailer / Correo  ☐ Email / Correo electrónico ☐ Social Media / Redes sociales	<ul> <li>□ News media / Medios de comunicación</li> <li>□ Advertising (Radio/Newspaper) / Anuncio de radio o en el periódico</li> <li>□ Other / Otro</li> </ul>
Robert Freitas	423 N. MAIN AUE TUSM, A2-85701	bobf@sundialenergy.com	☐ Mailer / Correo ☐ Email / Correo electrónico ☐ Social Media / Redes sociales	<ul> <li>□ News media / Medios de comunicación</li> <li>□ Advertising (Radio/Newspaper) / Anuncio</li> <li>de radio o en el periódico</li> <li>□ Other / Otro</li> </ul>
Diane Shifflett	4521 W Camino de Ciele Tuc, AZ 85745	Hegatortoise@gmail.	☐ Mailer / Correo ☐ Email / Correo electrónico ☐ Social Media / Redes sociales	<ul> <li>□ News media / Medios de comunicación</li> <li>□ Advertising (Radio/Newspaper) / Anuncio</li> <li>de radio o en el periódico</li> <li>☑ Other / Otro</li> </ul>
Hector Die	110 IV Grande Ave Tuison, 42 85745	hr 55 76 HZP@gnail.can	☐ Mailer / Correo ☐ Email / Correo electrónico ☐ Social Media / Redes sociales	<ul> <li>News media / Medios de comunicación</li> <li>□ Advertising (Radio/Newspaper) / Anuncio</li> <li>de radio o en el periódico</li> <li>□ Other / Otro</li> </ul>
FRANK FRY	1444 E. DESSET PAPTOR LOS! TUL AZ 85747	FRANK. PRY@ WSP. Com	☐ Mailer / Correo  ÆTEmail / Correo electrónico ☐ Social Media / Redes sociales	<ul> <li>□ News media / Medios de comunicación</li> <li>□ Advertising (Radio/Newspaper) / Anuncio</li> <li>de radio o en el periódico</li> <li>□ Other / Otro</li> </ul>

TOWN LASHEEY G262 N. CAMINO VERDE Whipsails @MENKON





ADOT Long Range Transportation Plan Public Meeting / ReuniÓn Publica

Thursday, March 2, 2023

Donna R. Liggins Recreation Center

Completion of this sign-in sheet is completely voluntary and helps the project team keep an accurate record of meeting attendees. Under state law, any identifying information provided below will become part of the public and, as such, must be released to any individual upon request. Please print clearly. Llenar esta forma con sus datos es enteramente por su propia voluntad y ayuda al equipo del proyecto a mantener un registro veraz de los concurrentes a la reunión. Conforme a la ley estatal, datos que usted proporcione a continuación que lo puedan identificar personalmente pasarán a formar parte del registro público y, por lo tanto, se divulgarán previa solicitud. Por favor escriba con letra de imprenta, de manera legible.

Name / Nombre	Address / Domicilio	Email / Correo electrónico		earing? (You may check more than one) diencia? (Puede marcar más de uno)
Jackie D'Dunnell Anders	- 163, h. Engle way Amor Do	JACKIEOD 60 8 MAILIEM	☐ Mailer / Correo ☐ Email / Correo electrónico ☐ Social Media / Redes sociales	<ul> <li>News media / Medios de comunicación</li> <li>Advertising (Radio/Newspaper) / Anuncio de radio o en el periódico</li> <li>Other / Otro</li> </ul>
Jim Patterson	13440 N SANUM DI MANANA	discourte Ogmilica	☐ Mailer / Correo  ☐ Email / Correo electrónico ☐ Social Media / Redes sociales	<ul> <li>News media / Medios de comunicación</li> <li>□ Advertising (Radio/Newspaper) / Anuncio de radio o en el periódico</li> <li>□ Other / Otro</li> </ul>
DAVE DEVINE	1705 E WANER SMOST	clclcvine 1765@ Yoshav.cu	☐ Mailer / Correo ☐ Email / Correo electrónico ☐ Social Media / Redes sociales	■ News media / Medios de comunicación     □ Advertising (Radio/Newspaper) / Anuncio     de radio o en el periódico     □ Other / Otro
Chris Stidling	4480 W Sweetwater Dr Trees	stidley bedrick @gmail.com	☐ Mailer / Correo ☐ Email / Correo electrónico ☐ Social Media / Redes sociales	<ul> <li>News media / Medios de comunicación</li> <li>□ Advertising (Radio/Newspaper) / Anuncio de radio o en el periódico</li> <li>□ Other / Otro</li> </ul>
Steve Dolan	4154 N. Tortolita Rd Tuc	stevedolon (2 com castinet	☐ Mailer / Correo  Email / Correo electrónico  ☐ Social Media / Redes sociales	<ul> <li>News media / Medios de comunicación</li> <li>□ Advertising (Radio/Newspaper) / Anuncio de radio o en el periódico</li> <li>□ Other / Otro</li> </ul>
Christma McVie	Tucson 85742 4420 W. Cortan Farms Rd	christina, merie@gmail.com	☐ Mailer / Correo  ☑ Email / Correo electrónico ☐ Social Media / Redes sociales	<ul> <li>□ News media / Medios de comunicación</li> <li>□ Advertising (Radio/Newspaper) / Anuncio</li> <li>de radio o en el periódico</li> <li>□ Other / Otro</li> </ul>
Carolyn Campbell	738 N 574 Acc. #205 Tue 85705	Carolyn. Comphella Sonorang de serting	☐ Mailer / Correo ☐ Email / Correo electrónico ☐ Social Media / Redes sociales	<ul> <li>□ News media / Medios de comunicación</li> <li>□ Advertising (Radio/Newspaper) / Anuncio</li> <li>de radio o en el periódico</li> <li>□ Other / Otro</li> </ul>
Jerry Toothaker	201 N Stone Ave Utl Floor Tucson, AZ 85701	jennifer. toothaker @ tucsonaz. gov	Mailer / Correo  Email / Correo electrónico  Social Media / Redes sociales	News media / Medios de comunicación Advertising (Radio/Newspaper) / Anuncio de radio o en el periódico Other / Otro
Debbie Arthur	4326 E. Flower St. Tucson, AZ 8<712	debbie@kaneenpr.com	☐ Mailer / Correo  ☑ Email / Correo electrónico ☐ Social Media / Redes sociales	<ul> <li>□ News media / Medios de comunicación</li> <li>□ Advertising (Radio/Newspaper) / Anuncio</li> <li>de radio o en el periódico</li> <li>□ Other / Otro</li> </ul>
ALLEN KINNISON	139 N CAMINO ESPANOL TUCSON 85716	akinnison @ salc.org	☐ Mailer / Correo	<ul> <li>News media / Medios de comunicación</li> <li>Advertising (Radio/Newspaper) / Anuncio</li> <li>de radio o en el periódico</li> <li>Other / Otro</li> </ul>



# 2050 LONG-RANGE TRANSPORTATION PLAN | ARIZONA DEPARTMENT OF TRANSPORTATION



ADOT Long Range Transportation Plan Public Meeting / ReuniÓn Publica

Thursday, March 2, 2023

Donna R. Liggins Recreation Center

Completion of this sign-in sheet is completely voluntary and helps the project team keep an accurate record of meeting attendees. Under state law, any identifying information provided below will become part of the public and, as such, must be released to any individual upon request. Please print clearly. Llenar esta forma con sus datos es enteramente por su propia voluntad y ayuda al equipo del proyecto a mantener un registro veraz de los concurrentes a la reunión. Conforme a la ley estatal, datos que usted proporcione a continuación que lo puedan identificar personalmente pasarán a formar parte del registro público y, por lo tanto, se divulgarán previa solicitud. Por favor escriba con letra de imprenta, de manera legible.

Name / Nombre	Address / Domicilio	Email / Correo electrónico		aring? (You may check more than one) diencia? (Puede marcar más de uno)
Jason Pale	\$4503 W. Celle Torin TUS, 42 85757	jbaheepaseuryagui-usn.go	☐ Mailer / Correo ☐ Email / Correo electrónico ☐ Social Media / Redes sociales	<ul> <li>News media / Medios de comunicación</li> <li>□ Advertising (Radio/Newspaper) / Anuncio</li> <li>de radio o en el periódico</li> <li>□ Other / Otro</li> </ul>
Em. 5 Hartes	74050n, 47 ES7-05		☐ Mailer / Correo ☐ Email / Correo electrónico ☐ Social Media / Redes sociales	<ul> <li>□ News media / Medios de comunicación</li> <li>□ Advertising (Radio/Newspaper) / Anuncio</li> <li>de radio o en el periódico</li> <li>□ Other / Otro</li> </ul>
James Toleshi	5917 Noraclo RN +273 Tuism AZ 85704		☐ Mailer / Correo ☐ Email / Correo electrónico ☐ Social Media / Redes sociales	<ul> <li>□ News media / Medios de comunicación</li> <li>□ Advertising (Radio/Newspaper) / Anuncio</li> <li>de radio o en el periódico</li> <li>□ Other / Otro</li> </ul>
LOGAN HAVENS	414 E BRACHMAN ST TUCSON AZ 85705	loganhavens@gmail.com	☐ Mailer / Correo ☐ Email / Correo electrónico ☐ Social Media / Redes sociales	<ul> <li>□ News media / Medios de comunicación</li> <li>□ Advertising (Radio/Newspaper) / Anuncio</li> <li>de radio o en el periódico</li> <li>□ Other / Otro</li> </ul>
Randy Jardee	4521 E 10 # St. Tucsoh AZ 85711		☐ Mailer / Correo ☐ Email / Correo electrónico  ☐ Social Media / Redes sociales	<ul> <li>□ News media / Medios de comunicación</li> <li>□ Advertising (Radio/Newspaper) / Anuncio</li> <li>de radio o en el periódico</li> <li>□ Other / Otro</li> </ul>
Manisha bewtra	Office of Romero	manisha, bewtra @ tucsonaz.go	☐ Mailer / Correo ☐ Email / Correo electrónico ☐ Social Media / Redes sociales	<ul> <li>□ News media / Medios de comunicación</li> <li>□ Advertising (Radio/Newspaper) / Anuncio de radio o en el periódico</li> <li>□ Other / Otro</li> </ul>
Dan Buillargeon	311 N Boulder Ter Tucson AZ 85745	baillarde cox net	☐ Mailer / Correo  Email / Correo electrónico  ☐ Social Media / Redes sociales	<ul> <li>News media / Medios de comunicación</li> <li>□ Advertising (Radio/Newspaper) / Anuncio de radio o en el periódico</li> <li>□ Other / Otro</li> </ul>
Kira Ogoba	7901 E Survise Dr ATPHIO tucson AZ 83788	Kinacyola @gmail:com	☐ Mailer / Correo  □ Social Media / Redes sociales	<ul> <li>News media / Medios de comunicación</li> <li>□ Advertising (Radio/Newspaper) / Anuncio</li> <li>de radio o en el periódico</li> <li>□ Other / Otro</li> </ul>
Margaret H. Fusari	2510 N. Shavmon R. 2 Tucson 85745	maggréfusair @ gmat.com	☐ Mailer / Correo ☐ Email / Correo electrónico ☐ Social Media / Redes sociales	<ul> <li>□ News media / Medios de comunicación</li> <li>□ Advertising (Radio/Newspaper) / Anuncio de radio o en el periódico</li> <li>□ Other / Otro</li> </ul>
ENID NORMAN BOS	5502 E Kelso St TUCSON 85712	enicl+n@yahoo.com	☐ Mailer / Correo ☐ Email / Correo electrónico ☐ Social Media / Redes sociales	□ News media / Medios de comunicación □ Advertising (Radio/Newspaper) / Anuncio de radio o en el periódico □ Other / Otro Walked past

How did you hour about this meeting EMAIL NAME Address manisha. benetralatusonza 255 W. alamda Manisha Benetra timaracum @ yahir com 536 EFLALLY ST TA 95705 MICHAEL TAMARACK



## 2050 LONG-RANGE TRANSPORTATION PLAN | ARIZONA DEPARTMENT OF TRANSPORTATION



ADOT Long Range Transportation Plan Public Meeting / ReuniÓn Publica

Wednesday, March 8, 2023

The Flagstaff Aquaplex

Completion of this sign-in sheet is completely voluntary and helps the project team keep an accurate record of meeting attendees. Under state law, any identifying information provided below will become part of the public and, as such, must be released to any individual upon request. Please print clearly. Llenar esta forma con sus datos es enteramente por su propia voluntad y ayuda al equipo del proyecto a mantener un registro veraz de los concurrentes a la reunión. Conforme a la ley estatal, datos que usted proporcione a continuación que lo puedan identificar personalmente pasarán a formar parte del registro público y, por lo tanto, se divulgarán previa solicitud. Por favor escriba con letra de imprenta, de manera legible.

Name / Nombre	Address / Domicilio	Email / Correo electrónico		earing? (You may check more than one) diencia? (Puede marcar más de uno)
Mandie Gonzules	1905 N Main St 86004	Mandie 5460 C quat	☐ Mailer / Correo Email / Correo electrónico Social Media / Redes sociales	<ul> <li>News media / Medios de comunicación</li> <li>Advertising (Radio/Newspaper) / Anuncio</li> <li>de radio o en el periódico</li> <li>Other / Otro</li> </ul>
Sandre Taml	1315 IN SUNSPH 12 86001	STAVEL O Small. Con	☐ Mailer / Correo ☐ Email / Correo electrónico ☐ Social Media / Redes sociales	<ul> <li>□ News media / Medios de comunicación</li> <li>□ Advertising (Radio/Newspaper) / Anuncio</li> <li>de radio o en el periódico</li> <li>□ Other / Otro</li> </ul>
Anne Withe	1616 N. OW Rd. FLG 86004	witte sure & grant con	☐ Mailer / Correo ☐ Email / Correo electrónico ☐ Social Media / Redes sociales	<ul> <li>□ News media / Medios de comunicación</li> <li>□ Advertising (Radio/Newspaper) / Anuncio</li> <li>de radio o en el periódico</li> <li>□ Other / Otro</li> </ul>
Russell Mann	ISIS N. MAINST STEF FLAG AZ. 86004	colonelmann5@gmail.(on	☐ Mailer / Correo ☐ Email / Correo electrónico ☐ Social Media / Redes sociales	<ul> <li>□ News media / Medios de comunicación</li> <li>□ Advertising (Radio/Newspaper) / Anuncio</li> <li>de radio o en el periódico</li> <li>□ Other / Otro</li> </ul>
Louise Kerby	Po. Box 2254 Tuba City, Az 86045	I Kerby etcusd. org	☐ Mailer / Correo ☐ Email / Correo electrónico ☐ Social Media / Redes sociales	<ul> <li>□ News media / Medios de comunicación</li> <li>□ Advertising (Radio/Newspaper) / Anuncio</li> <li>de radio o en el periódico</li> <li>□ Other / Otro</li> </ul>
Kim Robinson	9800 N Lunar Drive Flagstaff 12 86004	kim@livedblackexperience.org	☐ Mailer / Correo ☐ Email / Correo electrónico ☐ Social Media / Redes sociales	<ul> <li>News media / Medios de comunicación</li> <li>□ Advertising (Radio/Newspaper) / Anuncio</li> <li>de radio o en el periódico</li> <li>□ Other / Otro</li> </ul>
Josephine Cully	4343 E Solieve Ave 2066 Flagstaff, AZ 86004	Joenly @ yahoo com	☐ Mailer / Correo ☐ Email / Correo electrónico ☐ Social Media / Redes sociales	News media / Medios de comunicación  Advertising (Radio/Newspaper) / Anuncio de radio o en el periódico  Other / Otro
Guillermo Contes	110 W. DALE AVE., 86001	gcortes @ Aedurna. com	☐ Mailer / Correo  ☑ Email / Correo electrónico ☐ Social Media / Redes sociales	<ul> <li>News media / Medios de comunicación</li> <li>Advertising (Radio/Newspaper) / Anuncio</li> <li>de radio o en el periódico</li> <li>Other / Otro</li> </ul>
Adan Shirroni	113 R. Lette St Apt 2	AAShinon@gmail.com	☐ Mailer / Correo  ☐ Email / Correo electrónico ☐ Social Media / Redes sociales	<ul> <li>News media / Medios de comunicación</li> <li>Advertising (Radio/Newspaper) / Anuncio</li> <li>de radio o en el periódico</li> <li>Other / Otro</li> </ul>
			☐ Mailer / Correo ☐ Email / Correo electrónico ☐ Social Media / Redes sociales	<ul> <li>News media / Medios de comunicación</li> <li>□ Advertising (Radio/Newspaper) / Anuncio</li> <li>de radio o en el periódico</li> <li>□ Other / Otro</li> </ul>



# 2050 LONG-RANGE TRANSPORTATION PLAN | ARIZONA DEPARTMENT OF TRANSPORTATION

4



ADOT Long Range Transportation Plan Public Meeting / ReuniÓn Publica

Wednesday, March 8, 2023

The Flagstaff Aquaplex

Completion of this sign-in sheet is completely voluntary and helps the project team keep an accurate record of meeting attendees. Under state law, any identifying information provided below will become part of the public and, as such, must be released to any individual upon request. Please print clearly. Llenar esta forma con sus datos es enteramente por su propia voluntad y ayuda al equipo del proyecto a mantener un registro veraz de los concurrentes a la reunión. Conforme a la ley estatal, datos que usted proporcione a continuación que lo puedan identificar personalmente pasarán a formar parte del registro público y, por lo tanto, se divulgarán previa solicitud. Por favor escriba con letra de imprenta, de manera legible.

Name / Nombre	Address / Domicilio	Email / Correo electrónico		earing? (You may check more than one) diencia? (Puede marcar más de uno)
Rachel Gibbons	Flagstail, AZ	rgibbons@azdailysun.com	☐ Mailer / Correo ☐ Email / Correo electrónico ☐ Social Media / Redes sociales	✓ News media / Medios de comunicación  ☐ Advertising (Radio/Newspaper) / Anuncio de radio o en el periódico ☐ Other / Otro
Birgit Loewenstein	400 Smoke Trail Lave Sedona, AZ	5 rose @ meganet, net	☐ Mailer / Correo ☐ Correo electrónico ☐ Social Media / Redes sociales	<ul> <li>News media / Medios de comunicación</li> <li>Advertising (Radio/Newspaper) / Anuncio</li> <li>de radio o en el periódico</li> <li>Other / Otro</li> </ul>
DeAma Bindley	Sedona	azdeanna & gmail. Co.	☐ Mailer / Correo ☐ Email / Correo electrónico ☐ Social Media / Redes sociales	<ul> <li>News media / Medios de comunicación</li> <li>Advertising (Radio/Newspaper) / Anuncio</li> <li>de radio o en el periódico</li> <li>Other / Otro</li> </ul>
Bake Soll	Po Bex 30383 Flaggatt, AZ	ADOT @YIR. 33MAIL. COM	☐ Mailer / Correo  Email / Correo electrónico ☐ Social Media / Redes sociales	<ul> <li>□ News media / Medios de comunicación</li> <li>□ Advertising (Radio/Newspaper) / Anuncio</li> <li>de radio o en el periódico</li> <li>□ Other / Otro</li> </ul>
Jesse Thompson	Toasto/ Hardverk Chapter	Jesse-thompsot e galor. con	☐ Mailer / Correo ☐ Email / Correo electrónico ☐ Social Media / Redes sociales	<ul> <li>News media / Medios de comunicación</li> <li>Advertising (Radio/Newspaper) / Anuncio</li> <li>de radio o en el periódico</li> <li>Other / Otro</li> </ul>
David Wessel	Flosslif	david wessel 6 metro plantly org	☐ Mailer / Correo ☐ Email / Correo electrónico ☐ Social Media / Redes sociales	<ul> <li>□ News media / Medios de comunicación</li> <li>□ Advertising (Radio/Newspaper) / Anuncio</li> <li>de radio o en el periódico</li> <li>□ Other / Otro</li> </ul>
Sicia Boardybury	Flagstaff, AZ	sicra . Erguson @ lev. met	☐ Mailer / Correo ☐ Email / Correo electrónico ☐ Social Media / Redes sociales	<ul> <li>News media / Medios de comunicación</li> <li>Advertising (Radio/Newspaper) / Anuncio</li> <li>de radio o en el periódico</li> <li>Other / Otro</li> </ul>
Kale morlay	Flagstulj	Kate mo-ley @ netrodarfly.	☐ Mailer / Correo ☐ Email / Correo electrónico ☐ Social Media / Redes sociales	<ul> <li>News media / Medios de comunicación</li> <li>□ Advertising (Radio/Newspaper) / Anuncio</li> <li>de radio o en el periódico</li> <li>□ Other / Otro</li> </ul>
Vernita 5 Thomie	P.O. Box 2008 Chambers, My 86502 2155 N Raintree RY	widervins envajorhapters org	☐ Mailer / Correo ☐ Mailer / Correo electrónico ☐ Social Media / Redes sociales	<ul> <li>News media / Medios de comunicación</li> <li>Advertising (Radio/Newspaper) / Anuncio</li> <li>de radio o en el periódico</li> <li>Other / Otro</li> </ul>
Michael Stump	2155 N Raintree RY Flagstoff AZ 86004	widervins envajochapters org mstump@raintreeflystafficum	☐ Mailer / Correo ☐ Email / Correo electrónico ☐ Social Media / Redes sociales	News media / Medios de comunicación  ☐ Advertising (Radio/Newspaper) / Anuncio de radio o en el periódico ☐ Other / Otro

## Appendix J—Emailed Comments and Responses

ADOT LRTP Inquiry or Complaint	ADOT LRTP Response
Is there and existing or draft plan for us to review as a start point?	Thank you for contacting the Arizona Department of Transportation. Your comments are important to us and have been shared with the appropriate members of our team. The previous Long Range Transportation Plan finalized in February 2018 is available here.
I would suggest that it is critical that the plan NOT UNDERESTIMATE	, ,
population growth across the state in the next 25 years!	ADOT is required to be updated the plan every five years. As such, ADOT has launched a survey to seek the public's input on priorities for how ADOT should spend limited resources to meet future transportation needs throughout the state. We encourage you to also share your feedback through the online survey available here and on the plan website at www.ADOT2050plan.com.
We need a street light @ the intersection of Broadway and Watson	Thank you for contacting the Arizona Department of Transportation.
Rd. in Buckeye, AZ At night it is very dark and is hard to see the	ADOT primarily builds and maintains state roads and freeways. You
street markings coming from the north and the west.	may wish to contact the City of Buckeye in regards to this request.
Need to make Highway 169 two lanes each way. This is a very scary 15 miles. A lot of dangerous passing. Frequently we drive the additional 30 miles up Highway 60 to Interstate 17 and then North to Highway 260. It adds about 30 minutes to our trip but it is a lot safer.	Thank you for contacting the Arizona Department of Transportation. Your comments are important to us and have been shared with the appropriate members of our team. ADOT has launched a survey to seek the public's input on priorities for how ADOT should spend limited resources to meet future transportation needs throughout the state. We encourage you to also share your feedback through the online survey available here and on the plan website at www.ADOT2050plan.com.

ADOT LRTP Inquiry or Complaint	ADOT LRTP Response
When will start construction of interstate 11 in Maricopa	Thank you for contacting the Arizona Department of Transportation. The proposed I-11 is envisioned as a multi-use corridor that would improve Arizona's access to regional and international markets while opening up new opportunities for enhanced travel, mobility, trade, commerce, job growth and economic competitiveness. The concept of a high-capacity, high-priority north-south transportation facility that connects U.S. markets to Canada and Mexico through the western U.S. has been considered for more than 25 years. In 2015, the U.S. Congress approved the Fixing America's Surface Transportation Act (FAST Act), which formally designated I-11 as an Interstate highway through Arizona and reinforced the concept for I-11 that had emerged from previous ADOT studies. This designation did not include funding for design and construction. It was announced on November 16, 2021 that the Record of Decision and Final Preliminary Section 4(f) Evaluation for the 280-mile Interstate 11 study corridor – stretching from Nogales to Wickenburg – was completed and published. This document marked completion of the Tier 1 study to determine the proposed new highway corridor between Nogales and Wickenburg.
	After more than five years of study, technical analysis and input from communities and stakeholders, the publication of this decision document marked a major milestone as the final step in the Tier 1 Environmental Impact Statement process for this proposed highway corridor. The signed Record of Decision, approved by the Federal Highway Administration, is available at i11study.com/Arizona. The Record of Decision was prepared by the Arizona Department of Transportation and the FHWA, and was completed in compliance with the National Environmental Policy Act. This decision document identifies the Selected Corridor Alternative, which is a Build Alternative. For I-11 to advance as a construction project, several additional steps would be required.

ADOT LRTP Inquiry or Complaint	ADOT LRTP Response
	These steps would include National Environmental Policy Act (NEPA) approval, identifying funding, and conducting specific, project-level Tier 2 NEPA studies of priority corridor segments. It is during the Tier 2 process that the Selected Corridor Alternative would be narrowed to a maximum 400-foot-wide highway alignment, or route. Based on need and purpose, these segments would focus on smaller and shorter sections of I-11 and not the entire 280-mile corridor from the Tier 1 study that was completed in November 2021. Recently, the Arizona State Legislature appropriated \$25 million to ADOT to conduct a Tier 2 study for Interstate 11 in Maricopa County, there is currently no funding available to initiate these Tier 2 studies in Pinal or Pima counties. Funding for the design and construction of the proposed I-11 has not been allocated and a timeline has not been established.

ADOT LRTP Inquiry or Complaint	ADOT LRTP Response
Hi. I am studying for the FE exam, and interested in transportation funding. I'd love to know more about how the survey is used in the long range plan. Is there survey data from the last long range plan? Who created the survey and how was their task defined?Thanks! Faffs Riederer	Thank you for contacting the Arizona Department of Transportation (ADOT) regarding the 2050 Long-Range Transportation Plan (LRTP) survey. The results will help the study team to understand the public's priorities for how ADOT should spend limited resources to meet future transportation needs throughout the state across three major investment types: preservation, modernization and expansion. This information will be used, along with data about anticipating funding sources and future system needs, to help inform the study team's plan recommendations.
	The survey was created in partnership with our project consultant, WSP, using the MetroQuest platform. Their task included working with ADOT staff to develop the survey questions and methodology, test the survey, provide a Spanish version and embed the survey within the LRTP website. They also review and report back to the study team on the survey responses.
	The What Moves You Arizona 2040 Long Range Transportation Plan includes an overview of the previous survey results. For more information on the current Long Range Transportation Plan, please visit our study web page.

ADOT LRTP Inquiry or Complaint	ADOT LRTP Response
I had found this news article on Twitter about a dislodged road plate	Thank you for contacting the Arizona Department of Transportation
in Memphis, in the line of traffic by news reporter Joyce Peterson!	(ADOT). ADOT primarily builds and maintains state roads and
(https://twitter.com/MemphoNewsLady/status/15962958087223746	freeways. You may wish to explore contracting opportunities with the
56?s=20&t=TdTdCXM1uKxqtT3C0RcGSg)	City of Phoenix by visiting their website at
	https://www.phoenix.gov/business/contract/.
I was shocked to see the road plate in the middle of a busy road	
without anything to secure it. We have found the best way to prevent	
this from happening is to spec it, so there is consistency in the way	
that contractors are installing their road plates.	
I wanted to introduce Plate Locks to Phoenix, as it has been written	
into specification in cities like Reno, LAX, JKF, Charleston, and	
Toronto. We take pride in being an easier transition for pedestrians,	
cyclists, and vehicles.	
Attached is an informational that would be great to pass onto your	
engineering or public works. On the bottom is some photos of	
crosswalks and bike lanes at risk.	
NATE IN THE SECOND OF THE SECOND SECO	
We look forward to helping increase road plate safety in Phoenix!	
That was the most fun and interesting online survey I've ever taken	Thank you for contacting the Arizona Department of Transportation
kudos to the team that developed it!	(ADOT). We appreciate you taking the quiz and providing your
	feedback.

ADOT LRTP Inquiry or Complaint	ADOT LRTP Response
Comments and Suggestions as ADOT Seeks Public Input on the 2050	Thank you for contacting the Arizona Department of Transportation.
Long	Your insightful comments are important to us and have been shared
Range Transportation Plan	with the appropriate members of our team for their review. We will
by John A. "Skip" Laitner1	continue to keep you informed as our plan development progresses.
December 21, 2022	
An Opening Perspective	
The 2001 report of the Intergovernmental Panel on Climate Change	
was the first IPCC report to	
state positively that the observed global temperature increase was	
"likely" to be due to human	
activities. Indeed, the "Summary for Policymakers" (IPCC 2001) noted	
that "the projected rate of	
warming is very likely to be without precedent during at least the last	
10,000 years, based on	
paleoclimate data" (page 8). The report also stated: "There is new	
and stronger evidence that	
most of the warming observed over the last 50 years is attributable to	
human activities" (page	
5).	
In 2019 more than 11,000 scientists in 153 countries—ranging from Morocco, Egypt and	
Cameroon to Russia, China, and the United States—warned that the	
Earth "clearly and	
unequivocally faces a climate emergency" (Ripple, Wolf, Newsome, et	
al., 2019). Moreover, for	
the first time in 2020, our anthropogenic mass finally equaled all the	
biomass on Earth	
(Elhacham, Ben-Uri, Grozovski, Bar-On and Milo 2020). We may have,	
indeed, moved from the	
geologic age of the Holocene Epoch into what many scientists are	
now calling the	
Anthropocene (Zhong 2022). And the inefficient use of energy and	

ADOT LRTP Inquiry or Complaint	ADOT LRTP Response
other resources associated	
with the Anthropogenic economy is causing a very big and	
diminishing resource productivity, so	
that while we worry about the nation's fiscal burden or debt, the	
growing resource burden and	
the resource debt may be much, much bigger in geologic scale. The	
continued construction of	
highways, the ongoing urban development initiatives and other	
invasive buildouts contribute to	
this growing anthropogenic mass. These, among other economic and	
environmental burdens	
prompted UN Secretary-General António Guterres to declare last	
October that the climate crisis	
is a "code red for humanity" (McGrath 2021).	
We can see the evidence of a growing climate burden in various ways	
As shown in the graphic	
image on the following page, for example, Arizona's average	
temperature in 2021 was 2.5°F	
above the mean century average temperature of 75.6°F over the	
period 1895 to 2021 (NOAA	
2022). And the trend is clearly an increasing one. Indeed, in	
December 2015, as the current	
What Moves You Arizona (WMYA) 2040 was convening its "Visioning	
Workshop," the	
1 For general background, I am an international resource economist	
who founded Economic and Human	
Dimensions Research Associates—based in Tucson, Arizona in 2012. I	
am also a Past President of the Association of	
Environmental Studies and Sciences (AESS), an independent	
interdisciplinary professional association in higher	
education, and I have served as chief economist for Third Industrial	
Revolution master plan initiatives spearheaded	

ADOT LRTP Inquiry or Complaint	ADOT LRTP Response
by well-known author and visionary, Jeremy Rifkin. More critically I	
am an author of more than 320 reports, journal	
articles, and book chapters with expertise in benefit-cost	
assessments, the review of energy and non-energy	
benefits of different policy strategies, exploring resource costs and	
constraints, and assessing the net employment	
and macroeconomic impacts of what I call "Innovation Scenarios" as	
well as the more typical energy and climate	
policy scenarios. In 1998 I was awarded EPA's Gold Medal for my	
work with a team of economists to evaluate the	
economic impact of strategies that might assist in the	
implementation of smart climate policies. As helpful, I can be	
reached by email at <econskip@gmail.com> or by phone at (571)</econskip@gmail.com>	
332-9434.	
temperature was already rising to 77.4°F—already 1.8 degrees above	
the century average. Yet,	
this did not seem to be a major concern at the time, even as we are	
now facing a Code Red for	
Humanity. And five months after United Nations Secretary-General	
António Guterres called the	
climate crisis a code red, the Intergovernmental Panel on Climate	
Change (IPCC) released its	
Sixth Working Group III report on Climate change, noting that "It's	
now or never, if we want to	
limit global warming to 1.5°C (2.7°F)."2	
Source: https://www.ncei.noaa.gov/access/monitoring/climate-at-a-	
glance/statewide/time-	
series/2/tmax/ytd/11/1895-2021. Note that "LOESS" is the locally	
estimated scatterplot smoothing of the	
temperature data.	

ADOT I DTD In quint or Complete	ADOT LRTP Response
ADOT LRTP Inquiry or Complaint	ADDI ENTE Nesponse
Despite the evidence of the growing social, environmental, and	
economic burdens, and the	
many likely and unanticipated consequences of climate change,	
neither the words "climate" nor	
"climate change," and not even "greenhouse gas emissions" are	
found anywhere within the	
ADOT 2050 Long-Range Transportation Plan blueprint (ADOT 2022a).	
In the June 2022 release	
of the 2023-2027 Five-Year Transportation Facilities Construction	
Program (ADOT 2022b), only	
$$40\ million$ out of a total budget of $6.752\ billion$ (or $0.6\%$ of the total	
budget) is allocated for "a	
wide range of projects which reduce carbon dioxide emissions." It is	
as if ADOT is operating	
under a "business-as-usual" framework that might have been	
relevant (judging from the chart	
above) before, say, 1960, but which may now be within an entirely	
different social, economic,	
and environmental context. So, let us map out a thought experiment	
to illustrate how the current	
five-year program might look so much differently if we include a	
climate perspective as it might	
shape a more proactive five-year program.	
A Climate Thought Experiment	
In the spirit of what I've suggested as a Fermi Thought Experiment, or	
a Fermi calculation,3 and	
if we use the U.S. Energy Information Administration's (EIA 2022)	
current estimate of highway	
2 While I was not a direct contributor to the Working Group III report,	
I was among the fifty or so international	
experts invited by the IPCC, as part of an international meeting	
convened in Addis Ababa, Ethiopia in April 2017, to	
provide initial perspectives which laid the starting groundwork for the	

ADOT LRTP Inquiry or Complaint	ADOT LRTP Response
report released in April 2022. 3 Named after physicist Enrico Fermi	
who won the Nobel Prize in Physics in 1938.	
or energy-related carbon dioxide emissions (CO2), we can evaluate	
the economic impact of	
Arizona's 34.4 million metric tons of transportation-related CO2	
emissions in the year 2020. If we	
assume the Social Cost of Carbon (SCC) – that is, the global social and economic damages	
generated by this annual increase of CO2 emissions – to be	
~\$51/tonne (Renner et al. 2021),	
the economic damage of the 2020 emissions is on the order of \$1.754	
billion. Over a 5-year	
period of, say 2023 to 2027 (but assuming no increase in emissions or	
increased cost per metric	
ton), the global damages would be on the order of \$8.772 billion, or	
about 30 percent bigger	
than the five-year construction program.4	
While this estimate may vary as a function of many different	
assumptions, the Brookings report	
also suggests there may be reasons to increase the magnitude of the	
Social Cost of Carbon	
(again, Renner et al. 2021). Indeed, a recent assessment by climate	
research scientists at the	
Scripps Institution of Oceanography, Stanford University and	
elsewhere estimate that expected	
economic damages from CO2 emissions will range from \$177 to \$805	
per metric ton of CO2,	
with a median value of \$417. In effect, if we include a social cost of	
carbon (SCC) at \$417/metric	
ton, this adds \$3.71 to the cost per gallon because of the health,	
climate and other economic	
damages of the additional CO2 emitted by burning a gallon of	

T	ADOT LITTI Been even
ADOT LRTP Inquiry or Complaint	ADOT LRTP Response
gasoline (Ricke et al. 2018).5	
Working Conclusion and Recommendations	
While yes, there is a very real need to upgrade and maintain Arizona's	
current transportation	
system, there is also powerful evidence that merely expanding the	
conventional highway system	
within a business-as-usual perspective will lead to significant social	
and economic	
consequences with costs which can exceed the expenditures	
associated with mere expansion.	
Hence, there is an extraordinarily strong need to consider a wide	
array of alternative means	
which can provide greater social mobility without also increasing	
greenhouse gas emissions.	
And given the Code Red urgency, I might suggest ADOT consider	
these four urgent steps	
forward (and perhaps others):  (1) Take immediate steps to declare and informs Arizonaus that we are	
(1) Take immediate steps to declare and inform Arizonans that we are	
now confronting a very real climate emergency.	
(2) Immediately budget a significant part of the \$40 million allocated	
to the "ALL	
Transportation Improvement Program" (ADOT 2022, page 140) to	
convene a peer	
group, with appropriate staff and supporting consultant teams which	
can quickly (over,	
say, the next 12-18 months) identify the means to pivot away from	
conventional	
transportation planning for ones that shape a better response to the	
climate emergency.	
For example, with vehicle miles traveled, rather than focusing on	
driving convenience	
and speed, ADOT might enable the peer group to identify the means	

ADOT LRTP Inquiry or Complaint	ADOT LRTP Response
to enable an	
improved ease of access to goods and services, as well as our social	
well-being, in a	
way that reduces immediate travel demands but that also reduces	
the cost of living and	
the growing environmental burdens.	
4 If we extended the analysis to all CO2 emissions from all Arizona's	
economic activities, including buildings and	
industry as well as transportation, the five-year cost figure would	
increase to ~\$20.4 billion. 5 It should be noted that the Ricke et al.	
(2018) values are based on constant 2005 dollars. Adjusting for the	
inflation rate between 2005 and 2020 would increase the social cost	
of carbon to ~\$563 per tonne of CO2, or \$5.00	
per gallon of gasoline equivalent in 2020 dollars.	
(3) Promote the findings in ways that include both costs and benefits	
to the Arizona	
economy, over both the short-term and the long-term, as that	
assessment may indicate	
the critical importance of alternative investment and transportation	
strategies.	
(4) Widely and continuously inform all individuals, households, and	
businesses, as well as	
state and local governmental entities, of the emergency—and the	
need to shift our	
transportation gears in ways that can avert the emerging Code Red	
for Humanity.	
As ADOT might find it helpful, I am more than willing to talk through	
and help plan a smart	
implementation of these critical four and likely other necessary steps.	

ADOT LRTP Inquiry or Complaint	ADOT LRTP Response
City of Tucson has traditionally provided comments by way of memo. Is your outreach process going to include such a step? Or do we need to plan to submit comments now?	The City of Tucson can submit comments anytime during the Long Range Transportation Plan timeframe (until May 2023). We encourage the City to work through PAG on any comments you may have. Additionally, we would recommend the City of Tucson submit their comments after the public meeting that will take place in Tucson (tentatively scheduled for March 2, 2023) so that your comments can take into consideration the Working Papers and additional information that will be available at that time.

#### **ADOT LRTP Inquiry or Complaint**

Thank you for this opportunity to comment. The Upper Agua Fria Watershed Partnership has been meeting for 22 years, concerned with issues of water quantity, quality and watershed health. In general our group would prefer ADOT maintain and improve current traffic corridors rather than adding new ones which create more habitat fragmentation, sprawl development and degradation of watershed health. More wildlife overpasses need to be planned to mitigate existing detrimental fragmentation. In general, mass transit should be emphasized including railroads to accommodate freight, commuter and longer range travel. In addition, we have these issues we hope you will address in your planning

1. Safe, bicycle-related transportation should play a bigger role in the spectrum of modes of transportation.

For at least 3 decades the US Census Bureau has been collecting data on the use of the bicycle as a mode of transportation to work. Review of those statistics at the state and metropolitan level reveals an abysmally low usage rate of bicycling as a mode of transportation to work. In Arizona's metropolitan areas, with relatively few days of inclement weather and relatively flat terrain, the proportion of commuters who choose non-motorized transportation should be much higher than ~ 3%. Past attempts to promote bicycle use clearly have failed to make a meaningful change in bicycle use. A more rigorous analysis of this failure is needed. It would appear that past and current approaches for use of bicycles do not appeal to many residents who might otherwise take advantage of non-motorized options.

An ADOT analysis of the demographics of bicycle-eligible riders is in order. One example is the increase in the number of baby boomers who reach ages at which non-driving options are becoming more popular. An assessment of how to make non-vehicular travel more appealing and safe across all age groups would be a good place to

#### **ADOT LRTP Response**

Thank you for contacting the Arizona Department of Transportation on behalf of the Upper Agua Fria Watershed Partnership. Your insightful comments are important to us and have been shared with the appropriate members of our team for their review. We will continue to keep you informed as our plan development progresses.

ADOT LRTP Inquiry or Complaint	ADOT LRTP Response
start.	
A key principle of injury prevention is to spatially separate person at	
risk from the source of hazardous energy. (ref: Haddon's	
countermeasures; strategy #5: Energy damage and the 10	
countermeasure strategies. 1973 PMC (nih.gov)	
https://www.ncbi.nlm.nih.gov/pmc/articles/PMC1067540/?page=3	
In the case of transportation-related injury it means a separation of	
the route taken by bicyclists from the route traveled by motorized vehicles. A better vision for 2050 would increase non-vehicular	
transportation options and to increase their utilization. We urge the	
creation of dedicated bicycle paths that are welcoming to bicyclists.	
The current approach of 'Complete Streets' is not getting the job	
done because it fails to sufficiently protect cyclists and pedestrians.	
The low rate of pedestrian and bicycle usage supports the inadequacy	
of past approaches.	
The Interstate-11 freeway issue. This proposed AZ route from	
Nogales to Nevada requires a deeper justification of its purpose. If	
it's main purpose is to transport goods to and from Mexico then more	
efficient modes of transportation, such as carriage via railroad lines,	
should be considered. Building and maintaining a new, major	
freeway or rail line will be fraught with significant environmental,	
societal, and economic impacts. A thorough study and consideration	
of these impacts must be presented before any decisions are made.  Despite pleas from the Upper Agua Fria Watershed Partnership the	
Arizona Department of Transportation is proceeding with re-	
construction on I-17 from Anthem to Sunset Point but without a	
public process for explaining where the water will come from for this	
project. There may well be significant negative impacts to the water	
supplies in local communities. This situation is sure to recur in the	
2050 planning term if ADOT fails to change its approach on	
construction projects.	

Sincerely,

ADOT LRTP Inquiry or Complaint	ADOT LRTP Response	
Upper Agua Fria Watershed Partnership		
Mary Hoadley, Tim Flood		

ADOT LRTP Inquiry or Complaint	ADOT LRTP Response
I saw the announcement in today's Republic about ADOT seeking input about its long range planning. Thank you for the opportunity.  Thank you, too, for ADOT's extraordinary job of making our roadways beautiful, from swooping curves, to wildflower plantings, to using oxidized metal for guardrails. The stretch on Highway 87 where the	Thank you for contacting the Arizona Department of Transportation. Your comments are important to us and have been shared with the appropriate members of our team. We will continue to keep you informed as our plan development progresses.
lanes switch sides (to accommodate the available space, perhaps?) is always a wonder and delight for me. Of course, the freeway art is a particularly beautiful and calming aspect of our inspiring views as we drive.	
Beauty matters in making our daily lives better and appropriately complements our state's natural grandeur. I always appreciate ADOT's attention to this fact in its planning.	
Many thanks, Mary Westheimer	
Is there going to be any overhead, above the freeway systems bullet train type of transportation from Tucson, Casa Grande, and Phoenix or even from the East Valley to downtown and West Valley to connect us? Many large cities have this type of transportation and it runs smoothly and quickly. Right now in Chandler the bus system is extremely cumbersome and slow. 30 min wait times and it takes	Thank you for contacting the Arizona Department of Transportation. Your comments are important to us and have been shared with the appropriate members of our team for review. We will follow up with you soon with additional information.
1 hr or more to do a 15 min drive to Mesa.! Plus there doesn't seem to be an overall regulatory agency for the cities, each is on their own as far as transportation goes. Makes no sense to me at all!! It's the 21st century, we need better!	

#### **ADOT LRTP Inquiry or Complaint**

Is there going to be any overhead, above the freeway systems bullet train type of transportation from Tucson, Casa Grande, and Phoenix or even from the East Valley to downtown and West Valley to connect us? Many large cities have this type of transportation and it runs smoothly and quickly. Right now in Chandler the bus system is extremely cumbersome and slow. 30 min wait times and it takes

1 hr or more to do a 15 min drive to Mesa.! Plus there doesn't seem to be an overall regulatory agency for the cities, each is on their own as far as transportation goes. Makes no sense to me at all!! It's the 21st century, we need better!

I see the new plan for walk/bike path on the Western Canal, but it ends abruptly at 4th Ave! This is ridiculous, and an insult to the community. It continues to the east to 24th street, "a nicer area" but leaves the central area with nothing. The city of Phoenix paved the Highline canal 6th Ave to 16th street 40 years ago, called it a bike trail repaved it once, and now it is completely ignored. In my opinion improvements that were made should be maintained. It is an absolute embarrassment, and some areas are unsafe along this route. The Western Canal improvements should continue to Dobbins road, and east on South Mountain Ave to 6th Ave to the Highline canal

### **ADOT LRTP Response**

Thank you for contacting the Arizona Department of Transportation (ADOT) and your interest in the 2050 Long Range Transportation Plan.

There is no passenger rail service in Arizona that is owned, operated, and funded by the State of Arizona. ADOT does, however, still have some administrative responsibilities related to passenger rail service in Arizona. ADOT is responsible for the FTA Section 5329 (State Safety Oversight) program for the regional passenger rail services in the Phoenix and Tucson areas (light rail and streetcar). ADOT also is responsible for long-range planning related to public passenger rail services that travel between regions. For example - in 2013, ADOT conducted a Passenger Rail Corridor Study (PRCS): Tucson to Phoenix to continue building on statewide and regional planning efforts to identify passenger rail alternatives between Arizona's two largest cities, Tucson and Phoenix. A preferred alternative was selected and its cost was determined to total approximately \$4.5 billion in 2013 dollars, which is approximately \$17.5 billion in 2026 dollars.

Every part of Arizona has a regional planning agency that works in cooperation with ADOT to carry out a comprehensive regional transportation planning process for the designated planning area. For more information on these organizations and how they are determined, please visit our website by following this link.

Thank you for contacting the Arizona Department of Transportation. Your comments are important to us and have been shared with the appropriate members of our ADOT team for review. The Long Range Transportation Plan establishes the vision for how the state's transportation system will develop over the next 25 years, and is not about any particular project.

ADOT LRTP Inquiry or Complaint	ADOT LRTP Response
"trail" and continue to 24th street to the new Western canal to make a nice circle. Eventually traveling west into Laveen along the canal. It seems that the more expensive areas get more improvements with trails, and bike paths. The Highline canal is in great need of improvements and should tie in to the improvements at Circle K park.	
Are we able to add a more rail for passengers through the state as the 2050 plan?	Thank you for contacting the Arizona Department of Transportation. Your comments are important to us and have been shared with the appropriate members of our team for review. We will follow up with you as more information on the plan becomes available.
Can you please schedule more than one session of the Virtual Meeting? I have two conflicts already for the March 9 date and very much would like to attend a session about the Long Range Transportation Plan. I cannot make any of the in-person meetings either.	Thank you for contacting the Arizona Department of Transportation and your interest in the Long Range Transportation Plan. At this time we do not plan on adding any meetings beyond those listed on our website. A recording of the virtual meeting presentation will be uploaded to the study webpage following the meeting for your review.
Thank you,	
Nikki Stein Scottsdale, AZ Cell: 480-588-5771 nikki.b.stein4389@gmail.com	

ADOT LRTP Inquiry or Complaint	ADOT LRTP Response
Hello, I am planning to give input on your 2050 Long Range	Thank you for contacting the Arizona Department of Transportation
Transportation Plan. Having been involved in PAG's similar regional	and your interest in the Long Range Transportation Plan (LRTP). At
efforts, I understand that this will be most likely an update (not	this time ADOT is gathering community input to understand
overhaul) of the 2045 Plan. Either way, I would like to read that plan,	Arizonan's needs and wants so they can be reflected in the priorities
but have searched ADOT's website and cannot locate. Could you send	for the transportation system. The community feedback received
me a link? Thank you. Also, I was also involved in the state's Building a	from across the state will the be used to set the priorities for the
Quality Arizona (bqAZ) a few years back. Were those	2050 Long Range Transportation Plan. A draft of the plan is expected
recommendations to be incorporated into long range planning?	to be shared for public comment in May of this year.
Thank you for your assistance!	
Carolyn	You can read more about the involvement of the state's Building a
	Quality Arizona (bqAZ) in the the 2016 report included here. We will
<b></b>	keep you updated as more information becomes available on the
	current LRTP plan.
You may remember me. We communicated about the one-lane	CPRM Jason Stephens responded thanking the constituent for their
detours between Sedona and Flagstaff last year.	comments and confirming they were referred to the proper team
	members
I don't know how or if you are involved with the 2050 Long Range	
Transportation Plan, but since you are the only person I "know" in	
ADOT, I wanted to drop you a line about an issue that has fallen by	
the wayside	
It is the issue of signage, one sign in particular. I drove cross-country	
from Massachusetts to Arizona a while back and one sign I saw in	
every state (including neighboring New Mexico) EXCEPT Arizona was	
the one that reminds motorists "Left Lane is for Passing Only." The	
words varied, but the message was the same. And I mean every state	
passed through had that sign.	
Now I understand it may be inappropriate in metropolitan areas, but	
in rural or open areasespecially where the speed limit is 75it is	
indispensable. I also get that semi trucks will pass other semis going	
well under the speed limit all the time, impossible to avoid. It is the	
left lane "sitters" that create passing problems and what I call	

ADOT LRTP Inquiry or Complaint	ADOT LRTP Response
"moving road blocks" by driving at the same or slower speeds than right-lane vehicles.	
I filled out the survey for the 25 year plan: nowhere could I raise this issue. Arizona is behind the times on this one and out of sync with other states that share their highways, notably I-40.	
Thought I would at least mention it to you because you have been so helpful in the past. Maybe you could forward it to the right person. Thanks for all you do to make our roads safer.	

<b>ADOT</b>	<b>IRTP</b>	Inquiry	or.	Comp	laint
7001	L:\:	IIIQUII Y		COLLID	ıaııı

Allow me to commend you for a job "well done" in your public report tonight, combining many individual interests into making the future of Arizona roadways ever brighter!

With EV-chargers in public spaces, an additional emergency/relief lane along the whole stretch of Interstate 17, and the "cool pavement" rolled out earlier this year in Phoenix, Arizona's roadways are on the rise, exemplifying how every Southwest state can combat climate change and enhance public safety, effectively and efficiently.

I for one can attest to the effect "cool pavement" has had on my neighborhood, just east of the Arizona State Fairgrounds.

Along the barren urban stretches of 19th Avenue and McDowell Road on an atypically hot September afternoon, surface temperatures of black asphalt will read upwards of 144°F (according to a state-of-theart digital meat thermometer from Ace Hardware) — translating to ambient temperatures as high as 110°F!

On 16th Avenue, between Palm Lane and Encanto Boulevard, the surface temperature of the "cool pavement" read at least 20°F cooler in full sun, translating to an ambient temperature of 94°F.

Temperatures in the rest of Phoenix, according to same-day weather reports, didn't level out to that degree until after sunset!

Realizing the solar absorption of black pavements also leads to the "heat island" effect that impedes cloud formation and retains heat well into nightfall, "cool pavement" may be the immediate solution to the whole state's "local warming" crisis.

Imagine if all of Arizona suddenly exploded with "cool pavement" — how that effect might enhance the monsoon season, end the drought, decrease local temperatures by 20 degrees or more, reduce

### **ADOT LRTP Response**

Thank you for contacting the Arizona Department of Transportation regarding the Long Range Transportation Plan and for participating in the public meeting. Your comments are important to us and have been shared with the appropriate members of our team for their review and consideration. We will follow up with you as more information on the plan becomes available.

ADOT LRTP Inquiry or Complaint	ADOT LRTP Response
costly street maintenance (as the colorized paints seem as though they seal the asphalt completely, curb-to-curb), and make roads safer	
for drivers, cyclists, and pedestrians of all ages.	
What is clear while driving in my neighborhood: the "cool pavement," because it's lighter in color, makes it easier to detect pedestrians,	
animals, and debris — especially in early morning and twilight hours.	
And it is apparent when comparing other Phoenix streets: "straight black" roadways do create a "mirage effect," especially when the sun is at horizon and those same roads have been "spot sealed," creating lines of glare that can be blinding, often rendering road markings near-invisible, especially for an older population making up a large swath of Arizona's permanent and part-time citizenry.	
A little color in the pavement might go a long way, especially when considering the reflective properties of the entire color spectrum. Preliminary studies confirm the slower wavelengths found in colors that are not "straight black" may absorb light at different frequencies, predicting how objects retain heat.	
Observation with the same digital meat thermometer on another September day in Phoenix indicate objects coated in monotone black pigments absorb light and heat at "full volume," resulting in 140°F+ surface temperatures, whereas objects coated in red pigments maintain a surface temperature of around 110°F, and objects coated in green pigments record surface temperatures in the 100°F range.	
However, heat is not the only liability afflicting Arizona's roadways, and a combination of vital improvements could be made in one fell swoop.	
Currently, Arizona cities and towns post a hodgepodge of speed limits	

ADOT LRTP Inquiry or Complaint	ADOT LRTP Response
and directional signage, and often signage informing a driver of intersection or other roadway changes can be obscured by vegetation, the movement of traffic, or the clutter of business signage. Arizona roadways can wreck havoc on the millions of tourists who descend into Arizona every year, not to mention citizens wanting to get out of the house and get over to the other side of town for some reason or another.	
Imagine if the full spectrum of color was added to the mix of "cool pavement" paint — and applied to roadway safety. Say, for example:	
Light green streets designate neighborhoods and public areas where 15 mph is the speed limit. Turquoise blue streets are inner city arteries, capped at 35 mph. Gold streets are commuter lanes, topped at 45 mph. Highways and freeways are tans, browns, and magentas with colorized distinctions for interchanges and off-ramps well in advance, perhaps a quarter-mile before a traffic change.	
"Color coding" speed limit zones and interchanges along with the deployment of "cool pavement" would give visitors and citizens ample visual aid in navigating safely across our beautiful state, and could significantly reduce the horrific mortality and accident rates currently associated with public roadways.	
The federal government ought realize the urgency of the moment, and provide ample funds for Arizona's infrastructure needs, especially after the record heat of what seemed an endless summer, and realizing our proportionate citizenry of veterans and seniors, many of whom are vulnerable to intensive heatwaves.	
Again, I thank you for your time, leadership, and dedication to this great State.	

ADOT LRTP Inquiry or Complaint	ADOT LRTP Response
Your foresight guarantees boundless returns to the health and wellbeing of all Arizonans. Investing in common sense infrastructure will reap dividends for current and future generations.	
Much obliged,	

ADOT LRTP Inquiry or Complaint	ADOT LRTP Response
I live off of state route 64, 10 miles north of Williams, AZ. This road is	Thank you for contacting the Arizona Department of Transportation
a mess and needs more passing lanes. It is extremely dangerous	regarding the Long Range Transportation Plan (LRTP). ADOT's 2050
during the tourist season. I have been passed on the right, left, down	LRTP provides a blueprint and vision for the state's future
the middle by left turn lanes, and almost run off the road! Please	transportation system over the next 25 years. The plan is not project-
include widening of this road in your plans, along with restriping! It	specific but establishes strategic priorities, goals and objectives that
does not need more sealing, rather a complete overhaul! You have no	will guide ADOT's transportation investments based on anticipated
idea the amount of tourist traffic we locals endure throughout the	funding levels. We encourage you to visit the study web page for
year.	more information. We will share your concerns regarding the
	condition of SR 64 with the appropriate department.
Thank you for your consideration.	
Sincerely,	
C.A. Hartung	
I've looked at the website, but don't see a PDF draft document	Thank you for contacting the Arizona Department of Transportation
anywhere that is available for download. Is there a draft of the Long	and your interest in the Long Range Transportation Plan (LRTP). At
Range Plan that you can send me? I will not be able to attend any of	this time ADOT is gathering community input to understand
the public meetings, but the Department would still like an	Arizonan's needs and wants so they can be reflected in the priorities
opportunity to review and comment.	for the transportation system. The community feedback received
	from across the state will the be used to set the priorities for the
thanks!	2050 Long Range Transportation Plan. A draft of the plan is expected
CHERI BOUCHÉR   PROJECT EVALUATION PROGRAM SPECIALIST	to be shared for public comment in May of this year.
ARIZONA GAME AND FISH DEPARTMENT	You can read more about the involvement of the state's Building a
	Quality Arizona (bqAZ) in the the 2016 report included here. We will
OFFICE: 623-236-7615	keep you updated as more information becomes available on the
	current LRTP plan.
EMAIL: cboucher@azgfd.gov	

#### **ADOT LRTP Inquiry or Complaint**

I am a resident of Tucson. I am a trucker. Tucson and Nogales (that whole corridor) is becoming more important and valuable transportation route in Arizona to receive and deliver freight. Many shippers and receivers are relying more and more on Arizona to bypass the high taxes in California. That is my understanding. We are already maxed out in places for trucks to park legally and we are in a recession. Please I beg you to include in the plans, more places for trucks to park safely or ways to lure truck stops to invest and build truck stops in our area.

I see every day communities that don't plan accordingly and they have a nightmare of trucks parking everywhere because there is nowhere to park. These communities want the jobs but don't want the trucks, but these go hand in hand.

Best to keep ahead than create a situation that is unbearable to deal with. I don't want home to become a place where I am not welcomed as a trucker.

Hopefully this email has reached your office before decisions are made.

Thank you Heidi Ensrud

### **ADOT LRTP Response**

Thank you for contacting the Arizona Department of Transportation (ADOT). ADOT recognizes truck parking is a critical issue in the U.S. and specifically in Arizona. As such, truck parking is one of the many safety factors ADOT considers when evaluating where to program the state freight funds and finding the optimum balance between roadway improvements and truck parking. With the 2022 State Freight Plan, \$50 million will be allocated for truck parking based on the recommendations of the Freight Advisory Committee. The prioritization process for the 2022 Plan was approved by the Freight Advisory Committee and modeled after the process used in the successful 2017 Freight Plan. The Freight Plan is fiscally constrained based on anticipated funding levels, with approximately \$125 million available for all freight improvements. The \$50 million in recommended truck parking improvements represents 40% of the plan, well above any other category. To compare roadway freight needs with truck parking needs is challenging. The process, which involved Freight Advisory Committee input, produced a balanced set of recommendations.

ADOT recognizes that the need for additional truck parking exceeds available funding. The plan identifies strategies to help address future truck parking needs including:

Identifying potential funding sources such as public-private partnerships and discretionary funds,

Tracking bills such as H.R. 2187 (117th Congress) that are related to truck parking,

Comparing current parking and employment against projected employment for industries highly reliant on transportation services, and

ADOT LRTP Inquiry or Complaint	ADOT LRTP Response
	Updating processes related to truck parking expansion or conversion projects.
	As part of the Freight Plan recommendations, ADOT proposes to begin, in FY 2023, an update to the 2019 Truck Parking Study in the form of a Truck Parking Plan. ADOT will evaluate recommended truck parking strategies, as well as strategies employed in other states, as part of the Truck Parking Plan effort. For more information on the 2022 Arizona State Freight Plan visit our webpage https://azdot.gov/planning/transportation-programs/arizona-state-freight-plan.

Hello public servants at Arizona Department of Transportation,

I have just spent some time interfacing online with ADOT's 2050 Long-Range Transportation Plan. There is not one word anywhere that I can find in this long-range plan that even mentions—let alone treats—intercity passenger rail. There isn't even any area of interest on ADOT's online site that could possibly address this important mode of transportation for the 21st century. The closest area of interest offered in your online interface for the Plan is the timid "public transit"—which is a wholly different animal from intercity passenger rail. Is ADOT's silence on this mode of transportation intentional?

I've lived in Arizona for 51 years and have said it many times: ADOT is not a true 'transportation' agency; it is, rather, an anachronistic 1950s highway department. Meanwhile, year after year, decade after decade, Arizona falls further and further behind the rest of the world (and even many other parts of the U.S.) on developing this transportation mode important for the 21st century. So, now, you project yet-another 25 years with no efforts at all being made on intercity passenger rail.

Amtrak is preparing to spend \$10B's of dollars over the next 5 years, dollars already authorized and appropriated by Congress, on American intercity passenger rail corridors and on long-distance trains—from both of which Arizona would greatly benefit. Is ADOT at all interested in putting Arizona's hat in the ring for these

### **ADOT LRTP Response**

Thank you for contacting the Arizona Department of Transportation (ADOT) and your interest in the 2050 Long Range Transportation Plan. Your comments are important to us and have been shared with the appropriate members of our team.

With over 7,000 centerline miles of ADOT-owned roadways and approximately 5,000 bridges , ADOT has a duty to protect Arizona's \$24.4 billion investment in the state highway system. The Long Range Transportation Plan helps set Arizona's priorities when it comes to expanding, preserving and modernizing the system to balance what can be built, versus what needs to be repaired, maintained or upgraded to meet state and federal standards.

There is no passenger rail service in Arizona that is owned, operated, and funded by the State of Arizona. ADOT does, however, still have some administrative responsibilities related to passenger rail service in Arizona. ADOT is responsible for the FTA Section 5329 (State Safety Oversight) program for the regional passenger rail services in the Phoenix and Tucson areas (light rail and streetcar). ADOT also is responsible for long-range planning related to public passenger rail services that travel between regions. For example - in 2013, ADOT conducted a Passenger Rail Corridor Study (PRCS): Tucson to Phoenix to continue building on statewide and regional planning efforts to identify passenger rail alternatives between Arizona's two largest cities, Tucson and Phoenix. A preferred alternative was selected and its cost was determined to total approximately \$4.5 billion in 2013 dollars, which is approximately \$17.5 billion in 2026 dollars. The \$17.5 billion cost is noted in the Long Range Transportation Plan Needs Analysis. The document does not include a recommended investment choice at this time, and as a policy based plan, specific funding for projects is not identified.

ADOT LRTP Inquiry or Complaint	ADOT LRTP Response
disbursements? I have to ask because not one word on the topic—let	
alone on this current windfall from Congress—can be found in your Plan! I realize that the Mayor of Tucson and the Mayor of Phoenix	
(who is now Governor of Arizona) have been champions of Arizona	
citizens getting rail-passenger service. But where is ADOT in all of	
this? Where is ADOT's support for intercity-passenger rail in Arizona?	
ADOT's support would be critical for Arizona to receive any of this	
Congressional funding. ADOT's public advocacy for Arizona winning any of this funding could be a game-changer for Arizonans.	
any of this farialing codia be a game change. For Alizonalis.	
Instead, I fear and seem to observe that ADOT's bias against	
passenger rail is staggering.	
As a concerned life-long citizen of Arizona, I am so disappointed by	
that.	
Here's hoping that ADOT makes some changes on this topic.	
Sincerely,	
Jay L. Myers	
387 N. 2nd Avenue, Unit 1C	

ADOT LRTP Inquiry or Complaint	ADOT LRTP Response
Phoenix, Arizona 85003	
jaylmyers@prodigy.net	

ADOT LRTP Inquiry or Complaint	ADOT LRTP Response
I would love to see this meeting about plans with ADOT. May I have a link for a recording? Especially of the presentation? Thank you.	Thank you for contacting the Arizona Department of Transportation and your interest in the Long Range Transportation Plan (LRTP). A
	virtual meeting will be held at 6 p.m. today, March 9. You can register to join the virtual meeting here. The meeting presentation will be added to the virtual meeting room available here by next week.https://adot2050plan.com/virtual-meeting/.
I realize that bicycles share the road but they do not share the cost.	Thank you for contacting the Arizona Department of Transportation
We have licensed cars, trucks, UTVs. I Believe that bicycles should	regarding the Long Range Transportation Plan (LRTP). Your comments
take a safety course and pay a license fee to be on the road. Children	are important to us and have been shared with the appropriate
should take a safety course and not be required to pay a license fee below age 18. Over age 18, bicycles should pay a license fee to share	members of our team for review. We will share more information on the LRTP as it becomes available.
the road.	
Absolutely you should not extend 51st avenue to the 303!!! You have	Thank you for contacting the Arizona Department of Transportation
other options that would be far less destructive and invasive including 35th avenue and 67th avenue going through to the 303.	regarding the Long Range Transportation Plan (LRTP). ADOT's LRTP provides a blueprint and vision for the state's future transportation system over the next 25 years. The plan is not project-specific but
51st avenue would become very intrusive and unsafe for the	establishes strategic priorities, goals and objectives that will guide
residents of the community of Stetson Hills. It would then become a	ADOT's transportation investments based on anticipated funding
more heavily traveled street through a quite planned community and	levels. Your comments have been shared with the appropriate
put children at risk having to cross a major roadway.	members of our team for review. We will share more information on the LRTP as it becomes available.
Not only would 51st avenue be intrusive to the community and its residents of Stetson Hills, 51st avenue also does not travel any further	
south than pinnacle peak road making 51st avenue no more than a busy blockage of traffic, which also creates a more unsafe	
environment.	
Also, 51st avenue would then have to be built across state land and the canal which would cause environmental impacts that would be inappropriate.	
There are other options and the 51st avenue extension would be an absolute disaster and nightmare in the long term.	

ADOT LRTP Inquiry or Complaint	ADOT LRTP Response
Thank you for understanding NO NO NO to 51st avenue extension from Happy valley to the 303!!!	
Starting each day at just after 3 pm each day traffic going east bound on the sr24 is backed up to the interchange of the 202. That half way there freeway was oversold as a real freeway and became useless within 6 months of it opening. I take side streets to get to my home at	Thank you for contacting the Arizona Department of Transportation regarding the Long Range Transportation Plan (LRTP). ADOT's LRTP provides a blueprint and vision for the state's future transportation system over the next 25 years. The plan is not project-specific but
Ray and meridian. You are egnoring people in the southeast part of our metro area.	establishes strategic priorities, goals and objectives that will guide ADOT's transportation investments based on anticipated funding levels. Your comments have been shared with the appropriate members of our team for review. We will share more information on
	the LRTP as it becomes available.

ADOT LRTP Inquiry or Complaint	ADOT LRTP Response
It is critical to the success of any long range planning in Arizona that the impacts of climate chaos be considered. As you know, transportation is a significant contributor of greenhouse gas emissions. Therefore, your long range transportation plan should include an appraisal of the amount of GHG emissions resulting from the current transportation modes. It must then outline how the new plan is designed to significantly reduce those emissions to as close to zero as possible. Any plan that does not include climate chaos which impacts the Arizona economy and the sustainability of communities is an incomplete plan. We hope that ADOT will do its job and modify any planning to include ways to reduce vehicular transportation and the use of polluting fossil fuels.	Thank you for contacting the Arizona Department of Transportation regarding the Long Range Transportation Plan (LRTP). Your comments are important to the development of the 2050 Long Range Transportation Plan and have been shared with the appropriate members of our team. We will share more information on the LRTP as it becomes available.

928 282 2690 or 928 300 2437

ADOT LRTP Inquiry or Complaint	ADOT LRTP Response
I live in Scottsdale. Near Pima and Dynamite, both currently the only significant access from a Freeway to Rio Verde Foothills. Used by thousands of vehicles daily. Maybe tens of thousands?	Thank you for contacting the Arizona Department of Transportation regarding the Long Range Transportation Plan (LRTP). Your questions have been shared with the appropriate members of our team for follow up. We will contact you with more information soon.
Both (North) Scottsdale and Rio Verde Foothills growth has exploded in the last 20+ years. Between home occupants, service providers, and construction vehicles, traffic is becoming unbearable. Most parts of the state, and in most other states, Rio Verde would be served by a freeway. That opportunity seems to have been missed decades ago. So all the traffic is on surface streets. Over the last few years, the headache level has gone from about a 4 to a strong 9 during a 3 hour rush hour in morning and another 3 in evenings. For those of us experiencing it, this is a huge matter.	
My question is this: Who can I talk to regarding the issues I raise, above? I want to find out if there are existing plans and timetables to majorly improve things. Who's in charge of all of this?	
Thank you for your time and consideration,	

#### **ADOT LRTP Inquiry or Complaint**

I'm a resident of Flagstaff and I'm gathering information about wildlife corridors in Northern Arizona. It's past due for wildlife overpasses or underpasses to be part of our highway system. How can this be included as part of future planning or preferably as soon as possible. I'd appreciate direction on how I could help to champion the construction of these structures installations primarily on the I-17 and I-40.

#### **ADOT LRTP Response**

Thank you for contacting the Arizona Department of Transportation (ADOT) Long Range Transportation Plan (LRTP) team. ADOT completed an Arizona Statewide Wildlife-Vehicle Conflict Study in July 2021 (available for download at:

https://azdot.gov/planning/transportation-studies/completed-transportation-studies/wildlife-vehicle-conflict-study). This Study evaluated the hot spot locations for Wildlife-Vehicle conflicts on the State Highway System. As a result of this analysis, high priority projects (intended to mitigate identified conflicts) were developed, prioritized, and provided cost estimates. These high priority Wildlife Mitigation Projects have been put on the ADOT P2P (Planning to Programming) List, for future consideration for funding.

Additionally, the ADOT Environmental Planning Biological Resources Program has a Wildlife Connectivity section (that looks at increasing highway safety and connecting important wildlife & sensitive species habitats, per guidance from the National Environmental Policy Act and Endangered Species Act Section 7). The ADOT Wildlife Connectivity Program can be found at:

https://azdot.gov/business/environmental-planning/biology/wildlife-connectivity. Within the ADOT Wildlife Connectivity Program website, you can find more information on: Wildlife Connectivity Guidance, Wildlife Escape Measures, Wildlife Funnel Fencing, Wildlife Crossing Structure Handbook, and Arizona Wildlife Linkages. If you have any additional questions regarding this topic, feel free to reach out to the ADOT Environmental Planning Biological Resources Group at: https://azdot.gov/business/environmental-planning/biology-clean-water-act-section-404401/contact-biology (contact phone numbers and emails in the website).

ADOT LRTP Inquiry or Complaint	ADOT LRTP Response
As the Tribal Historic Preservation Officer (THPO) for Moapa Band of	ADOT is in receipt of your comments regarding the 2050 Long Range
Paiutes I have the following	Transportation Plan. We
comments about the "ADOT 2050 Long Range Transportation Plan":	would like to take this opportunity to introduce you to the ADOT
· The THPO would like to request copy of "Class III Cultural Inventory	Historic Preservation Team, as
Resource Report" on	well as our Environmental Planning Tribal Liaison, Rebecca Clarke
project(s)?	Robinaugh. The ADOT
· I have question about ADOT project impacted "by Area of Potential	Historic Preservation Team is responsible for Section 106 and Arizona
Effects" on Private Lands	State Historic
and what mitigation measurements will ADOT take place to protect	Preservation Act compliance on ADOT projects. As a State agency,
and preserve cultural	ADOT leads Section 106
resources to adjacent lands to project?	efforts under an agreement with the Federal Highway Administration,
· Will ADOT project develop "Historic Properties Treatment Plan" to	who has the ultimate
protect and preserve cultural	responsibility for Government-to-Government consultation. The
resources?	FHWA can be contacted at any
· Will ADOT do any "Ethnographic Study" done for cultural resources	time if their participation is desired. I have included responses to your
at sites?	questions below. As the
· In the "Unanticipated Discovery Plan" if you could contact THPO if	Long Range Plan identifies future potential projects, we have not
any cultural resources might	completed the cultural resource
be found working on project.	analyses yet. As individual projects are programmed, we follow the
· Will ADOT be able to hire "Tribal Monitors" for project?	Section 106 and State Act
· In Northern Arizona the "Salt Song Trail" will be impacted from	processes.
development on original	1. The THPO would like to request copy of "Class III Cultural Inventory
reservation lands and ancestral lands. The Salt Song Trail is "Cry Song"	Resource
the Paiutes and	Report" on project
Chemehuevi still practice today which, encompasses big cultural	As projects develop, we always consult the Tribes when on Tribal land
landscape area.	or when Tribal
· Regarding "Beautification" on ADOT project the tribe would like to	cultural resources are involved. It is also our policy to consult the
have some input in design?	Tribes on new Class III
· Will there be a "Viewshed Analysis" be conducted for project?	reports as well. As these long range projects develop, we will consult
To enable you in planning and avoiding any potential impacts to	your office as these
cultural and natural resources	conditions apply. Currently Moapa Band of Paiute Indians is consulted
significant to the Moapa Band of Paiutes tribe, please keep us	when we have
informed of your actions.	projects within the Moapa Band of Paiute Indians ancestral claims

ADOT LRTP Inquiry or Complaint	ADOT LRTP Response
If you have any questions, please contact Darren Daboda, THPO at	area, as identified on the
(702) 865-2787 ext. 92 or by email at	Arizona SHPO Government-to-Government consultation toolkit:
moapathpo@moapabandofpaiutes.org.	https://sites.google.com/view/az-consultation-toolkit/home. Use of the SHPO toolkit is a
	recent policy change. Prior to its use, we relied on boundaries that were determined during
	previous consultations, and depicted in our ADOT Portal database.  We recently determined
	that this database is outdated, and discontinued its use.
	2. I have question about ADOT project impacted "by Area of Potential Effects" on
	Private Lands and what mitigation measurements will ADOT take
	place to protect
	and preserve cultural resources to adjacent lands to project?
	We work out mitigation measures through the consultation process.
	Our standard methods
	are to flag and avoid sites. When avoidance is not possible, we typically monitor and have a
	monitoring and discovery plan written. For major impacts, we consult on the appropriate
	mitigation with the Tribes, whether it is data recovery, ethnographic study, or creative mitigation.
	3. Will ADOT project develop "Historic Properties Treatment Plan" to protect and
	preserve cultural resources?
	Yes, we develop HPTPs regularly on projects that will have an adverse effect. As the
	individual projects identified in the Long Range Plan are programmed, we will complete
	consultation and determine the appropriate mitigation actions.

ADOT LRTP Inquiry or Complaint	ADOT LRTP Response
	4. Will ADOT do any "Ethnographic Study" done for cultural resources at sites
	We complete ethnographic studies as deemed appropriate through consultation on a project-by-project basis
	5. In the "Unanticipated Discovery Plan" if you could contact THPO if any cultural resources might be found working on project Yes, our standard is to update Tribes when there are unanticipated
	discoveries. If the project is within your ancestral claims area, we will notify your office.  6. Will ADOT be able to hire "Tribal Monitors" for project?  We typically accommodate requests to hire Tribal monitors when on
	Tribal lands, or when specific cultural resources of concern to a specific Tribe are involved. This is determined on
	a project-by-project basis through the consultation process. 7. In Northern Arizona the "Salt Song Trail" will be impacted from development on
	original reservation lands and ancestral lands. The Salt Song Trail is "Cry Song"
	the Paiutes and Chemehuevi still practice today which, encompasses big cultural landscape area.
	We would be interested to consult with you regarding the Salt Song Trail, if appropriate. We
	want to identify projects that could impact the Trail/landscape. We would be happy to
	discuss this with you.  8. Regarding "Beautification" on ADOT project the tribe would like to have some

ADOT LRTP Inquiry or Complaint	ADOT LRTP Response
	input in design?
	The Historic Preservation Team consults on impacts from design
	when there is a nexus to
	Section 106; for example, the designs having a visual impact on a
	Historic Property. Outside
	of Section 106/State Act consultation, our recent standard is to have
	Rebecca engage the
	Tribes early in the design process, and to invite them to meetings. We
	will determine the
	preferred level of involvement on a given project, and invite those
	who are interested.
	9. Will there be a "Viewshed Analysis" be conducted for project?
	We do not complete a viewshed analysis for every project, but we will
	do it for projects that
	will introduce noticeable visual changes in any sensitive surrounding
	areas (major widening,
	new structures, new roadways, etc.) or are on Forest/BLM lands that
	have scenic objectives.
	We have a project website for visual resources that describes our
	approach to visual resource
	analysis and viewshed considerations for projects:
	https://azdot.gov/business/environmental-
	planning/guidance-federal-aid-projects/visual-resources. As for the
	Section 106/State Act
	requirements, we do consider visual impacts and include them in our
	Area of Potential
	Effects definitions.
	We look forward to working with you as these future projects are
	programmed. Your letter is
	timely, as we are also ramping up an effort to visit each Tribe to

ADOT LRTP Inquiry or Complaint	ADOT LRTP Response
	assess our consultation protocols and performance. We sent a separate letter detailing this effort earlier in the week, and welcome the opportunity to discuss your priorities in detail. Please
	feel free to reach out to us at any time with any questions or concerns you may have. Our Tribal Liaison, Rebecca Clarke
	Robinaugh can be reached at (623) 301-0496 or at rcrobinaugh@azdot.gov. Please feel free to contact me at (480) 486-0049 or at drucker@azdot.gov and I will be
	glad to assist you. Sincerely,
	Danny Rucker, MA, RPA Cultural Resources Program Manager

ADOT LRTP Inquiry or Complaint	ADOT LRTP Response
The online commenting system would not let me complete my comment, it seemed to break at the "Captcha" step. I use Opera	Thank you for contacting the Arizona Department of Transportation regarding the Long Range Transportation Plan (LRTP). Your comments
browser.	are important to us and have been shared with the appropriate members of our team for review. We will share more information on
Here is my comment:	the LRTP as it becomes available.
The plan seems to be more business as usual, which will lead to continued failure.	
If Arizona is going to break out of the endless road	
building/maintenance, we need different priorities: fast rail from	
Tucson to Phoenix, and then from Phoenix to Flagstaff.	
Local public transportation must be prioritized. It is probably hard for	
a department that is responsible for roads to look beyond that, but	
let's take a few cycles and solve the real problems, spending only maintenance money on roads while we build a better Arizona, and all	
that economic prosperity that that entails.	
thanks,	
Tom	
Scott's portion had audio trouble, barely intelligible, his voice dipped	Thank you for contacting the Arizona Department of Transportation
for part of ea. sentence. Otherwise, the format was so general as to be not very informative. Keeping the public in the loop is important,	and your participation in the Long Range Transportation Plan (LRTP) virtual meeting. Your comments are important to us and have been
yes, but keeping the info so general is not helpful. Would appreciate	shared with the appropriate members of our team. At this time ADOT
more specifics, though that would understandably garner more	is gathering community input to understand Arizonan's needs and
negative input, though do more than just superficially have the public	wants so they can be reflected in the priorities for the transportation
"approve" the plan. If THAT is the object, shame on you.	system. The community feedback received from across the state will the be used to set the priorities for the 2050 Long Range
	Transportation Plan. A draft of the plan is expected to be shared for
	public comment in May of this year.

ADOT LRTP Inquiry or Complaint	ADOT LRTP Response
Hello – I feel like I'm driving in a third world country driving south on I17 between Flagstaff and Sedona. A month ago when the highway was dry I was almost run off the highway near Kellys Canyon by an Amazon semi tractor trailer that had to swerve suddenly to avoid an ENORMOUS patch of rough surface in the right lane that I'm sure he thought might cause him to lose control. PLEASE fix I 17 – it is unsafe and will cause accidents in it's present shape. Our state economy is booming but you wouldn't know that from the state of this highway.	The Long Range Transportation Plan is not project specific. It is a policy document that helps ADOT set overall priorities for the next 25 years based. To learn more about potential projects, please visit ADOT's project web page at azdot.gov/projects or email projects@azdot.gov.
Barbara Jenkins  Does the LRTP 2050 include priorities, investment types or policies for air transportation? If so, what are they? If not, please consider including air transportation in the plan.	Thank you for contacting the Arizona Department of Transportation regarding the Long Range Transportation Plan (LRTP). Your questions have been shared with the appropriate members of our team for
Jordan D. Feld	follow up. We will contact you with more information soon.
It's my opinion that rebuilding the I10 and Jackrabbit Trail	Thank you for contacting the Arizona Department of Transportation.
interchange should be as soon as possible. It's the original	The Long Range Transportation Plan is not project specific. It is a
interchange and is in dire need of a rebuild. Jackrabbit is controlled	policy document that helps ADOT set overall priorities for the next 25
by stop signs and is only one lane in each direction. The greatly	years based. To learn more about potential projects, please visit
increased traffic from ongoing development, both north and south of I10, makes it a nightmare to get on and off the freeway.	ADOT's project web page at azdot.gov/projects or email projects@azdot.gov.
Top priority: Rte 40 in Flagstaff. We've had to travel on unpaved road	Thank you for contacting the Arizona Department of Transportation.
way too long. Rte 17 south from Flagstaff to below Ft. Tuthill.	The Long Range Transportation Plan is not project specific. It is a
HORRIBLE Condition. Thank	policy document that helps ADOT set overall priorities for the next 25
	years based. To learn more about potential projects, please visit
	ADOT's project web page at azdot.gov/projects or email
	projects@azdot.gov.

ADOT LRTP Inquiry or Complaint	ADOT LRTP Response
As a resident of Ahwautukee Foothills, I am especially concerned about the lack of traffic law enforcement in the valley. Obviously we need more police and or traffic cameras to identify violators of these laws and hold them accountable. The current environment is putting residents at great risk every time they venture out on the road. The traffic situation is reducing the quality of life for people living in the valleyespecially older residents.  I applaud the actions taken to install the much needed traffic light at Liberty and 32nd St. by the high school. Now it is imperative that drivers obey the signal.  Please keep up the efforts to improve our road safety.	Thank you for contacting the Arizona Department of Transportation. The Long Range Transportation Plan is not project specific. It is a policy document that helps ADOT set overall priorities for the next 25 years based. To learn more about potential projects, please visit ADOT's project web page at azdot.gov/projects or email projects@azdot.gov.
Thank you.	
Carol Stolte	

ADOT LRTP Inquiry or Complaint	ADOT LRTP Response
regarding issues related to interstate 89, I am a resident of Wilhoit and use the White Spar 2-3 times weekly from Wilhoit to Prescott. Here are a few suggestions based upon my experience over the last 7-8 years.  Add signs that say: -"Slow traffic use turnouts." No signs currently exist to inform drivers to pull over Provide additional 2 lit signs at south 89 White Spar- Wilhoit and north 89 Prescott that states essentially 'semi trucks are prohibited'. I've had several near miss accidents with semis on the Spars and have witnessed several serious accidents involving semis on the Spars. They have no business driving there! - Maintain seasonal repair of 89 due to extreme weather conditions i.e. road freezes and causes chuck holes and significant damage. Falling rock is a daily issues on the Spars and needs daily maintenance. I ruined the undercarriage of my BMW and had damages of \$1000+ to repair undercarriage due to rock falls on the Spars last year Provide DPS staff to regularly patrol Spars to ticket and thus enforce driver safety Add additional signs to inform of bicyclists on the road. Currently, no signs are posted.	Thank you for contacting the Arizona Department of Transportation. The Long Range Transportation Plan is not project specific. It is a policy document that helps ADOT set overall priorities for the next 25 years based. To learn more about potential projects, please visit ADOT's project web page at azdot.gov/projects or email projects@azdot.gov.
Please add my input to your meeting and please take serious action regarding my comments.	
I also wanted to add Hwy 60 to the list. It is full of holes and from Congress to the T turn is chug holes and gravel. Please add this road to the list of repairs.	

ADOT LRTP Inquiry or Complaint	ADOT LRTP Response
During the March 9 virtual meeting, one of the speakers presented a slide that slows the timeline of the 2050 ADOT LRTP from start to final approval.	All of the material presented during the meeting can be found on the study web page within the virtual room, including the study input timeline.
Can you email me the timeline with steps?	
If drivers aren't safe, then neither are pedestrians, cyclists, bicyclists nor transit riders. Surfaces are appalling in the maricopa county highways-deadly for motorcyclists. Twenty years ago the population was smaller but it wasn't regular for people to be able to enter freeways the wrong way!! Fix that!  Before adding EV infrastructure or additional roadway, fix the existing ones and save money for the future. Arizona way over-spends compared to states with much more extreme conditions. Also, try not to close the only arteries between cities completely-leave a lane open and mark the change earlier in the traffic so people not used to driving 75 can adjust safely. Recent lane reductions on I-10 were not marked far enough in advance for drivers to adjust.	Thank you for contacting the Arizona Department of Transportation and your interest in the Long Range Transportation Plan (LRTP). Your comments are important to us and will be shared with the appropriate members of our team. We will share more information on the LRTP as it becomes available.
I recently attended the zoom Long Range Transportation 2050 Plan virtual meeting on March 9, 2023.  I was glad to hear that there's consensus among the majority of Arizonans that we're most interested in repairing and maintaining our current infrastructure. That's great!	Thank you for contacting the Arizona Department of Transportation and your interest in the Long Range Transportation Plan (LRTP). Your comments are important to us and will be shared with the appropriate members of our team. We will share more information on the LRTP as it becomes available.
My primary concern with the plan is not seeing or hearing any mention of habitat and wildlife protections as we move forward. Roads, highways, and freeways are perilous and boundaries for wildlife to cross. They are also a dangerous hazard for drivers. So structures like wildlife bridges and underpasses are critical. It is safer for humans, and animals. And they help to reduce habitat fragmentation, which is deeply important. I also strongly urge you to minimize additional habitat fragmentation, degradation, and destruction by minimizing new infrastructure for motorized	

ADOT LRTP Inquiry or Complaint	ADOT LRTP Response
passenger vehicles and tractor trailer trucks. I understand this is easier said than done. But preserving the environment and the plants and animals that live within it ends up being about self-preservation. It is becoming ever-more evident that human survival will depend on the overall health of the planet. So our stewardship is essential. It will require more inconvenience for us humans, and perhaps less economic development. But let's do our part here in Arizona by aiming to keep us all alive and well. Thank you.	

ADOT LRTP Inquiry or Complaint	ADOT LRTP Response
I'd like to see Arizona increase its support for alternatives to car travel. What we need is a mix of transit, and infrastructure for pedestrians and people who ride bicycles. Tucson has made a good start on this, with the loop that it has built for bikes, but we need to do more.	Thank you for contacting the Arizona Department of Transportation and your interest in the Long Range Transportation Plan (LRTP). Your comments are important to us and will be shared with the appropriate members of our team. We will share more information on the LRTP as it becomes available.
Our future requires us to move away from fossil fuels. Electric cars are part of the mix, but they are not a solution in themselves. They require rare earth metals, and we still have to power them mainly through the electricity grid (local solar charging is rare).	
My vision for the future of cities in Arizona is fewer cars, and more people on bikes, on foot, and on transit. The experience of Tucson and other cities is that if you built good alternative infrastructure, people are willing to leave their car at home and travel by bicycle or transit.	
My vision for the future of intercity travel in Arizona is fast trains, initially between Tucson, Phoenix, and their respective airports. We should not build any more intercity highways (I-11, for example, should NOT go ahead).	
We need to make plans along these lines. We cannot keep relying on cars for our transport. We need to build city infrastructure that gets us off fossil fuels, but NOT merely by switching to electric cars.	
Best Regards,	

ADOT LRTP Inquiry or Complaint	ADOT LRTP Response
Please complete the Lion Springs section of Hwy 260. I know it's in the plan, but please don't let the funding be siphoned to another project.	Thank you for contacting the Arizona Department of Transportation. The Long Range Transportation Plan is not project specific. It is a policy document that helps ADOT set overall priorities for the next 25 years based. To learn more about potential projects, please visit ADOT's project web page at azdot.gov/projects or email projects@azdot.gov.
Hello, You never responded to my question about how you would be setting up charging stations on I-17, I - 40 and I-10 Before 2030's deadline and on tribal lands/Indian Country?	The Long Range Transportation Plan is not project specific. It is a policy document that helps ADOT set overall priorities for the next 25 years based. We are copying the Arizona Electric Vehicle Plan Team at azevplan@azdot.gov so that they may provide you more information.
I have to drive down Highway 60 at least twice a week to get to Surprise for doctor appointments. The road is a disaster. cars are swerving all over the road to avoid potholes.  They patch the potholes and the next day they are worse. The entire road needs to be repaved not patched. This is a main road from Vegas to the Phoenix area and there is no excuse for the condition the road is in. Especially after this amount of time.	Thank you for contacting the Arizona Department of Transportation. The Long Range Transportation Plan is not project specific. It is a policy document that helps ADOT set overall priorities for the next 25 years based. To learn more about potential projects, please visit ADOT's project web page at azdot.gov/projects or email projects@azdot.gov.
I won't be at the meeting tonight but wanted to give thoughts.  I would like to make sure that any city roadways have large enough bike lanes to be safe for the riders. We often have none or lines that are too close to the edge and I would like to make sure we are safe on any new roads.	Thank you for contacting the Arizona Department of Transportation and your interest in the Long Range Transportation Plan (LRTP). Your comments are important to us and will be shared with the appropriate members of our team. We will share more information on the LRTP as it becomes available.
Secondly, I would like to make sure that as much as we are building new roadways, that we will be portioning money to set aside for repairs of existing roadways. I would hate to see all the money dumped into new roadways and not upkeep the existing streets. We will have more traffic as more people move to the area.	

#### **ADOT LRTP Inquiry or Complaint**

I attended the virtual meeting on March 22nd 2023. While I found the budgeting and funding information interesting, I was expecting much more information about the actual long term plan. There were a couple questions about transit that were quickly dismissed by saying ADOT does not operate transit and mainly deals with highways

If the ADOT priority is highways and interstates, that should be the discussion. The ADOT website notes the vision of "Becoming the safest, most reliable transportation system in the nation." Simply put, that should be the long term plan. From the 2050 Long-range transportation plan website, the priorities for investment are Modernization, Preservation and Expansion. I think safety is the simple priority.

and interstates. The categories on the website are Bicyclists, Drivers, Pedestrians and Transit Riders. Each topic has a short description but

from the meeting, these categories confuse the issues.

I just returned from a trip that included 3 main interstates and several state highways within Arizona. In the last three weeks, I have driven SR95, SR72, US60, SR74, I17, I10, SR80, US191, returning on I40, I17, SR89A, SR169, SR89, historic 66 (because it is better road than I40), then I40 to SR95. Every one of these roads include large sections that I could not maintain the speed limit safely. From potholes, deteriorating patchwork, bad bridge transitions, and poor road conditions, sections of these roads are unsafe. On I17 south of Flagstaff, I really appreciate the 'rough road' sign posted a few feet before miles of dangerous road. Within a couple miles, I saw cars with flat tires, a fifth wheel RV that lost control and was in the center divider and a Car transport semi that had to stop because a car was in

#### **ADOT LRTP Response**

Thank you for contacting the Arizona Department of Transportation and your interest in the Long Range Transportation Plan (LRTP). Your comments are important to us and will be shared with the appropriate members of our team. We will share more information on the LRTP as it becomes available.

ADOT LRTP Inquiry or Complaint	ADOT LRTP Response
danger of falling off. This is a dangerous piece of road. It is not SAFE. I40 from Kingman to SR95 is not SAFE.	
The priority for the long range plan must be safety. Shiny new guardrails, new bike lanes and signs with cute sayings on them may be fun. If the road surface is unsafe, ADOT is not keeping the vision of SAFE roads.	

Appendix K—Public Meeting Comments

# Virtual Meeting Comments

ADOT Inquiry or Complaint	ADOT Response
Why is ADOT insistent on putting in roundabouts on US 93? We don't need the roundabouts. Instead ADOT should fix the potholes on US 60.	The LRTP is a policy based plan that sets priorities and recommendations based on projected needs and revenues. It doesn't address individual projects. ADOT is currently accepting comments on the Five Year Transportation Facilities Program and that may be a better avenue to provide your comment. However, your comment will be captured for the meeting record.
I would like to see ADOT work with ADEQ to enforce emissions in Sedona. We are a small town but have 4 million visitors. We have an outdated highway in the middle of town that creates pollution and is not pedestrian-friendly. I would like to see ADOT acknowledge that our population and climate are changing. Rural Arizona feels like it's neglected. Maricopa County has done more for complete streets for pedestrians. We need to connect these towns with outdated highways in the middle of them. Also why isn't ADOT focused on rail between Phoenix and Flagstaff?. That would be much more equitable to our population. We would have more walkable cities and could travel more quickly between towns. Is ADOT considering that at all?	The only counties currently requiring emissions testing are Maricopa Pima and Pinal counties. It's not required by ADEQ for other counties. Regarding passenger rail in the needs analysis, one of the needs identified in ADOT'S LRTP was \$17.5 billion for passenger rail based on the Phoenix Tucson intercity passenger rail study. The cost was originally estimated at \$8.5 billion but has been adjusted for inflation. There has not been a study from Phoenix to Flagstaff.
Can ADOT reach out to the Chapter houses to provide an interpreter in Navajo for the elders for them to participate?	The study team will take this request under consideration. The study team has been conducting outreach with the Navajo Nation.
Have the sports franchises in Phoenix been involved in discussions related to large events in terms of transportation and how to make it more convenient to attend those events? What kind of input did they have in the LRTP?	The LRTP is not project based. However, ADOT is involved as a participant on the committees for the Super Bowl and other large events to coordinate regarding managing traffic for the events.
How does ADOT take into consideration land use as it relates to transportation? These two things are interconnected.	ADOT is not a land management agency. However if ADOT is contacted by other agencies about impacts to ADOT facilities the agency may be involved

ADOT Inquiry or Complaint	ADOT Response
I am a transit user and former bus driver. Safety and maintenance are interchangeable and really need to be more important than mobility. We need to have the money to maintain what is built. Can we gear the plan to be more focused on safety and maintenance?	ADOT values maintenance and safety as the top priorities for the system. Preservation is specifically related to preserving ADOT assets in a good condition. Maintenance is often lumped into preservation but really it covers things like litter control, slurry and crack seal, and removing items from the highway. They come from different sources of funding.
How does ADOT plan to address revenue shortages due to increasing cost of construction and diminished revenues to EV usage etc.?	ADOT does not define or establish how revenue is passed into law. ADOT can only enforce and plan for projected revenues in the Highway User Revenue Fund (HURF) from gas taxes and user fees. As revenues decrease and costs continue to grow, it becomes more difficult to plan. That is why ADOT updates the LRTP every five years and also updates its Five Year Transportation Facilities program each year to reflect updated revenues and needs.
Arizona has the highest pedestrian fatality rate in the US and the US has one of the highest rates in the world. How does the LRTP address this issue of pedestrian fatalities?	As part of our discovery process and identification of needs, safety-related items are considered in that process. ADOT does identify specific strategies to address safety for all modes of transportation as part of the Strategic Transportation Safety Plan.
What are the plans to release information about projects?	The LRTP is not project specific. The current tentative Five Year Transportation Program has been released and is available for public comment. The plan is available for review and comment at: https://azdot.gov/planning/transportation-programming/tentative-five- year-program

## Telephone Town Hall Polling and Questions

During the course of the telephone town hall, 41 attendees requested to speak. 6 questions were answered live on-air ("Talked and Read Participants"), and 35 additional attendees submitted questions (Speaker Queue). An additional 11 participants joined the speaker queue but were removed from the queue ("Sent Back") due to non-responsive or abusive answers.





Started at 21:00:37, Duration 01:00:48 Average Acceptant Duration 4.61 MAX Number of People in Conference 2084

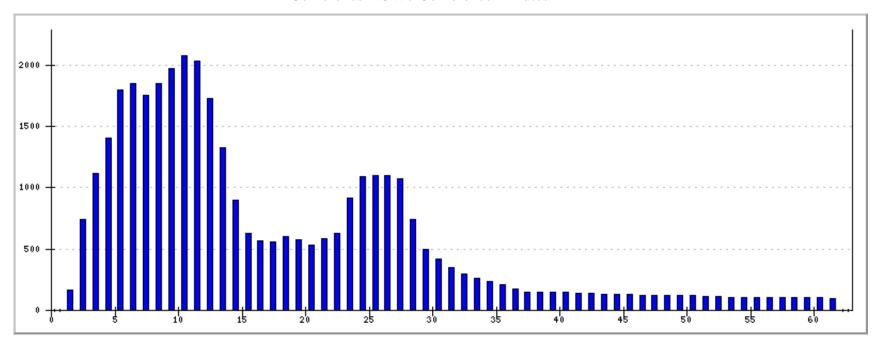
## **Answered Calls**

Name	Number
Selects For Event	65,840
Accepts	8,455
TF Calls	17
Toll Inbound Calls	0
Answering Machines	14,997
Declines	3,892
Total Answered Calls	27,344
Talked	6
Speaker Queue	35
Screener Queue	36
WEB Participants	0





## In Conference NOW / Conference Minutes



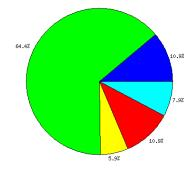




## **Polling Questions**

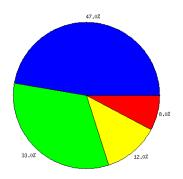
# 1 How did you learn about the telephone town hall?

ID	Answer	Responded	% of total
1	Text Message	20	11
2	Phone call	117	65
3	Newspaper ad or news story	10	6
4	ADOT email or Social Media	20	11
5	Word of Mouth	14	8



# 2 What ADOT infrastructure needs would you like to know more about?

ID	Answer	Responded	% of total
1	Pavement and Bridge Needs	28	47
2	Mobility and Safety Needs	20	33
3	Freight and Commerce Needs	7	12
4	Other Facilities like state ports of entry and the Grand Canyon	5	8

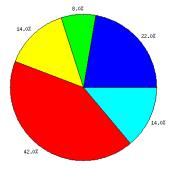






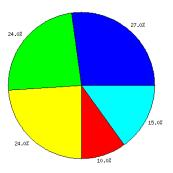
# 3 What ADOT stewardship needs would you like to know more about?

ID	Answer	Responded	% of total
1	Public transit needs	11	22
2	Aviation infrastructure needs	4	8
3	Passenger rail needs	7	14
4	Statewide planning funding	21	42
5	Environmental funding	7	14



# 4 What's the most important priority for future transportation investment?

ID	Answer	Responded	% of total
1	Preservation and Maintenance	11	27
2	Expansion	10	24
3	Modernization	10	24
4	Accessibility	4	10
5	Innovation	6	15







## **Talked and Read Participants**

#### ID) Name, Address, Phone/Comment

1) Anne Dorre, 675 Country Club Dr., Kingman, AZ, 86401, 9285292027

(Jim)(Northwest, AZ)() TALK: (SR) What's the maintenance amount for this year, and what was it for last year?

2) Eduardo Martell, 3013 E Boston St., Gilbert, AZ, 85295, 4802739823

(Derek)(Gilbert)() TALK: (AM) What is the vision for the future of the program that will support the infastructure?

3) Richard Auchinleck, 270 W Palma Dr,, Green Valley, AZ, 85614, 5206391607

(Richard)(Green Valley)() TALK: (AM) Bike plains matinence with the debris destroying tires? Cost per mile for maintaining the roads as compared to other states?

4) Lori Miller, 3792 E Longhorn St,,San Tan Valley,AZ,85140, 6234512468

(John)(Phoenix metro)() TALK: (SR) (Please read) I'm not familiar with the LRTP. Can you give me some basic info on your mission, and who y'all are?

5) Janet Woodworth, 12727 W Glendale Ave Lot 140, Glendale, AZ, 85307, 6233407649

(Isaac)(Tempe (Temp-EE))() TALK: (SR) What's ADOT's commitment to sustainable public transportation?

6) julie helsel, "4252682610,,85143, 4252682610

(julie helsel)(Pinal County)() TALK: (SR) (puh-nal) Are there any plans to stop putting so much money into the north-south corridor? There are other roads around here that need attention.

www.teletownhall.com (877)-536-0565 page 5 / 13





## **Speaker Queue**

# ID) Name, Address, Phone/Comment 1) Janice Montgomery, 15498 N 176th Ln, Surprise, AZ, 85388, 6234449900 (Walter)(Surprise)() REQ: (AM) Looking for more rest areas with more room and places for their pets to be able to walk around? 2) Carlotta Suchil, 8045 S Calle Bella Vis,, Guadalupe, AZ, 85283, 4807737811 (Norma)(Tempe)() REQ: (AM) Do you communicate with the developers so that there is the appropriate amount of services available? 3) Pamela Stiver, 1175 N Solar Dr., Vail, AZ, 85641, 5207625243 (Don)(Vail, AZ)() REQ: (SR) Interstate 10 is only two lanes here in Vail. Are there any plans to widen this interstate to accommodate all the development out here? 4) George Ortiz, 650 E Elliot St,,Florence,AZ,85132, 5208682373 (George)(Florence)() REQ: (AM) NR 5) Paul Lawrence, 10143 W Shasta Dr., Sun City, AZ, 85351, 8564595219 (Ruth)(Sun City, MARICOPA, AZ, (R))() REQ: (EK) I ride a van to a center everyday. When they drive the seniors across those bumpy roads it is very hard on us. It upsets my stomach. I dont know if I'll be able to keep going to the center because the roads are so bad? 6) Cheryl Fairbanks, 6837 W Robert E Lee St,, Glendale, AZ, 85308, 6232555675 (Cheryl A Fairbanks)(Glendale, MARICOPA, AZ, (R))() REQ: (SR) NR 7) Susan Strahl, 723 N Dungan Dr., Mammoth, AZ, 85618, 5204870245 (Susan Kim Strahl)(Mammoth, PINAL, AZ, (R))() REQ: (EK) accident 0 push 8) Sequita Bridges, 1254 E Evelyn Dr., Casa Grande, AZ, 85122, 3093105002 (Richard)(Casa Grande (Gr-on-d))() REQ: (EK) What is the current status of widening of I-10 between Phoenix and Casa Grande?

www.teletownhall.com (877)-536-0565 page 6 / 13





9) Brian Langford, 2409 E Jerome Ave, Mesa, AZ, 85204, 4802424053

(Brian)(Mesa)() REQ: (AM) If the DOT is planning on going toward electrical what plan would you have in place to accommodate all the electrical for the grid?

10) Aaron Swinney, 4629 S Milly Ct,, Gilbert, AZ, 85297, 4802529417

(Gina)(Shinigs)() REQ: (SR) No q yet

11) Jasper Mcgavock, 3500 S Tomahawk Rd Lot 123,,Apache Junction,AZ,85119, 4802624068

(Jasper)(Apache Junction)() REQ: (AM) NR

12) Travis Bodine, 162 W Knox Rd, Tempe, AZ, 85284, 4803106976

(Travis)(Tempe)() REQ: (AM) NR

13) Charles Jackson, 6131 E Cicero St., Mesa, AZ, 85205, 4803432937

(Charles Eugene Jackson)(Mesa, MARICOPA, AZ, (D))() REQ: (SR) I bought an electric scooter because of the ridiculous gas prices. Are there any plans to make the streets more scooter friendly? After buying it I found out there were only certain streets that I could even have it on. Is there any thought being given to this issue?

14) David Button, 1680 E Linda Ln, Chandler, AZ, 85225, 4805180130

(David J Button)(Chandler, MARICOPA, AZ, (R))() REQ: (EK) Saw on news that we are planning to be carbon neutral? What info do you have?

15) Devin Arbuthnot, 6658 E Stacy St,,Florence,AZ,85132, 4806957719

(Devin John Arbuthnot)(Florence, PINAL, AZ, (D))() REQ: (EK) Public Transportation - I feel having more robust public transportation would alleviate some of the traffic congestion?

16) Matthew Poole, 8161 E Keats Ave Unit 384, Mesa, AZ, 85209, 4807767769

(Matt)(Mesa, MARICOPA, AZ, (N))() REQ: (EK) Please speak to decisions made regarding on/off ramps to interstate. EX. Baseline & Hampden?

17) Jodean Gingerich, 1717 S Jentilly Ln Apt 1007, Tempe, AZ, 85281, 6023707774

www.teletownhall.com (877)-536-0565 page 7 / 13





(Jodean)(Tempe)() REQ: (AM) Have you considered working with Atonomus driving for people with repeat offenders traffic violations?

18) Sue Lim, 5325 W Butler Dr Apt 123, Glendale, AZ, 85302, 6024817855

(Sue Lim)(Glendale, MARICOPA, AZ, (N))() REQ: (SR) NR

19) Gilbert Ponce, 10343 W Missouri Ave, Glendale, AZ, 85307, 6029094913

(Kerry)(Peoria)() REQ: (EK) 101 specifically, at one point I heard they were going to use recycled tires, instead of asphalt, to make the 101 more quiet? I live about a quarter mile away from the 101 and the traffic is loud.

20) John Trigg, 627 N Overland, Mesa, AZ, 85207, 6106367388

(John Joseph Trigg)(Mesa, AZ)() REQ: (SR) The main highways going through the valley were blacktopped. It's much smoother on the roads that were diamond grinded. Why not just stick with concrete?

21) Marisela Galindo, 6626 N 62nd Ave, Glendale, AZ, 85301, 6236962582

(Alex)(Glendale, MARICOPA, AZ, (N))() REQ: (EK) Bus stops - they just drive on by? dont wait for you to get on?

22) George Bochis, 6894 W El Cortez Pl,, Peoria, AZ, 85383, 7739319198

(George Ioan Bochis)(Peoria, MARICOPA, AZ, (R))() REQ: (EK) I am a road trucker, all over USA. Interstates and highways in AZ are very bad. I17 Flagstaff, all I40, parts of I10, highway 3 - it is like driving off road. I had damaged to my truck last year. Are there any plans to repair the interstates/hwys? Any plans to build more parking spaces for trucks? Suggestion: I know some private parties who want to open places for trucks to stop around the state, but locals would not approve it?

23) Matthew Massena, 1629 E Laguna Rd, Mohave Valley, AZ, 86440, 9284442842

(Matthew Antony Massena) (Mohave Valley, MOHAVE, AZ, (R))() REQ: (EK) What does ADOT have planned for Mohave County emissions expansion?

24) Lee Goodwin, 107 W Reno Dr., Tonto Basin, AZ, 85553, 9289782421

(Lee)(Hela County)() REQ: (AM) NQ

25) Allen Gjersvig, 1244 E Granada St., Mesa, AZ, 85203, 4802510905

www.teletownhall.com (877)-536-0565 page 8 / 13





(Shara)(Mesa, Text Opt-in VIP, AZ)() REQ: (EK) NE Scottsdale backup in transportation and not a lot of space to add on to the roads. Traffic circle on Dynamite. How will you control the flow of traffic?

26) Jeffrey Brand, "2014004668, 85365, 2014004668

(Jeffrey Brand)(Yuma)() REQ: (EK) Objectives/priorities for pedestrian/bicycle transportation?

27) neil kleinman, "5202486984, 85718, 5202486984

(Neil)(Tucson)() REQ: (SR) Regarding interstate 10. Are there any plans to expand that interstate? That interstate is way to heavily traveled to only be two lanes.

28) William Regner, "9286349316,,86324, 9286349316

(Bill)(Verde Valley)() REQ: (SR) (Ver-dee) What future plans for north-south redundancy do y'all have planned?

29) Bill Robertson, "5053609988, 85138, 5053609988

(Bill Robertson)(Maricopa)() REQ: (SR) Has a comment concerning state rd 347. (Didn't want to ellaborate)

30) Isaac Blake, "6023583548,,85541, 6023583548

(Isaac Blake)(Maricopa County)() REQ: (SR) I'd like to understand more about where you're going to include broadband expansion along the highways? Is there a plan to address the dead zones?

31) Joe Stevens, "9282312773, 85390, 9282312773

(Joe)(Winkenburg)() REQ: (AM) What will be done to facilitate rt60 and 74 to connect to highway 93?

32) Maggie, CA, 9094379394,

(Maggie)(Yuma)() REQ: (EK) Public transportation - why not more busses running longer routes?

33) Richard, UNKNOWN, 5054149471,

(Richard)(Phoenix)() REQ: (EK) What are the future improvements to the light rail? and what challenges, if any, are we facing in regards to those improvements?

www.teletownhall.com (877)-536-0565 page 9 / 13





## 34) Ellen, AZ, 6028201264,

(Ellen)(Scottsdale)() REQ: (AM) How do we stack up with other states as far as funding goes?

#### 35) Katie, AZ, 6026679090,

(Katie)(Levine (la-veene))() REQ: (EK) Expansion of Hwys - where do we find the info regarding when a project will occur or the placement of a new hwy or expansion?

www.teletownhall.com (877)-536-0565 page 10 / 13





page 11 / 13

## **Sent Back**

Sent Data		
ID) Name, Address, Phone/Comment		
1) Marilee James, 11205 E 35th Pl Unit 66,,Yuma,AZ,85367, 9283055194		
(Marilee A James)(Yuma, YUMA, AZ, (N))() BACK: (EK)		
2) Michelle Baker, 5541 W Camino Vivaz,,Glendale,AZ,85310, 6235818727		
(Michelle M Baker)(Glendale, MARICOPA, AZ, (D))() BACK:		
3) Martha Scott, 14950 W Mountain View Blvd Apt 6110,,Surprise,AZ,85374, 2193631175		
(Martha)(Surprise)() BACK: (AM) NR		
4) Kathryn Provost, 23005 N 74th St Unit 2017,,Scottsdale,AZ,85255, 4802010458		
(Kathryn Ann Provost)(Scottsdale, MARICOPA, AZ, (R))() BACK:		
5) Lorenzo Carrillo, 1265 W Green Tree Dr.,San Tan Valley,AZ,85143, 4802448667		
(Lorenzo)(San Tan Valley)() BACK: (AM) NQ		
() V-sun Var-Illians 925 E 0d St Mars A7 95202 4904570024		
6) Karen Knedlhans, 835 E 9th St., Mesa, AZ, 85203, 4804570024		
(Karen Jeanette Knedlhans)(Mesa, MARICOPA, AZ, (R))() BACK:		
7) Glen Rogers, 21400 N 106th Ln,,Peoria,AZ,85382, 4804657807		
(Glen Bradley Rogers)(Peoria, MARICOPA, AZ, (R))() BACK:		
8) Jeffrey Carter, 9836 E Wood Dr., Scottsdale, AZ, 85260, 4807660302		
(Jeffrey D Carter)(Scottsdale, MARICOPA, AZ, (N))() BACK:		





Laurie Greenberg, 1951 N 64th St Unit 6,,Mesa,AZ,85205, 9096460508
aurie Ann Greenberg)(Mesa, MARICOPA, AZ, (D))() BACK: (SR)
) Cindy Graber, ,,6024303937,,85021, 6024303937
indy)(6024303937, Web Opt-in VIP,)() BACK:
) 6028201264,AZ,6028201264,
)28201264)(UNKNOWN, AZ)() BACK:





# **Non-Connects**

Name	Number
Non Connects	35,753
Faxes	29
Busy	375
No-answer	2,339

## Virtual Room and Website Comments

Comment	ADOT Response
Please continue to fund infrastructure improvement projects in the Buckeye area including	
widening of I-10 to Sun Valley Parkway as well as SR 85. ALL traffic in and out of the	
Phoenix metro area uses this corridor along with ALL the good and services shipped. It is	
essential these corridors keep pace with not only the growth in the west valley but also the	
commerce growth in the entire region.	
Please continue to fund infrastructure improvement projects in the Buckeye area including	
widening of I-10 to Sun Valley Parkway as well as SR 85. ALL traffic in and out of the	
Phoenix metro area uses this corridor along with ALL the good and services shipped. It is	
essential these corridors keep pace with not only the growth in the west valley but also the	
commerce growth in the entire region.	
The covering ADOT put on the 101 freeway surface a couple years ago is terribly noisy and	
is uneven. It looks so badlooks like it is not done yet. The earlier surfacing was much	
better as far as noise to our houses and smooth driving on it (could barely hear it). Looked	
better on wear and tear. Whatever you put on 202 east has holes everywhere. I know \$	
was involved in these decisionbut \$ isn't everything. Please put the better surfacing	
material back on and on future surfacing.	
As a recreational bicyclist who frequently rides the roads of the Verde Valley, I am a strong	
advocate for bicyclists.	
I would like ADOT to support infrastructure that includes bike lanes as well as maintaining	
the right of way of existing bike ways. I would like more signage showing motorists that 3	
feet distance when passing a bike is the law.	
I think the bike lanes and shoulders should be swept more frequently as it would reduce the	
amount of debris that causes flat tires which leads to unsafe situations when the flat must	
be repaired.	
Thank you for allowing me to add my opinions to this survey.	

Comment	ADOT Response
Cycling issues should be considered whenever roadways are to be renewed, added to or eliminated.	
While riders are a minority of the population, riding is becoming more common. If cycling is considered as part of every package, costs can be managed better than attempting to accommodate at a later time.	
Realistically, not all cyclists' desires can be met within a reasonable cost/benefit analysis on every project, but if they are considered when planning is in process, many may be met at little or no impact on the budget.	
For example, shoulders or wider shoulders on roads, rumble strips closer to the roadway instead of in the middle of the shoulder (something that negates the value of a shoulder for cyclists). I am sure there are many other options that professional planners can imagine.	
I remember when accommodating the handicapped population required expensive retrofitting and now seems to be considered on every sidewalk and crosswalk. Though I do not propose a similar legislated mandate by put in place for cyclists, voluntarily applying the same principle here may provide surprising low-cost results.	
Current legislative proposals that would MANDATE that cycling NOT BE CONSIDERED seem to me very short-sighted.	
For maintenance of existing roadways to be effective it must also be done properly, taking ine local conditions. Around Flagstaff there are places where state and interstate highways have been repaired repeatedly because the underlying substructure is unstable, and so traditional repaving or repairing is simply a bandaid fix and the surface begins to subside or collapse within years. This includes when there is a full repaving. These areas require a more advanced engineering perspective to create a sub-base to last for decades, not just years - thereby reducing future maintenance costs.	
I cannot support any additional plans until ADOT keeps up the roads they have. We now have permanent Rough Road signs between the Calif border and Flagstaff on the I40. The road is a disaster. Multiple cars off to the side on the I17 due to flat tires from the potholes. Just got back from a trip through Nevada over snowy passes on US 95 between Reno and	

Comment	ADOT Response
Las Vegas. The road was perfect. Come on Arizona! Arizona highways have been a disaster for the 22 years I have lived in northern Arizona	
I attended the meeting at the aquaplex in Flagstaff, and thought of another concern. I live in Foxglenn, which is a valley directly downwind of I40 and the train tracks. Even though I am a mile away, I hear both of them loud and clear. If there was a hazardous derailment or truck accident, my neighborhood is right in the path. Would it be possible to build a barrier along I40 to protect my neighborhood from the noise and potential pollution? They are very common in Phoenix, but rare up here, except next to NAU. Even a noise absorbing (not noise reflective) wall would be much appreciated. I'd like to be sure ADOT allocates enough funds to match available federal government grant opportunities that come from the recent infrastructure and jobs act (Bipartisan	
Infrastructure Law). It's important that Arizona take advantage of these funding sources for economic development and recruitment competitiveness.	
Please make it legal for semi trucks & trucks with trailers to ONLY drive in the far right lane on our roads. I drive Lyft & I continually observe these vehicles traveling very fast in all lanes. These heavy vehicles put extra wear & tear on our roads & also cause extreme hazards for other vehicles traveling on the roads. I see this all the time on I-10, loops 101, 202 & 303, and the 60 & 51, as well as off-freeway roads. It's to the point I'm about to stop driving Lyft because of the way these vehicles traveling in all lanes. There have been numerous serious accidents & deaths caused by these vehicles. California has had a law from as long ago as I can remember that prohibits them driving in lanes other than the far right. I realize we need the services these vehicles provide, but something needs to change NOW, sooner than later!!	
Please make it legal for semi trucks & trucks with trailers to ONLY drive in the far right lane on our roads. I drive Lyft & I continually observe these vehicles traveling very fast in all lanes. These heavy vehicles put extra wear & tear on our roads & also cause extreme hazards for other vehicles traveling on the roads. I see this all the time on I-10, loops 101, 202 & 303, and the 60 & 51, as well as off-freeway roads. It's to the point I'm about to stop driving Lyft because of the way these vehicles traveling in all lanes. There have been numerous serious accidents & deaths caused by these vehicles. California has had a law from as long ago as I can remember that prohibits them driving in lanes other than the far	

Comment	ADOT Response
right. I realize we need the services these vehicles provide, but something needs to change	
NOW, sooner than later!!	
Please don't waste money on charging stations for the rich and frivolous	
ADOT needs a GOOD Highway Safety Officer(s) that will work 24/7 on ADOT Highways.	
Need better Highway Lane Stripping. Neglected Pot-Holes on ADOT Highways like in	
Wickenburg, Arizona. High Visible signs at both ends of all Guard Rails, and ask, the Safety	
Officer; why do people constantly running into the little reflector signs at both ends of the	
Guard Rails while the little wash(es) that have high reflector signs - there's hardly any	
accidents. I can go on and on but there will be no answers and we will be in line (of cars)	
going up hill on a flat land with no passing lanes. So! there is a lot of issues on Safety on	
ADOT Highways that need to be addressed. Yes, I can tell you where we need passing lanes	
but my vision is to seek better Highway Safety.	
ADOT needs a GOOD Highway Safety Officer(s) that will work 24/7 on ADOT Highways.	
Need better Highway Lane Stripping. Neglected Pot-Holes on ADOT Highways like in	
Wickenburg, Arizona. High Visible signs at both ends of all Guard Rails, and ask, the Safety	
Officer; why do people constantly running into the little reflector signs at both ends of the	
Guard Rails while the little wash(es) that have high reflector signs - there's hardly any	
accidents. I can go on and on but there will be no answers and we will be in line (of cars) going up hill on a flat land with no passing lanes. So! there is a lot of issues on Safety on	
ADOT Highways that need to be addressed. Yes, I can tell you where we need passing lanes	
but my vision is to seek better Highway Safety.	
All of the anticipated needs have value but with the legislature prohibiting Maricopa county	
from extending their transportation tax, it will be hard to meet the needs of the entire	
state. While the Maricopa residents are the majority of population they travel around the	
state often. Unless someone comes up with a creative way to do more with no funding our	
existing transportation infrastructure will disintegrate. We need to fund out roads properly.	

Comment	ADOT Response
ADOT use to have the best freeways in the nation especially in the Phoenix metro area.	
Things have changed significantly in the last 5 years or so. The older freeways with the rubberized asphalt has deteriorated singnificiantly.	
Another thing I have noticed is the lane striping is not well maintained in the older areas. I don't see the raised reflectors being maintained(great safety aid in the rain and at night) and much of the lane striping is faded (I-10 west of Dysart and Loop 303 from I-10 to Indian School)	
Many of the older street lights are not maintained with many of them being out. (Loop 303 south of Bell)	
The first thing many visitors see are the roads. The current condition of many of them does not represent a good look for our state.	
I use to say California had terrible rods compared to Arizona. IMO that has flipped around.	
To be fair, I understand there are thousands of people moving here and the traffic has increased exponentially. But it seems like ADOT has fallen behind with road maintenance.	
Thank you for your time!	

Comment	ADOT Response
Arizona needs to be furthering our efforts to alleviate car dependency, which is a major problem in our metro areas and a damper on our growth. Constructing more lanes and highways only leads to bigger maintenance costs, more congestion and worse effects on our environment. That goes for electric and gas vehicles. By giving citizens other options than single occupancy vehicles to get around, we can help our freight traffic with less congestion too and lessen the wear and tear on our roads.	
We should be investing in alternative forms of transportation like public transit, walking and cycling. We should be building commuter rail service instead of highways in our metro areas, promoting bus-only lanes and BRT programs, and building more protected bike lanes and walkable streets and paths.	
Thank you, Jack	
Arizona needs to be furthering our efforts to alleviate car dependency, which is a major problem in our metro areas and a damper on our growth. Constructing more lanes and highways only leads to bigger maintenance costs, more congestion and worse effects on our environment. That goes for electric and gas vehicles. By giving citizens other options than single occupancy vehicles to get around, we can help our freight traffic with less congestion too and lessen the wear and tear on our roads.	
We should be investing in alternative forms of transportation like public transit, walking and cycling. We should be building commuter rail service instead of highways in our metro areas, promoting bus-only lanes and BRT programs, and building more protected bike lanes and walkable streets and paths.	
Thank you, Jack	
I believe rail transit is receiving more than a fair share. That amount of money will not serve Arizona, only Phoenix metro. I would like to see more money in maintenance. Thanks.	
I believe rail transit is receiving more than a fair share. That amount of money will not serve Arizona, only Phoenix metro. I would like to see more money in maintenance. Thanks.	

Comment	ADOT Response
I would like to see the comments submitted by the board members of the Arizona State Transportation Boardas a state appointed board, their comments are public record. I would like to see their comments of ADOT's 2050 long-range transportation plan.	
I-10 is the main e-w connection from Texas,NM thru Tucson to Casa Grande and Phoenix. WithIn Tucson this 2 lane interstate from Houghton Rd going west is a traffic hazard given the shear number of commercial trucks in addition to local and passenger vehicles. As the number of new residential subdivisions that use I-10 to get to work from Vail to the U of A tech park (Kino-Park Ave)traffic continues to increase daily. Since this is the only way to go north toward Phoenix it is imperative this road be considered a priority for expansion.  This situation is similar to the remaining 2 lane I-10 road from Casa Grande to Phoenix. Both are traffic hazards and congestion bottlenecks. The state prepared a detailed 640 page document a few years ago detailing the expansion of the Tucson interstate from I-17 to Houghton Rd. However the timeline for the completion of this project appears to be at least 20 years. By then this roadway will be a total mess and travel safety and time will become much worse.  Given the fact Tucson has no other e-w and north options I would hope the area be given priority for completion.	
1 other question/comment Given the fact the state resources are clearly insufficient for all the projects that are needed over the next 20-30 years Are there any State representatives that are pursuing a major infusion of money from the State budget.  Can the gov. and legislature work towards allocating additional annual funds to help bridge	
the gap? Is anyone looking at this? thanks neil	
Continue to maintain state routes and focus on investing in infrastructure in Southern Arizona.	
Thank you for welcoming input, and I support all that is planned. (Hoping the most optimal works out).	

Comment	ADOT Response
We've relied on Hwy 64 between Williams and Grand Canyon as our main thoroughfare for	
8 years and in that time frame we've seen really only 1 project, the resurfacing south of	
Valle. The highway is poorly built and maintained, though better then I-40 on the pothole	
subject. We constantly and I mean nearly each time we travel face a near head on collision.	
Others in our community haven't fared as well as we, and by we, There are 15 of us in our	
family that use that road.	
We've been addressed by the Director of ADOT himself with promises that weren't kept,	
never even showing up on the 5 year plan has been disheartening. We were promised road	
signs that gave directions to those that may not understand double yellow, dashed yellow	
etc. nothing. Passing lanes, nothing. Even the surface of the shoulders to provide an	
escape, nothing.	
Hwy 64 may seem like a nothing 2 lane highway but I'm guessing that highway 64 serves	
more tourists than any other highway in the state, provides more revenue to serve the	
majority of the 6 million plus visitors per year that visit our area and come thru our town.	
What a travesty every time someone gets hit, killed or horribly injured. When the director	
visited he said a study would be done, lines reassessed for passing lanes that were not laid	
out correctly and other things that were wrong. Where are those things. Where is the	
repair.	
Negligence occurs when something is pointed out and determined to be a hazard and goes	
un-repaired, are you being negligent when someone dies on that highway? I think it could	
easily be proven that you are.	
Beautiful 2 lane highways that stretch from the State Capital to private cabins in the White	
Mountains are great, for the legislatures and governors, but don't serve the majority of the	
population or visitors. Please do your part and fix what's wrong with Highway 64.	
Interstate 17 from Flagstaff south is terrible. Cars are constantly getting flat tires due to the	
extremely rough roadway. When driving at night the lines are either very vague or	
nonexistent. These two factors make the commute very dangerous. In addition, the	
median and sides of the freeway are full of trash, especially around Exit 333 going north	
into Flagstaff. It seems that ADOT in not able to keep this road in adequate condition for	
people to safely travel besides maintaining the cleanliness of the area. I believe that the	
existing roadways need to be kept in decent condition before looking at more projects that	
will need to be maintained.	

Comment	ADOT Response
No more new roads. Widening existing roads and maintenance of existing roads should be the number 1 priority. Our present roads are in disrepair.	
No more new roads. Widening existing roads and maintenance of existing roads should be the number 1 priority. Our present roads are in disrepair.	
Time to move beyond interstates to investing in high speed rail. Would love to be able to travel this way	
Road funds should entirely go to ROADS (including resurfacing and bridge maintainence). Let aviation fees pay for airports.	
I feel as though Northern Arizona is completely ignored in all planning of our roads. I would like Northern Arizona to be included in the discussion of where our highway dollars are spent. New highway and roads are improved/added in the Maricopa area but not in Northern Arizona. We have a high number of visitors to this area that spend money which	
you get through tax dollars. I feel as though those tax dollars don't come back to this area.  1-17, 1-40 H-180 and Route 64 are all in need of manger repair all of these roads are full of potholes. I have heard of no immediate action that is going to happen on these roads.	
Time to move beyond interstates to investing in high speed rail. Would love to be able to travel this way	
I'd like to see more funding for non-personal vehicle transit; public transit, passenger rail, etc. It seems ridiculous to me that we don't have a high speed rail between Tucson and Phoenix. I-10 is always backed up with traffic and accidents. I am so embarrassed by our lack of transit. I have lived in developing countries with better and more reliable transit.	
I think it is important to consider bicycle and pedestrian access when designing roadways . Accommodating bike lanes where feasible. Main Street in Cottonwood is being redone and as it stands today, ADOT will not consider narrowing lanes to put in a bike lane.	
Road taxes and federal/state funds should be used for road maintenance and expansion of freeways to handle the population growth. Any rapid transit or bike lanes do not improve the quality of life and are little used versus their cost; so should be excluded from road funding unless taxes are imposed on them to support their request.  Thank you	

Comment	ADOT Response
Road taxes and federal/state funds should be used for road maintenance and expansion of	
freeways to handle the population growth. Any rapid transit or bike lanes do not improve	
the quality of life and are little used versus their cost; so should be excluded from road	
funding unless taxes are imposed on them to support their request.	
Thank you	
Would like to see greater % fund distributions to public transportation and rail passenger	
transportation. Too much % of the collective funds is put towards individual motor vehicle	
transportation and roads.	
Route 260 from Star Valley east should be expanded to 4-lanes.	
Route 260 from Star Valley east should be expanded to 4-lanes.	
Would like to see greater % fund distributions to public transportation and rail passenger	
transportation. Too much % of the collective funds is put towards individual motor vehicle	
transportation and roads.	
Please stop accommodating motorized traffic, and prioritize the alternatives, like bus,	
bicycle, pedestrian, etc. Big roads separate us as communities. Car dependence cripples us.	
Please stop forcing us to use cars for everything. Develop a real bus system. Make it easier	
to cycle everywhere it's the only way that is sustainable.	
Funds should be allocated for bike path so people can walk or ride safely in Bisbee, AZ	
Please, please, do not extend the light rail from Metro Centre north on 35th Ave. I don't	
want to decrease my home's value, whose backyard already alighns to 35th Ave. Thank you	
for the consideration.	
Funds should be allocated for bike path so people can walk or ride safely in Bisbee, AZ	
I am very interested in how bicycling for recreation and work are addressed and promoted.	
Facilities for cycling, striping, encouragement to stop using earth energy sources for short	
travel around town. Most people do not and cannot feel safe in our cities and town to just	
ride a bike less than a mile to a store or park.	
I would like to see State Route 169 expanded to two lanes each way like what was done	
with State Route 260 between Camp Verde and Cottonwood. This is an extremely	
dangerous roadway that has seen a number of accidents (including fatal accidents) because	
of drivers trying to pass other drivers including passing 18-wheelers, RV's, vehicles towing	
trailers and garbage trucks (coming from and leaving the Grey Wolf landfill). It's really scary	
to drive this road especially at night and also in inclement weather. At a minimum it would	

Comment	ADOT Response
help a lot to have frequent passing lanes all along this route like on State Route 260 from Camp Verde up to State Route 87. Thank you.	
As a resident of Coconino County, I have great interest in seeing that state residents can travel to and from Phoenix with relative ease and affordability. The I-17 corridor to Flagstaff, in particular, is limited in capacity, very difficult to access via any form of public transit, and expensive/difficult/damaging to expand. (The current expansion project, for example, is not a positive for environmental quality.) Forcing travelers between cities to rely on private cars has implications for safety, congestion, and affordability of travel on the routes (such as I-17) but also has implications for the cities at each end of these corridors. I would very much like to see more emphasis on partnerships with those non-central cities, such that we might find creative ways of funding and operating efficient, environmentally sound public transit between cities.	
I believe the North/South freeway should be a priority above all else as well as the San Tan Parkway and the continued expansion of Hunt Highway	
My comment is primarily in regards to improving mobility, reliability, and accessibility. Many decades ago Phoenix was one city that had an extremely small amount of freeway accessibility compared to the other cities in the U.S. Now due to i'd say primarily funding and planning, Phoenix is one of the best. I think this effort has immensely benefited Arizona in more ways than I can list here. I think that same effort is needed now more than ever now that Arizona has become one of the fastest growing states in the nation. The Phoenix area has specific growth corridors in and around San Tan Valley, Surprise and Buckeye that are seeing explosive population growth with insufficient roadways and freeways which will only compound overtime. I think it is imperative to get in front of this growth to continue to see Arizona progress.	

Comment	ADOT Response
I lived in the east valley of metro Phoenix, and I believe the transportation system is not	
keeping up with the current and future growth in this area.	
I believe US 60 needs to be expanded by two lanes from Ellsworth to Idaho roads to meet	
the 30,000 new homes being built south of US 60 on Ironwood and the 5000 current	
apartments being built in the area. And there is more homes and growth coming south of	
Apache Junction; could be as much as another 100,000 homes within the next ten years.	
I lived in Gold Canyon and when the snowbirds are here from September through April; the	
traffic flow becomes a so slow. I would like to see another lane added each direction from	
Superstition Mt. Blvd to Peralta Road just to help get through four traffic lights in the Gold	
Canyon area.	
I believe the most immediate need is extending SR 24 from Ironwood to US 60 south of the	
Renaissance Fair in the next five years. There have been at least 25 US 60 road closures in	
the last 5 years and alterative route in an hour and a half long through Queen Creek to	
Florence to SR 79 and back to Gold Canyon. The traffic is really bad when on the weekends	
when Renaissance Fair is in town.	
Up in the Prescott area; why is SR 69 two lanes then three lanes then back to two lanes?	
This creates the caterpillar effect there; it should be three lanes from Prescott Valley to SR	
89.	
I have been very impressed with ADOT with their long-range planning and construction	
since I moved here in 2016. We need some immediate help in the east valley.	
Thank you for considering my thoughts.	

Comment	ADOT Response
I am the president of the Gold Canyon, AZ, Association for the Development of a Better	
Environment (ADOBE) Organization. Since the mid-1990s the Association, in conjunction	
with the then Governor, and AZDOT have been working to construct a Bypass around Gold	
Canyon. The need was great then - mid-1990s - and many decades later you can only	
imagine the current need. RT-60 is the only corridor that connects the east to Phoenix, AZ.	
Although surveys were effectuated, land setup to be purchased, all environmental studies	
were done - all was ready for the bypass construction to begin. The then governor	
approved, AZDOT approved, all was waiting for the monies from the feds. Although monies	
were allotted -through the federal government - around 2010 AZDOT spent the money on	
other projects. ADOBE has been fighting ever since to get the bypass back on track. In the	
last three years a new alternative was offered - extend RT-24 from Ironwood to a point east	
of the current Renaissance to build the long awaited bypass. Once again promises were	
made by AZDOT, but within the last few weeks the citizens of Gold Canyon were told there	
is no hope for the RT-60 bypass until around 2050-60; hopefully. This is a tragedy. AZDOT	
needs to get this project back on track pronto. Thank youGlenn A. Walp, PhD.	
Greetings and thank you for the opportunity to join the ADOT 2050 Long Range	
Transportation overview meeting last night. I was a very useful and informative session.	
I do have one question and it's regarding the overall construction of the future	
expansion/extension of the 303 (from I-10 west south west through Goodyear-Estrella	
Mountain). With the geographic changes currently underway (10 years), the Goodyear's	
roadways have seen construction delays due to the lack of infrastructure support. My	
question is this, when will the state move forward to complete construction? This roadway	
needs additional infrastructure support to alleviate the traffic and congestion of motorists	
heading home off I-10? It makes for horrible and congested commute.	
Thank you	
I write this as the Chair of the Tusayan Fire District. HWY 64 from Williams to Grand Canyon	
needs attention. With up to 6 Millions visitors a year to the Grand Canyon National Park	
South Rim, most of which arrive on HWY 64, the traffic is to heavy for a two lane HWY with	
only two passing lanes. This HWY should be 4 lanes all the way. Improving this HWY would	
improve the health and safety of our community and visitors. I cannot count how may	
people we have lost on this HWY over the years. We need equitable access to this wonder	

Comment	ADOT Response
of the world that supports our entire state's economy.	

Comment	ADOT Response
To: Arizona Department of Transportation	
Date: 03/31/2023	
Regarding: Comments to ADOT's Long Range Transportation Plan	
Written Testimony From: Clarinda Vail- Town of Tusayan Mayor	
To Whom It May Concern,	
The Town of Tusayan is the gateway community located one mile south of The Grand Canyon National Park's South Entrance (GCNP).	
With our towns proximity to GCNP we have a very busy State Route 64 running through our tiny town. The lines from the gates can back up through town, during busy days of the year, but all times of year we have lost lives on HWY 64/180. (I know lives are lost on highways all over our state, but the traffic counts on the roads to The Amazing GCNP cannot be ignored any longer.) The south rim is open 365 days a year. These are the roads that MOST ALL people from around the world will travel to get to GCNP.	
We appreciate all that ADOT does and would only like to be even closer partners in the future for HWY 64 and HWY 180 needs/improvements. The Town of Tusayan has an IGA with The Tusayan Fire District (TFD) that covers most of HWY 64/180. Though is out of its district and boundaries, for TFD and our town, we contribute financially to TFD's work of protecting and providing emergency services for these vital roads for our state. The town has an IGA with ADOT for improvements done in Tusayan in 2009. The town has also completed the required tests with ADOT for restriping to help the line of cars from north of town to the south rim gates. I only mention these items to show just a few of the many ways we are good partners already and are trying desperately to shine the brightest of future spot lights on these vital highways.	
• HWY 64 has been headlight HWY for approximately 30 years. The town, local people and	

Comment	ADOT Response
I personally have been making comments to various ADOT plans for many, many years. (With just two passing lanes added in that time and one of which was put in a place that took away one of the few places to pass for the north bound lanes for many miles.)  • HWY 64 from Williams to GCNP should be split 4 lanes with shoulders, 2 lanes in each direction. ADOT has the right of way to do it. (I don't think passing lanes are the answer anymore for certain busy times of the day and year.)  • HWY 180 should continue to be improved and develop more shoulders that would allow for vehicles to pull over without impeding traffic. (Bicycles on HWY 180 can be scary for all parties.)	·
HWY 93 to Las Vegas has somehow has gotten split 4 lanes when most tax money, for the visitors on it, go to Las Vegas/Nevada. Please invest in the many locals economies of Grand Canyon National Parks only entrance that is open 365 days a year. We need equitable access to state plans and funds to this national park and wonder of the world that supports our entire state's economy.	
Since comments to this plan are meant to be broad strokes, for many years to come, I have kept my comments short. But do hope you see our spot light and hear our cry to please address these critical roads for our Grand Canyon State. Thank you for your service to our Great State of Arizona and please do contact me if you have any questions. (Our staff and council have approximately 180 years, collectively, of driving HWY 64/180 to get to anywhere, have an appointment for most everything and to pick up most anything. We know our roads.)	
Sincerely, Clarinda Vail Proud Mayor of Tusayan clarinda.vail@tusayan-az.gov 928-637-8912- Town Cell Number	

Comment	ADOT Response
I-40 from the CA line to Flagstaff is a disaster with the exception of a few areas. There are	
so many potholes and the road is so rough it's not only damaging to vehicles, it's dangerous.	
The semi's are dodging them too, which in turn causes then to swerve into other lanes. I	
refuse to take my RV that way PERIOD. It should be important to AZ to ensure the safety of	
drivers, especially since it's an interstate system, and prioritize this section for new	
pavement in the near future. I'm not even seeing the potholes being repaired at this point.	
I-40 from the CA line to Flagstaff is a disaster with the exception of a few areas. There are	
so many potholes and the road is so rough it's not only damaging to vehicles, it's dangerous.	
The semi's are dodging them too, which in turn causes then to swerve into other lanes. I	
refuse to take my RV that way PERIOD. It should be important to AZ to ensure the safety of	
drivers, especially since it's an interstate system, and prioritize this section for new	
pavement in the near future. I'm not even seeing the potholes being repaired at this point.	
Highway 260 from MM 347 to Highway 73 Hon-Dah casino really is in deplorable condition!	
There are some places that the sub grade is coming up through potholes! Also parts of	
highway 260 between ShoLow and Payson are deplorable! This spring/summer these roads	
must be repaired & repaved before someone gets killed in a serious traffic accident!	
I know it's a broken record but let's get this done!	
As a former Planning Director for the City of Prescott, I'm concerned about the current	
condition as well as future plans for highways that connect with NV. These are US 93	
(future I-11) from the NV State Line to Wickenburg (and beyond) as well as I-40 from	
Kingman to Flagstaff (and beyond). The current condition of both highways is well below	
standard in a number of places. As a member of the Technical Review Team for the NV	
portion of 1-11, I hope to see improvement in these roadways going forward, along with	
final plans for I-11 become reality sooner than later!	
Thank you,	
Garrett TerBerg, AICP	
702.499.5264	

Comment	ADOT Response
Unless I-11 is just a pipedream, why wouldn't it be the best time now while the bipartisan	
federal infrastructure act is giving states much more funding to build some of that	
infrastructure? I believe all of the environmental impact work is already done and the major	
holdup is funding. I understand it will take much longer for total completion and there	
could be some usual lawsuits along the way, but there may never be as much help from the	
federal government again. The people in my growing city are outraged that developers	
continue to build and there's only one way to get to Maricopa county where most of them	
work. If just the segment of planned highway 11 was completed from Maricopa to	
Maricopa county near I-10 or the south mountain freeway 202 loop, it would solve this	
dilemma. All the promises to improve route 347 can hardly begin until there's some	
alternative route to get these people to work. Every plan offered so far is years away from	
any completion. It would seem unthinkable not to even consider this idea since it could be	
practical and is already planned to happen someday.	
Are their plans in the works to fund the North/South freeway connecting I-10 at Eloy with	
US 60 in Mesa?	
Is there a definite alignment & timeline?	
Are their plans in the works to fund the North/South freeway connecting I-10 at Eloy with	
US 60 in Mesa?	
Is there a definite alignment & timeline?	
The reversible plan for I17 is not a good idea, prove you can plan ahead, start increasing I17	
north to 4 lanes, then a few years after that I17 south can be increased to 3 or 4 lanes. This	
would solve the major problem that seems to be everyone wanting to go north on Friday	
afternoon or the day before a holiday weekend. People seem come home in much larger	
spread of time, from early morning to late in the day or evening, so the southbound lanes	
should be OK for a longer period of time.	
Asking about EV charging infrastructure plans, especially DCFC on highways. thanks.	

Comment	ADOT Response
Thanks for the opportunity to provide input/feedback to the 2050 plan. I have some high-	
level topics/areas that I hope will get included in the plan to ensure future support and	
ADOT adoption in these areas to enable future mobility:	
* Autonomous Vehicles: regulation, vehicle identification standards on-road, and special	
lane accommodation strategies	
* EV charging infrastructure! (Serious for EV and AV's now!)	
* Vehicle Communication Safety Systems: Vehicle-to-Infrastructure (DSRC) HW	
expansion/proliferation and regulation to increase awareness of intersection/light status,	
construction zones, first responders, etc for autonomous vehicle use and non-AV use.	
* Pavement Research: Ensure future surfaces used are focused on reducing/eliminated	
pavement degradation. (I have live in AZ for for 20 years and tired of how many	
windshields get cracked PER YEAR on my fleet.) R&D to reduce flying rock debris to help	
significantly reduce glass damage.	
* HOV lane enforcement to ensure maximum throughput allowable for car pool,	
autonomous vehicles, and enforced entry/exit points to ensure safe merging of traffic.	
* Funding: Leverage policy and	
The ADOT should focus a lot more on adding sidewalks, biking infrastructure, and improving	
access for the disabled. Public transit should cover more areas, be faster, and come more	
often. Build more buses, rail, maybe even high-speed rail and tram. Do not add lanes to	
highways to ease congestion, this will make it worse due to induced demand, because in	
short, more lanes will encourage people to drive, so there will be more cars on roads.	
Better public transit, sidewalk, and bike infrastructure will increase property values,	
increase economic activity, and reduce transportation and healthcare costs. Do not build	
wide, 8 or 6-lane arterial roads with parking lots and low-density commercial nearby,	
known as stroads. Remove highways from cities and put them around them. Work with	
local and state governments to deregulate zoning for people to have their businesses and	
public services in the suburbs to build transit-oriented developments with mixed-use and	
middle-density buildings to lower car use. Build car-free plazas with mixed-use in the	
downtowns of cities.	

Comment	ADOT Response
Why is ADOT so intent on building more highways when they cannot keep the existing state highways roads is good shape? After 36 years in Alaska, I did not think I would ever see a state with worse highways the Alaska. Compared to Arizona, the Alaska highways are far superior and they have much longer and harsher winters. Building more highways will only result in more deplorable conditions such as on 1-40, I-17, SR 69, SR89, SR89A, SR169, etc.	
With the push for more EVs, there has to be another source on income from those going to EVs since they don't pay any fuel tax, Maybe EV owners need to have a hefty road use fee attached to their vehicle registration to make up for them not contributing to the highway fund. As more and more people drink the EV koolaid, and buy EVs, there will less and less money coming in to maintain the existing as well as future highway system in AZ.	
Why is ADOT so intent on building more highways when they cannot keep the existing state highways roads is good shape? After 36 years in Alaska, I did not think I would ever see a state with worse highways the Alaska. Compared to Arizona, the Alaska highways are far superior and they have much longer and harsher winters. Building more highways will only result in more deplorable conditions such as on 1-40, I-17, SR 69, SR89, SR89A, SR169, etc.	
With the push for more EVs, there has to be another source on income from those going to EVs since they don't pay any fuel tax, Maybe EV owners need to have a hefty road use fee attached to their vehicle registration to make up for them not contributing to the highway fund. As more and more people drink the EV koolaid, and buy EVs, there will less and less money coming in to maintain the existing as well as future highway system in AZ.	
ADOT needs to make sure that active transportation (biking/pedestrian travel) is a priority. When making improvements keep the bicycle and pedestrian in mind. ADOT did a good job with the Broadway Curve project by adding two bicycle/ped bridges over I-10.	
Reduce transit funding only 1% of the population uses the system. The roads and freeways need to be widened and maintenance needs to be done a lot sooner than what has been done the last 5-10 years. AZ gas tax needs to be increased and the 1/2 cent sales tax needs to be renewed for 20-50 years in the next 12 months.	

Comment	ADOT Response
We all know how bad the roads are and you can't tell if you're in one lane or somebody	
else's Lane after the Atrium through lakeside Pinetop and McNary.	
I've noticed that there's patches of light tan almost orange Pavement in areas that seem to	
last forever and it's the only smooth part you can count on in the roads but they're very few	
and far in betweenWhy can't they use this type of material all through that area instead	
of the black top that seems to fall apart every winter.	
West Valley continues to grow and since we have a freight line running along Grand Ave.,	
there should be no reason why right of way can't be utilized and why a shared rail can't be	
created connecting Wickenberg to downtown Phoenix. This has been talked about for years	
and the # of Surprise commuters alone should warrant fast tracking it and getting their cars	
and commuter buses off the roads. It makes no sense not to increase car registration and	
license fees, and gas taxes so these and other projects can occur sooner rather than later	
and improve our pathetic air quality in the valley. You also need to do more for the Sun	
Cities, esp. the original Sun City whose residents have such poor transportation choices and	
deserve something akin to the circulator routes, like Orbit, that other cities have. Just	
because we are unincorporated, should not mean we should be treated like orphans. We	
have close to 40,000 people and they are seniors, many with disabilities, many forced to	
drive when they shouldn't be behind the wheel, and have lives stressful enough without	
having to master apps., and call upon questionable strangers for appointments and social	
events. The wealthier residents live in assisted living facilities that have their own	
transportation, but the rest have to fend for themselves. Why can't those private vehicles	
be charged more for their licenses and registrations to help fund vehicles and programs for	
those not so privileged? Or perhaps they can be contracted for the hours of the day when	
they are not being used? Sun City should not be an island and if buses like the Surprise	
Express buses pass through on county roads, they should at the very least have to stop to	
accept passengers instead of just passing through en route to Peoriaand this is something	
that can be done almost immediately	

Comment	ADOT Response
The ADOT long range vision MUST include urban rail as well as high speed rail for travel to	
major cities in-state as well as interstate high speed rail.	
We can no longer afford to be at the whims of fossil fuel companies and the present vehicle	
emissions from both passenger and truck vehicles. These emissions are not only causing	
climate change but harming our citizens with their polluting the air.	
In addition, in makes no sense to just continue the policies of just adding lanes to existing	
roadways or adding by bypasses like the South Mountain extension.	
Furthermore, our present passenger airline system is also a major contributor to climate	
change and depends on favorable weather conditions to operate. This is asinine. Fast rail	
would not effect climate and be able to operate in almost all types of weather.	
Thank you	
Do something about the Grand Ave. &163 rd. Interchange. Possibly a 3rd lane to turn right	
on 163rd. I see so much ROAD RAGE with the merging from 3 lanes to 2, I am afraid	
someone is going to get killed.	
Thank you rbwallis@yahoo.com.	
Do something about the Grand Ave. &163 rd. Interchange. Possibly a 3rd lane to turn right	
on 163rd. I see so much ROAD RAGE with the merging from 3 lanes to 2, I am afraid	
someone is going to get killed.	
Thank you rbwallis@yahoo.com.	
I write to tell you about the horrible traffic situation on Grand Avenue and 163rd Avenue in	
Surprise and the need for an additional lane to accommodate traffic at the light west of the	
303 off ramp to turn right onto 163rd Avenue. There must be a way to make a third lane.	
There are countless run-ins with cars trying to merge into the second lane as the third lane	
stops. Also, an alternate route for trucks exiting the 303 heading west.	
Why can't community planners require all roads and services to be completed prior to	
homes being built. There is no excuse for this not to be a requirement.	

Comment	ADOT Response
I write to tell you about the horrible traffic situation on Grand Avenue and 163rd Avenue in	
Surprise and the need for an additional lane to accommodate traffic at the light west of the	
303 off ramp to turn right onto 163rd Avenue. There must be a way to make a third lane.	
There are countless run-ins with cars trying to merge into the second lane as the third lane	
stops. Also, an alternate route for trucks exiting the 303 heading west.	
Why can't community planners require all roads and services to be completed prior to	
homes being built. There is no excuse for this not to be a requirement.	
I'm not sure if this is the platform I should be usingbut I'm going to give it a shot. I am a	
73 yo native of Arizona. I have been driving Highway 93 for at least 50 years of my life.	
Although there have been improvements over that period of timethere needs to be so	
much more done on that highway. The divided highway needs to be completed for the	
entire distance between Phoenix and Kingman. Far too many deaths have happened on	
that highway where it is not divided. Also, the potholes are terriblesomeone needs to	
get out there and fix those terrible holes before more deaths occur. Please, please please	
look into this highway. So many people travel that highway and so many accidents happen	
on a daily basis. Thank you for reading my text.	
Highway 60 has more pot holes than it has roadway. The patches last less than 24 hours	
and is a waste of time and taxpayer money.	
I drive from Chandler to Casa Grande and back every day. The congestion is steadily	
increasing on I-10 between Exit 175 and 185. There are also extensive delays in both	
entering and exiting from these two exits. When will these two interchanges be improved	
and expanded?	
: I didn't see any funding for bike lanes. More people are thinking of getting e-bikes, but	
they need to feel safe to take that step. I believe that should be part of the long-range	
transportation plan.	
ADOT needs to focus on vehicular traffic only.	
64 hwy his damaged and needs repairs	
Please let's focus on other alternatives rather than widening highways and inducing	
demand.	
I'm disappointed that this long range plan appears to commit to business as usual when it	
comes to future transportation requirements.	

Comment	ADOT Response
I didn't see any funding for bike lanes. More people are thinking of getting e-bikes, but they need to feel safe to take that step. I believe that should be part of the long-range	
transportation plan.	
I understand I am not an engineer and do not claim to be an expert. It just seems to me	
that we should be focusing much more on environmental issues and finding ways to teach	
and use a rail system more. Building any new highways or interstates seems so out of	
touch. I drive on I-10 and Oracle Road (Highway 77) a great deal and ADOT struggles	
keeping up with repairs and maintenance. I-10 never seems to be done.	
I'm hoping to see continued investment in Highway 64 to the Grand Canyon. This is such an important corridor for numerous reasons and I hope will be prioritized.	
Please widen highway 64 between williams and the grand canyon. Additional lanes would help avoid accidents	
ADOT needs to focus on vehicular traffic only.	
How can you possibly overlook the need for a Gold Canyon US 60 by-pass? It is incredible	
that the projected time frame is out 25 years. We will be in a total gridlock and very	
dangerous situation. There is already an urgent need for the by-pass and it appears that	
the powers are somehow misdirecting their attention. How very sad for Pinal county.	
The Southwest Valley is so critical to growth. From Gilbert to Florence, thats the future	
growth the State should be focused on!	
As a resident in Goodyear, I am appalled at the recent bicycle accident. It does not surprise	
me; bike lanes are often filled with broken glass and other debris, they disappear in the	
midst of a ride, and are discontinuous. Drivers frequently yell at and come very close to	
bikers. I have stopped road biking because of the conditions and lack of a city/county plan.	
Why not turn the canals into walk/bike paths similar to Scottsdale? Why not demand that	
all new warehouses and developments have biking access plans? Check out those in other	
cities. One could ride here year round and remain healthy. Very disappointed in lack of	
planning for alternative transportation, particularly safe biking.	
AZ Hwy 95 in Fort Mohave/Bullhead City is so crowded. We need to get the Vanderslice	
Road option built now to alleviate the traffic congestion.	
I highly recommend you watch the Urban Planning channel "Not Just Bikes" on YouTube	
and this would be a good video to start	
https://www.youtube.com/watch?v=ORzNZUeUHAM	

Comment	ADOT Response
I posted a letter re SR64 between I-40 and the Grand Canyon - heavy traffic and many	
visitors. Mr. Jason Stevens, ADOT contacted me with their plan to wait until 2025 to do	
major repairs. I hope that gets moved up in the priority list.	
I read there may be plans to expand 51st and 43rd avenue south of the 303. I am a resident	
of Stetson Valley, a neighborhood where 51st avenue winds into 55th avenue and then	
ends. Creating a through street in our neighborhood (if that is the plan) would significantly	
alter our day-to-day life by adding busy traffic to a road that is otherwise safe to cross with	
pets and families. If that is a potential project in the long-term plan, I strongly oppose it and	
recommend ensuring that 51st avenue goes either west or east of stetson valley, but not	
through it	
I would request that ADOT please (sooner rather than later) widen I-10 through south	
Tucson east of I-19 out thru Vail, at least. Also, please redesign the cloverleaf ramps along	
this stretch. They are outdated and don't allow enough space/time to safely get up to speed	
before trying to merge with traffic. Thank you.	
Is there a way to get a copy of the virtual meeting from 3/9/23? We were unable to attend.	
	Thank you for reaching out to us! The ADOT
	2050 Long Range Transportation Plan Virtual
	Meeting Room is now available. There is a copy
	of the virtual presentation as well as meeting
	slides, comment forms and fact sheets. Find it
	here:
	https://www.adot2050plan.com/virtual-
	meeting/
	meeting/
	Thanks!
	Jessica

Comment	ADOT Response
Please invest in safe intersections for cyclists wherever/whenever possible. Most cities have	
crash data to share and any way to make high volume dangerous intersections safer would	
be much appreciated. Especially in city centers cars need to understand that density will	
mean slower commute times and to be able to share thoroughfares with pedestrians and	
cyclists. Pedestrian friendly infrastructure helps the economy in higher density areas but	
that takes proactive infrastructure instead of reactive. Any small amount of help for cyclists	
and pedestrians will be a drop in the bucket compared to what is spent on motor vehicles	
but any amount will help a lot of folks who are often overlooked. Please look at crash data	
and apply remedies as best as possible.	
Please invest in trains instead of highways. Our highways are packed and more dangerous	
because they are the only option by which to move around the state. The only train travel	
options for travel between the two largest metro areas are twice weekly by night! Get more	
Arizonans off the highways by investing in trains.	
We should be making investments in public transportation. Especially projects like	
expanding the metro system in phoenix and building new commuter rail systems in other	
larger communities around the state. These reduce traffic, offer better transportation	
options for people without cars and have a much smaller carbon dioxide output than cars	
or busses.	
All I saw was CYA gobble de gook and not a single map showing what work to be done	
where. Thois commentary is useless.	
Appreciate the thorough outlay of your financial and overall plan. I too would like to better	
understand how the funding gap will be met. I am interested also in understanding the	
status of specific projects in NE Pinal County and Gila County that were put on hold during	
the recession. Thank you	
Concerning all transportation planning, the needs of bicyclists needs to be one of your	
considerations. An emphasis needs to be placed on the installation of edge lines, adequate	
shoulders and placement of rumble strips so that they do not impede the use of the	
roadway for bicyclists. I know from sore experience that these concerns have not always	
been addressed when "modernizing" local roadways. Please take my concerns into serious	
consideration with all your planning, present and future. Thanks for the opportunity to comment.	

Comment	ADOT Response
I am the CEO of Mesa View Hospital in Mesquite, NV. We transport patients daily to St.	
George, UT. What is the timeline to finish the I-15 bridge at Littlefield, Beaver Dam, AZ.	
Thank you.	
Kelly Adams, CEO	
Mesa View Hospital	
Mesquite, NV	
I think that this long range plan MUST include high speed rail. There are so many auto trips	
every single day of the year between Tucson, Phoenix, Yuma, Flagstaff, Los Angeles, Las	
Vegas, and San Diego. If an investment in high speed rail in this region does not attract	
private investment, then we need to readjust the misguided, outdated, and just plain wrong	
transportation policies at the local, state, and federal levels that have created this situation.	
High speed rail would be safer, more equitable, more efficient, faster, less costly, and more	
enjoyable than all the auto trips in the region that it could replace.	
1. We must increase public transport opportunities. 1.6% is an appallingly low figure. This	
should be a top priority.	
2. Add conservation of natural resources to Future Challenges.	
3. Add more support for freight transport by rail vs. by truck.	
4. Add environmental sustainability to Environmental Health and Stewardship and note that	
this section needs more detail now.	
5. Add necessity for environmental mitigations for all projects in terms of land trades and	
specific solutions such as installation of fence-culvert systems to avoid road mortalities of	
native species.	
Thank you.	
347 between Maricopa and Chandler needs conversion to an expressway for workforce	
affordable housing in Maricopa to get to employment centers in the Intel area of Chandler.	
Cut a deal with the reservation and get this done in the next 5 years, not 25 years from	
now.	
A viaduct extension of the Sky Harbor Expressway over I-10 along side of 40th Street linking	
to the west end of the Superstition freeway with interchanges at Roeser Rd. and at 48th St.	
I have more ideas on this if you call me. 602-799-2616.	

Comment	ADOT Response
Arizona State Parks and Trails updates a non-motorized and motorized Trail Plan every 5	
years. One of the priorities from the 2020 plan is connectivity - of parks and outdoor	
recreation sites to each other, and to other community resources. I hope that priorities	
from this plan can inform this Transportation plan to have more of an emphasis on	
alternative modes of transportation, like walking, biking, etc.	

Comment	ADOT Response
As a native Arizonan and former commercial and school bus driver, I must respectfully and wholeheartedly disagree with this agency's assertion of the future of autonomous vehicles.	
While there may be benefits to "driver assist" alerts and some braking mechanisms, "the weapon and the tool" that is the automobile must always be guided by human endeavor.	
According to the National Highway Traffic Safety Administration, the autonomous vehicle industry is responsible for the unwarranted deaths of at least 6 and as many as 20 United States Citizens (depending on litigatory status); 392 vehicular accidents have been caused by autonomous vehicles, with hundreds of millions of dollars in material and emotional damage.	
In Arizona alone, the autonomous vehicle industry is responsible for 62 accidents in 10 months, and at least one confirmed death.	
If those numbers were transposed onto a 16-year-old or a commercial driver, that individual would likely be behind bars, or wanted by the FBI. But because Public Officials* are receiving emoluments from the autonomous vehicle industry, the industry as a combination of algorithms solely designed to disrupt the domestic economy and thieve the livelihoods of individuals who have already paid registrations, licenses, and income taxes; this singular industry is allowed to get away with "murder for hire," pitting corporate profits and campaign contributions above the life of the Taxpaying Citizen this Department is Constitutionally-bound to protect.	
As it is reported, Arizona's governor and numerous state legislators received emoluments from the autonomous vehicle industry at the same time it was being investigated in the death of a Tempe pedestrian, an individual who did not sign a consent form for autonomous vehicle testing, nor have any idea "LiDAR" technology — traditionally used to detect still-life mineral deposits — was being tested on her bicycle reflectors, only to short circuit a computer program that would end her life.	
A commercial driver would have likely been more receptive to braking or maneuvering, especially along pedestrian-heavy Mill Avenue, but the autonomous vehicle was	

Comment	ADOT Response
confounded by shimmering light, perhaps one of many nodes of the human nervous system that cannot be translated into computer code.	
Yet because the Arizona governor and numerous state legislators received \$K million* in campaign contributions and inaugural donations, a murderous industry is allowed to continue to experiment on an unwitting taxpaying population, who as a percent of income earned, pays more for protection from the executive and legislative branches of state government.	
Imagine if a gangster paid off the Attorney General to look the other way as one of his goons shoots a man in broad daylight on Central Avenue and blames the bullet for the murder.	
The bullet is the vehicle, as every commercial driver is made aware from proper MVD training.	
If this unlawful imbalance remains, in the not-so-distant future, the richest man in the world could program an army of autonomous vehicles to run over or ram into his enemies, but because vehicular homicide is now the responsibility of a computer algorithm, no one pays a penalty equal to the life of a loved one, and the richest man in the world could conceivably budget assassinations with the tap of a phone.	
Autonomous vehicles must be outlawed on Arizona roads, for safety's sake.	
These Public Officials* must forfeit the emoluments they received from the autonomous vehicle industry and deposit their illegal gains into the Arizona State Treasury. These Public Officials* must also resign their posts immediately for accepting bribes, as per Article I Section 9 of the United States Constitution, and tried for Treason in the coverup of negligent homicides and disorderly behavior committed on public roadways by foreign states of interest.	
Civilization requires a live hand at the wheel, a live finger at the trigger, lest we lose our place as humankind on God's green Earth.	

Comment	ADOT Response
*A Public Audit must commence to determine the total emoluments received by Public	
Officials from the autonomous vehicle industry.	

Comment	ADOT Response
As a native Arizonan and former commercial and school bus driver, I must respectfully and wholeheartedly disagree with this agency's assertion of the future of autonomous vehicles.	
While there may be benefits to "driver assist" alerts and some braking mechanisms, "the weapon and the tool" that is the automobile must always be guided by human endeavor.	
According to the National Highway Traffic Safety Administration, the autonomous vehicle industry is responsible for the unwarranted deaths of at least 6 and as many as 20 United States Citizens (depending on litigatory status); 392 vehicular accidents have been caused by autonomous vehicles, with hundreds of millions of dollars in material and emotional damage.	
In Arizona alone, the autonomous vehicle industry is responsible for 62 accidents in 10 months, and at least one confirmed death.	
If those numbers were transposed onto a 16-year-old or a commercial driver, that individual would likely be behind bars, or wanted by the FBI. But because Public Officials* are receiving emoluments from the autonomous vehicle industry, the industry as a combination of algorithms solely designed to disrupt the domestic economy and thieve the livelihoods of individuals who have already paid registrations, licenses, and income taxes; this singular industry is allowed to get away with "murder for hire," pitting corporate profits and campaign contributions above the life of the Taxpaying Citizen this Department is Constitutionally-bound to protect.	
As it is reported, Arizona's governor and numerous state legislators received emoluments from the autonomous vehicle industry at the same time it was being investigated in the death of a Tempe pedestrian, an individual who did not sign a consent form for autonomous vehicle testing, nor have any idea "LiDAR" technology — traditionally used to detect still-life mineral deposits — was being tested on her bicycle reflectors, only to short circuit a computer program that would end her life.	
A commercial driver would have likely been more receptive to braking or maneuvering, especially along pedestrian-heavy Mill Avenue, but the autonomous vehicle was	

Comment	ADOT Response
confounded by shimmering light, perhaps one of many nodes of the human nervous system that cannot be translated into computer code.	
Yet because the Arizona governor and numerous state legislators received \$K million* in campaign contributions and inaugural donations, a murderous industry is allowed to continue to experiment on an unwitting taxpaying population, who as a percent of income earned, pays more for protection from the executive and legislative branches of state government.	
Imagine if a gangster paid off the Attorney General to look the other way as one of his goons shoots a man in broad daylight on Central Avenue and blames the bullet for the murder.	
The bullet is the vehicle, as every commercial driver is made aware from proper MVD training.	
If this unlawful imbalance remains, in the not-so-distant future, the richest man in the world could program an army of autonomous vehicles to run over or ram into his enemies, but because vehicular homicide is now the responsibility of a computer algorithm, no one pays a penalty equal to the life of a loved one, and the richest man in the world could conceivably budget assassinations with the tap of a phone.	
Autonomous vehicles must be outlawed on Arizona roads, for safety's sake.	
These Public Officials* must forfeit the emoluments they received from the autonomous vehicle industry and deposit their illegal gains into the Arizona State Treasury. These Public Officials* must also resign their posts immediately for accepting bribes, as per Article I Section 9 of the United States Constitution, and tried for Treason in the coverup of negligent homicides and disorderly behavior committed on public roadways by foreign states of interest.	
Civilization requires a live hand at the wheel, a live finger at the trigger, lest we lose our place as humankind on God's green Earth.	

Comment	ADOT Response
*A Public Audit must commence to determine the total emoluments received by Public	
Officials from the autonomous vehicle industry.	

Comment	ADOT Response
As a Realtor and a resident of Arizona, I drive all over the state. One of the biggest problems I see are two-lane highways. A very high number of accidents and deaths result from head-on collisions due to drivers leap-frogging each other without available passing lanes. Also, a center barricade between sides would prevent any possibility of such collisions. Obviously, not all areas can be rebuilt. I am simply noting that two-lane roads are one of the biggest causes of vehicular accidents and deaths.	
As the recent event publicized we need safer roads. I am an avid biker and so enjoy the chance to out and get exercise but way too many motorists drive real close to me and on occasion even honk their horns and literally yell "get off the road"! Thanks for all the hard work you do!	
Beardsley along 101 fwy is going to have work done. If a community wall is affected will ADOT repaint that wall?	
Bicyclists would prefer efficient pathways through other corridors than in traffic or stuck at signals. Optimize the canals and drainage ways within cities along these corridors to connect areas better for bicyclists.	

## Comment Does the LRTP 2050 have priorities, investment types, policies or other attention towards air transportation? If so, what are they? If no, please consider including air transportation in the plan. Thank you, Jordan Feld, Deputy Aviation Director City of Phoenix Aviation Department

## **ADOT Response**

Public and private airports account for nearly the entirety of the state's aviation system. The only State-owned airport is the Grand Canyon National Park Airport. While ADOT administers the state aviation funds to all eligible airports in Arizona, any operations, maintenance, or capital improvements done at airports using other funding sources than the state aviation funds are outside of ADOT's responsibility.

ADOT is responsible for administering monies that are appropriated by the legislature from the state aviation fund. The ADOT Aeronautics Group duties and responsibilities include an aeronautical chart, aircraft registration, airfield maintenance project funding, airfield pavement management program, hangar construction funding, operation of state-owned airports, ownership and operation of state aircraft, state funding (Federal Aviation Administration Match and state-only grants), and state-only loans. Arizona has 11 public airports that offer commercial air carrier service on a scheduled basis and a multitude of smaller airports designated as "relievers" or oriented to General Aviation (GA) activity. The National Plan of Integrated Airport Systems (NPIAS) identifies airports that are significant to national air transportation and thus eligible to receive federal grants under the Airport Improvement Program (AIP). Fifty-nine of the seventy-eight public-use airports in Arizona are included in the NPIAS.

Comment	ADOT Response
	Aviation needs were identified in the 2018 State Aviation System Plan (SASP) - full document at: https://azdot.gov/planning/airport- development/development-and- planning/state-airports-system-plan-sasp. The total value of aviation needs identified in 2018 was approximately \$8.7 billion, which is \$20.0 billion in 2026 dollars. It is acknowledged that the full value of aviation needs may be different than the identified \$20.0 billion due to a lack of available data, considering the SASP only identified needs through 2037.  If you have any additional questions or comments, feel free to reach out to Jason James, ADOT LRTP Project Manager (jjames6@azdot.gov, 602-712-6166)
FIX I40 BETWEEN ASHFORK AND KINGMAN!!!	
Hello, is there a survey I can take online to provide feedback if im unable to make the	

Comment	ADOT Response
meetings?	
I am particularly concerned about the I-11 alternative route around Tucson on the West	
side of the Tucson mountains. That route would isolate the Tucson Mountains by cutting	
off animal traffic from both the south and the west. In addition, dust, noise and car exhaust	
so close to the west unit of Saguaro National Park would hurt the populations of both	
plants and animals that live in the park. I-11 is proposed to be a freeway from Nogales,	
Sonora, Mexico to Calgary, Canada. Projections for traffic out of Nogales, Sonora, Mexico	
to the US over the next 50 years are not all that much greater than the numbers crossing	
the border today and they certainly do not warrant a new freeway around the west side of	
the Tucson Mountains to handle that traffic. With the current and projected lower future	
flow of the Colorado River there is great uncertainty about the future population growth of	
cities in Arizona that depend on Colorado River water. All in all it seems like the current I-	
10 corridor could be augmented to handle the increased traffic from Sonora, Mexico for the	
next 50 years at a far lower capital cost and a far lower cost to the Tucson mountains than	
an independent new freeway around the west side of the Tucson Mountains.	
I appreciate infrastructure improvements for making cycling safer! I live in downtown	
Phoenix and roads like 3rd st from I-10 north that protect cyclists from cars with wider	
marked and sheltered bike lanes are a wonderful use of tax dollars. Please do more to	
protect us from cars. I vote on this issue!	
I do not want to see 51st ave made a thru street to loop 303z kids have to cross the street	
to get to the school in the neighborhood and we already have to deal with adults speeding	
out of the neighborhood, we don't need any additional traffic and people speeding thru the	
neighborhood. 67th is great as it doesn't go between an individual subdivision but between	
subdivisions and kids are not crossing those streets.	
I OPPOSE any extension of 51st Ave through to the 303. I live in Stetson Valley and want my	
community to remain a community without it becoming a major highway connection. You	
have a brand new elementary school with children crossing and riding along 51st Ave all the	
time - connecting this to the freeway will only make their route to school very dangerous.	
Also, unless you are going to plow through the golf course off of Pinnacle Peak - 51st Ave	
dead ends at Pinnacle Peak anyway. So, 51st Ave is NOT a major north / south artery.	
Please leave 51st Ave and the Stetson Valley community alone.	

Comment	ADOT Response
I think we should expand rail/monorail north to south connecting Flagstaff to Phx and Tucson in the south and north to or toward Las Vegas or to Page. Those terminus would be locations that make taking shuttle van owned by private entities and/or airports easier for further travel without the use of a car or the need for long term parking. The rail should be	
electric powered so it helps to mitigate our climate change problems.	
I was thinking how much smoother traffic could flow if there were transition ramps from	
one HOV lane to another, such as from I-10 to the I-17, or the 101 to whichever freeway it crosses, much like you have done at the 60 and I-10 interchange, and the 202 and I-10 interchange.	
I've no idea if this is the correct place for this comment but my message is to advocate for a traffic light at the intersection of Forest Ave and Highway 180 in Flagstaff.	
Highway 180 is a major transport avenue and becomes incredibly congested during the winter and during evacuation needs for fire and flooding which are both now a yearly event in Flagstaff.	
Having a traffic light at this location would allow for the diversion of traffic east on Forest during times of heavy use. It would also allow for easier flow of traffic which would no	
longer be dependent on the sole traffic control device being a traffic light at the intersection of Humphreys St and Columbus.	
I believe that there is a huge public safety concern related to this intersection as is evidenced by the local decision to close the bottom of Forest to left turns onto Highway	
180. By making this decision the city of Flagstaff is already tipping their hand that this is a failing intersection. Instead of increasing the functionality of this traffic asset by putting in a	
traffic light it has been decreased by further reducing the effectiveness of the intersection.  This action has not necessarily reduced danger to pedestrians, cyclists and motorists it has	
merely shifted the dangers. This is an incredibly high flow intersection that has long needed updating rather than degrading.	
Idea For the Corridors: Power Lines that currently exist within minimum flight safety	
distance from transportation corridors should be buried in preparation for flight corridors for airborne vehicles. All new buried cable construction to contain fiber optic/carbon fiber cable cores for future power and communication needs	
IF the MAG Prop 400 extension is not approved or does not make it to a ballot what is the	
anticipated funding deficit to ADOT and how much dos that impact greater Arizona?	

Comment	ADOT Response
In looking over this site, I dont see the freeways, highways, roads, etc., that are being	
considered for the Long Range Transportation Plan, nor the surrounding areas,	
environments nearby that would be equally affected. Can you please provide a link or	
clarification on which areas in the State of Arizona are being affected/considered? What is	
currently available on this site is quite broad and general without any clear information.	
Thank you	
Information about I-11	
Is a pedestrian railway/train from Tucson to Phoenix going to happen and when. Any	
money for this. Thanks. Kent	
Most important is that Arizona does NOT build toll roads. These clog traffic, are terrible for	
the environment (brake dust and more fuel to start/stop) and cost more to operate than	
they bring in. Everyone relies on freeways, so tolls provide nothing positive for the	
community. Having traveled Chicago and Austinthey are terrible. I have not heard one	
good argument to implement them.	
Please acknowledge the fact	
that commuter rail is necessary	
and essential in reducing traffic on I-10. The amount of travelers from Flagstaff and Tucson	
needing to drive to Phoenix for either Airport or Medical is approaching critical mass.	
Passenger rail service is needed now. Personal cars are necessary and is now becoming a	
hazard because of increased commercial traffic and poor road conditions. This cannot	
continue.	
Please connect us-60 "Grand Avenue" to Interstate 17/Interstate 10. See flyover SR24 for	
example.	

Comment	ADOT Response
Please consider building in and rebuilding towards connecting natural areas - providing	
both corridors for wildlife and wildlife crossings across roadways and through city areas.	
This will be ever-more important as animals need to be able to move with seasons to keep	
genetic diversity and to shift locations as development and climate change reduce their	
ability to survive in place. This will also help avoid conflicts with vehicles.	
Wildlife crossings have proven to be successful in other areas.	
https://www.fws.gov/story/wildlife-corridors , https://www.nwf.org/Our-	
Work/Habitats/Wildlife-Corridors , https://www.pewtrusts.org/en/research-and-	
analysis/articles/2021/01/22/how-wildlife-corridors-protect-animals-and-people,	
https://www.nationalgeographic.com/animals/article/wildlife-overpasses-underpasses-	
make-animals-people-safer , https://www.pewtrusts.org/en/trust/archive/spring-	
2020/wildlife-crossings-can-protect-migrating-animals	
Thank you. I appreciate your work!	
Please drop the stupid and wasteful plan to build I-11.	
Please focus primarily on keeping old roads in good repair and developing new roads.	
People want more lane miles of road, they want I-11, they want existing roads widened,	
etc. All other concerns (Air quality, bicycles, accessibility, whatever) these are secondary	
concerns.	

Comment	ADOT Response
Preservation needs to be priority. Potholes are not safe.	
No expansion should take place until we have met all preservation needs for the state.	
No modernization should take place until we have met all preservation needs – unless it is	
to address a significant safety issue (serval bad accidents) or it can be done during a	
preservation project.	
Policy should look like: until 90% of road preservation is met, no expansion. Until 75% of	
road preservation is meet, no modernization.	
Additionally, when expending, we need to address the cost of preservation. Don't built it	
unless you can maintain it!	
As far as money:	
ADOT needs to look at it's operating costs.	
Why are we outsourcing about everything?	
Get engineering and as many skills in-house.	
We don't need to send tax payers dollars for a 3rd party company profit.	
Do it yourself, pay well your employee and don't waste money or the private sector.	
Private sector should be used for none ongoing needs / skills.	
We are in a deep hole! Or pot-hole	
At the end of the day, we need to stop wasting money with private companies and we need	
to raise state sales tax for 3 to 4 years by 1% to fill the money pot-hole!	
In a LT we many need to also increase registrations on vehicles. Maybe higher registration	
on heavy / commercial vehicles, higher registration on older vehicles (ex: I pay \$30 on my	
2003 Yukon, I certainly can afford \$50-\$60 on it), some kind of registration / tax for	
commercial trucks registered out-of-state and maybe even for out of state vehicles that	
here longer than 1 months. I am thinking RFID card at all vehicles windshields.	
Question: why do ADO out-source what seems to be about everything?	
I can understand the cost efficiency of out-sourcing things that are not on-going. But from	
tech to engineering everything seems to be out-sourced.	

Comment	ADOT Response
Protected bike lanes matter more than ever. I commute to work by bike instead of driving so I can do my part to ease traffic congestion. Almost everyday I am almost hit by a motorist running a light, swerving into the lane because they are on the phone, or blatantly and very much so entitled while running a stop sign. It's our lives and I repeat and Obey the laws of the road. Please build something to keep us safe and I would be grateful. FYI if you build separated bike lanes from Phoenix to Tucson then many cyclists would use this as well. Thank you for your time. Kelli	
Thank you for hosting the virtual public meeting. It was very informative!	
The goals for the transportation plan leave out the most important goal, getting vehicles off the roads. It is critical for our future that we have fewer cars and trucks on our roads. The costs to our communities, our families, our businesses and our natural environment of continued vehicular growth will be astronomical. Expanding our road system is going completely in the wrong direction.	
The roads in Northern AZ and between Flagstaff and Phx are horrible. Also, I-40 is a mess across the state.  Years ago the repaving job was done properly. For some reason I believe ADOT took over doing their own paving instead of contracting it out and it is appalling! Now even after repaving within a year we see ripples forming and pot holes developing. Substandard products or workmanship are wasting our road dollars. On a recent trip to Utah I was stunned to see how good their highways were. Far superior to anything we lay down currently. Please go back to letting people who know how to pave correctly- pave. You get what you pay for comes to mind. It is an embarrassment to cross the state line and see how truly poor our road system is.  Thank you!	
US 93 needs to be updated to Interstate standards. The conditions of pavement, vertical and horizontal curves need improvements for safety and travel efficiency. this is a major corridor between two of the largest cities in AZ-NV and should be much better. Needs a bypass around Wickenburg. The interchange at Kingman cant come too soon. Make I-11 happen!	
What are ADOTs plan for fast rail from Tucson-Phoenix to Kingman and Yuma? And to Albuquerque and East to Dallas? Why aren't urban light rail systems being planned over existing highways from suburban locations to downtown Phoenix? These systems could be built over existing routes such as	

Comment	ADOT Response
I-10 or I-17, etc.	
Why is the intersection at I-10 and Jack Rabbit Trail not under construction because of the	
traffic problems that are causing major traffic issues every day.	
It appears that AZDOT doesn't have a clue about the problems at this intersection.	
AZDOT put up more stop signs because of the problems and it appears AZDOT doesn't have	
a clue what they ar doing because the traffic is terrible and getting worse every day. People	
coming into the west valley are experiencing such traffic. It's unbearable.	
Ok AZDOT and Maricopa County get you act together and fix the problems in the west	
valley west of the 303.	
Camelback between Perryville an Cotton lane has been closed since January.	
Indian school rd is grid lock every weekday morning & evening.	
With only 2 lanes and only one intersection with stop lights in the whole west valley	
Ok I'll tell you what's needed west of the 303 between I-10 & Camelback 1. 4 traffic lanes	
on Indian School, camelback, Jack Rabbit, Perryville & McDowell.	
Traffic lights at Perryville & Camelback, Perryville & Indian School.	
I've done your planning already so it's time to get it done before more problems come to this area.	
tills area.	
Another Option is stop all	
Building or no more permits will be issued until the the above issues are completed.	
The county an AZDOT needs to get their act together.	
I moved here from California and cannot believe how slow Maricopa county and the State	
does things except issuing Building Permits.	
Look at everything west of the 303 from south of I-10 & North to Greenway. So many large	
warehouses, so much Big Rig trucks on all the roads using the west Valley roads.	
Why are they allowed to use these roads except to deliver to Fry's on Indian School.	
All these Trucks from all the warehouses should only use the 303 & Cotton Lane to leave.	
I've seen them on every road in the west valley. This needs to stop.	

Comment	ADOT Response
Are the Colorado River Indian Tribes involved in this study? I am also interested in reviewing this plan because as former Tribal Planner I have been involved with WACOG for our Prohects when we use ADOT tribal funds	
Concerning all transportation planning, the needs of bicyclists needs to be one of your considerations. An emphasis needs to be placed on the installation of edge lines, adequate shoulders and placement of rumble strips so that they do not impede the use of the roadway for bicyclists. I know from sore experience that these concerns have not always been addressed when "modernizing" local roadways. Please take my concerns into serious consideration with all your planning, present and future. Thanks for the opportunity to comment.	
I am the CEO of Mesa View Hospital in Mesquite, NV. We transport patients daily to St. George, UT. What is the timeline to finish the I-15 bridge at Littlefield, Beaver Dam, AZ. Thank you. Kelly Adams, CEO Mesa View Hospital Mesquite, NV	
I am very interested in Climate Action. When can we expect to see E.V. charging stations being built around the state, and when will I be able to travel long distances if I own a E.V.? Richard Sigler	
Please cancel my registration for the Telephone Town Hall Meeting. I just found out that I have a conflicting appointment for that date and time and will be unable to participate.	
We live near Dove Valley & I-17. The new TSC plant is near opening and Dove Valley is TOO NORROW. It needs to be widened and a bridge over Skunk Creek. North Valley Parkway may need to have a bridge over Skunk Creek also. We will be stuck when the plant opens and traffic gets to new levels without bridges being added.	

Appendix L—Additional Public Meeting Comment Scans





# **COMMENT FORM**

If you attended a public meeting in-person, please indicate meeting you attended by circling the location below.

Central Region GateWay Community College February 28, 2023 | 5:30-7 p.m.

**South Region** 

Donna R. Liggins Recreation Center March 2, 2023 | 5:30-7 p.m.

**North Region** Flagstaff Aquaplex March 8, 2023 | 5:30-7 p.m.

1. What is your zip code? <u>\$5253</u> + 86333
2. What is your age range? (Circle one) Under 18 18-33 34-54 55-64 65+
3. What is your total household income? (Circle one) \$27,750 or less More than \$27,750 Prefer not to disclose
Optional:
· Name: mary Hoadley
· Email: laren hons ad as la com
Address: 1030/ N. 70 M St # 127 City Scotts dale State 127
4. Please indicate what your comment is regarding (check all that apply)
Vision and Goals
□ Anticipated Needs
☐ Anticipated Revenues
☐ Funding Priorities
□ Other
Comments
Nould you like someone from the ADOT LRTP Team to respond to your comment? Yes No
less la
ung telm planning 17 reduce habitat fremolat im
Commitment to use construction valer
that does not have one uses
or The environment, le example A
Codes Junction 11
Rack Lann Cette-1-17
mana mana





### **COMMENT FORM**

If you attended a public meeting in-person, please indicate meeting you attended by circling the location below.

#### **Central Region**

GateWay Community College February 28, 2023 | 5:30-7 p.m.

### **South Region**

Donna R. Liggins Recreation Center March 2, 2023 | 5:30-7 p.m.

North Region
Flagstaff Aquaplex

March 8, 2023 | 5:30-7 p.m.

YOUR INPUT IS IMPORTANT TO US! Please answer the following questions and return your comment form in at the meeting or by email or mail to one of the addresses printed below. Completion of this form is completely voluntary and helps the project team understand the public's views. Personal demographic information is used to determine whether ADOT reached a cross-section of the population and will not be shared with others. Thank you.

1. What is your zip code? 45287 2. What is your age range? (Circle one) Under 18 48-33 3. What is your total household income? (Circle one) \$27,750 or less (		34-54 han \$27,750	55-64 Prefer not to d	65+ lisclose
Optional:  Name: Katie Boligite  Email: Katie @ bike temperorg  Address:	_ City <sub>-</sub>	Tempe	State	
4. Please indicate what your comment is regarding (check all that apply)  Usion and Goals  Anticipated Needs				

- Anticipated Revenues
- Funding Priorities
- Other

#### **Comments**

Would you like someone from the ADOT LRTP Team to respond to your comment? X Yes No

In favor of expanded travel choice. AZ is too

Car-centric i it hurts our safety, health, environment, etc

The public wants expansion [unclear about widening or dirt-topavement conversions) - would ADOT dis regard that because

widening doesn't reduce congestion? ADOT should focus on modal
Shift.

ADOT2020Plan.com

ADOT Communications 1655 W. Jackson St., MD 126F Phoenix, AZ 85007





If you attended a public meeting in-person, please indicate meeting you attended by circling the location below.

### **Central Region South Region** North Region GateWay Community College Donna R. Liggins Recreation Center Flagstaff Aquaplex February 28, 2023 | 5:30-7 p.m. March 2, 2023 | 5:30-7 p.m. March 8, 2023 | 5:30-7 p.m. YOUR INPUT IS IMPORTANT TO US! Please answer the following questions and return your comment form in at the meeting or by email or mail to one of the addresses printed below. Completion of this form is completely voluntary and helps the project team understand the public's views. Personal demographic information is used to determine whether ADOT reached a cross-section of the population and will not be shared with others. Thank you. 1. What is your zip code? 2. What is your age range? (Circle one) Under 18 34-54 65+ 55-64 3. What is your total household income? (Circle one) \$27, 750 or less More than \$27,750 Prefer not to disclose Optional: Address: 4. Please indicate what your comment is regarding (check all that apply) Vision and Goals **Anticipated Needs Anticipated Revenues Funding Priorities** Other **Comments** Would you like someone from the ADOT LRTP Team to respond to your comment? \_\_\_\_ Yes \_\_\_\_ No





### COMMENT FORM

If you attended a public meeting in-person, please indicate meeting you attended by circling the location below.

**Central Region South Region North Region** GateWay Community College Donna R. Liggins Recreation Center Flagstaff Aquaplex February 28, 2023 [5:30-7 p.m. March 2, 2023 | 5:30-7 p.m. March 8, 2023 | 5:30-7 p.m. YOUR INPUT IS IMPORTANT TO US! Please answer the following questions and return your comment form in at the meeting or by email or mail to one of the addresses printed below. Completion of this form is completely voluntary and helps the project team understand the public's views. Personal demographic information is used to determine whether ADOT reached a cross-section of the population and will not be shared with others. Thank you. 1. What is your zip code? 85249 2. What is your age range? (Circle one) Under 18 18-33 3. What is your total household income? (Circle one) \$27,750 or less More than \$27,750 (Prefer not to disclose Optional: Name: Shekhar R. Sha Email: 55hah 0 qt-az. con Address: 1419 E Kaibob P \_\_\_\_ City Chandler State AZ\_ 4. Please indicate what your comment is regarding (check all that apply) Vision and Goals ★ Anticipated Needs ☐ Anticipated Revenues □ Funding Priorities Other **Comments** Would you like someone from the ADOT LRTP Team to respond to your comment? \_\_\_\_ Yes \_X No How do you keep existing infrastructur in best condition?

Vision & Cody - Need mass transit between big cities.

Anticipated Needy - Electric Vehicle infrastructure and also mass transit /vail system between big Turand phaens or Flogstelf.





# **COMMENT FORM**

If you attended a public meeting in-person, please indicate meeting you attended by circling the location below.

**Central Region** GateWay Community College February 28, 2023 | 5:30-7 p.m.

**South Region** Donna R. Liggins Recreation Center March 2, 2023 | 5:30-7 p.m.

**North Region** Flagstaff Aquaplex March 8, 2023 | 5:30-7 p.m.

YOUR INPUT IS IMPORTANT TO US! Please answer the following questions and return your comment form in at the meeting or by email or mail to one of the addresses printed below. Completion of this form is completely voluntary and helps the project team understand the public's views. Personal demographic information is used to determine whether

05341			u.
1. What is your zip code? $85346$			
2. What is your age range? (Circle one)	Under 18 18-33	3 34-54	55-64 (65+
3. What is your total household income? (Ci	ircle one) \$27, 750 or le	ess More than \$27,750	Prefer not to disclose
Optional:		- (-)	a vale
I Wall I've Can	and the second of the second o	To los and (Willer	2 CME
• Name: 1000 100	resenting the 10	will of Goeric	311 —
• Email: dmiller (a rickengin	vesering the 10	witter accord	0-
Name: Dek Miller sep.     Email: dailler or rickengin     Address: 465 N Plyman	ecring ocom	CityQu212	State AZ

Anticipated Needs

Anticipated Revenues

Funding Priorities

☐ Other

#### **Comments**

Would you like someone from the ADOT LRTP Team to respond to your comment? Ves No
The Town of Quartasite completes an Alternatives Analysis for
the West Quert 2012 TI on I-10 2+ MP 17 (currently under
ADOT Review), Trake Studies Show the existing II will foil.
Quartesite is seeing considerable current and planned development
generating considerable of 25 tax vavenues but to large number of
Truck / Wohide Fool Stateons. We 25K that the needed reconstruct
of the W QUINTESIE TI be considered in your investment
Strategies and subsequent programs to address this critical need
Strategics and Gubsequent programs to address this critical need to maintain good/acceptable operational performance on I 100  ADOT2020Plan.com  ADOT Communications 1655 W. Jackson St., MD 126F Phoenix, AZ 85007 within the Community.
ADDI Communications 1655 W. Jackson St., MD 126F Phoenix, AZ 85007





# **COMMENT FORM**

If you attended a public meeting in-person, please indicate meeting you attended by circling the location below.

**Central Region** GateWay Community College February 28, 2023 | 5:30-7 p.m.

1. What is your zip code? 35005

**South Region** Donna R. Liggins Recreation Center March 2, 2023 | 5:30-7 p.m.

**North Region** Flagstaff Aquaplex March 8, 2023 | 5:30-7 p.m.

2. What is your age range? (Circle one) Under		55-64 65+
3. What is your total household income? (Circle one	e) \$27, 750 or less More than \$27,75	Prefer not to disclose
Optional:  Name: Mxlla Rear  Email: Mr. Nocch Frican  Address:	City	State
4. Please indicate what your comment is regarding Vision and Goals Anticipated Needs Anticipated Revenues Funding Priorities Other	(check all that apply)	
Comments		
Would you like someone from the ADOT LRTP Team t	to respond to your comment? Yes	_ No





# **COMMENT FORM**

If you attended a public meeting in-person, please indicate meeting you attended by circling the location below.

**Central Region** GateWay Community College February 28, 2023 [5:30-7 p.m. Donna R. Liggins Recreation Center March 2, 2023 | 5:30-7 p.m.

**North Region** Flagstaff Aquaplex March 8, 2023 | 5:30-7 p.m.

2. WI	-	age range? (Cir	•	Under 18 rcle one) \$27,	18-33 750 or less	34-54 More than \$27,750	55-64 65 Prefer not to disele	
4. Ple	Name:	<del>-</del>	43	POVI DO CO DO TO	x, Net	_city_TUC \$ 0	State	_
Comm	ents							



34-54



65+

### **COMMENT FORM**

If you attended a public meeting in-person, please indicate meeting you attended by circling the location below.

**Central Region GateWay Community College** February 28, 2023 | 5:30-7 p.m.

1. What is your zip code? 💆

2. What is your age range? (Circle one)

**South Region** Doma R. Liggins Recreation Center March 2, 2023 | 5:30-7 p.m.

**North Region** Flagstaff Aquaplex March 8, 2023 | 5:30-7 p.m.

55-64

YOUR INPUT IS IMPORTANT TO US! Please answer the following questions and return your comment form in at the meeting or by email or mail to one of the addresses printed below. Completion of this form is completely voluntary and helps the project team understand the public's views. Personal demographic information is used to determine whether ADOT reached a cross-section of the population and will not be shared with others. Thank you.

3. What is your total household income? (Circle one) \$27,750 or less (More than \$27,750) Prefer not to disclose

Under 18

	Name: Name:	7.34	
•	Address:	City	State
4. Ple	ase indicate what your comment is rega	arding ( <i>check all that apply)</i>	
	Vision and Goals		
	Anticipated Needs		
X	Anticipated Revenues		
M			
	Other		
Comm	ents		
		V	
Nould	you like someone from the ADOT LRTP	Team to respond to your comment? X Yes _	No
1	the County a Mand ou choused	infastracture, tleADOT HOW	164 force m
100			
	f and the second		
	e all walking and trains	ind public transport While I don't	wont programme
	te and walking and trains	ind public transport While I don't	of play and
	te pump gas taxes should be	e roused Livaint funds for protecte	d bile large and
	te pump gas taxes should be	e roused Livaint funds for protecte	d bile large and
	te pumpges toxes should be	e roused Livaint funds for protecte	d bile large and
	te pump gas taxes should be	e roused Livaint funds for protecte	d bile large and
	te pump gas taxes should be	e roused Livaint funds for protecte	d bile large and
	te pump gas taxes should be	e roused Livaint funds for protecte	d bile large and





**North Region** 

# **COMMENT FORM**

If you attended a public meeting in-person, please indicate meeting you attended by circling the location below.

**Central Region South Region GateWay Community College** Donna R. Liggins Recreation Center Flagstaff Aquaplex February 28, 2023 | 5:30-7 p.m. March 2, 2023 | 5:30-7 p.m. March 8, 2023 | 5:30-7 p.m. YOUR INPUT IS IMPORTANT TO US! Please answer the following questions and return your comment form in at the meeting or by email or mail to one of the addresses printed below. Completion of this form is completely voluntary and helps the project team understand the public's views. Personal demographic information is used to determine whether ADOT reached a cross-section of the population and will not be shared with others. Thank you. 1. What is your zip code? 2. What is your age range? (Circle one) (18-33) 34-54 Under 18 55-64 3. What is your total household income? (Circle one) \$27,750 or less More than \$27,750 Prefer not to disclose Optional:

	• Address:	City	State
4. 1	Please indicate what your comment is regard	ding (check all that apply)	
	☐ Vision and Goals	and conservation appropri	
	☐ Anticipated Needs		
	☐ Anticipated Revenues		
	☐ Funding Priorities		
	<b>№</b> Other		

### Comments

Would you like someo	ne from the	ADOT LRTP Te	eam to respor	d to your co	omment? <u>/</u>	Yes No		
Is there	C	Possibil.	+y +0	ges	Public	bike	Trame	Por Tation
To there	appard	able for	. those	who	con't	a Poper a	Or	Cer
				<u>-</u> .				





# **COMMENT FORM**

If you attended a public meeting in-person, please indicate meeting you attended by circling the location below.

**Central Region** GateWay Community College February 28, 2023 | 5:30-7 p.m.

**South Region** Donna R. Liggins Recreation Center March 2, 2023 | 5:30-7 p.m.

**North Region** Flagstaff Aquaplex March 8, 2023 | 5:30-7 p.m.

1. What is your zip code? 85705					
2. What is your age range? (Circle one) Under	18	18-33	34-54	55-64	65+
3. What is your total household income? (Circle one)	\$27	, 750 or less	More than \$27,750	Prefer not to	disclose
Optional:					
· Name: Enly Hypting · Email: ducttopeg, -10 gmail.com					
J 2					
Address:		<u> </u>	City	State	e
4. Please indicate what your comment is regarding (	check	all that apple	<i>(</i> )		
∀ Vision and Goals					
Anticipated Needs					
Anticipated Revenues					
Funding Priorities					
Other					
Comments					
Would you like someone from the ADOT LRTP Team to	respo	ond to your co	omment? Yes	, No	
The best way to reduce to office fatal	1/125	/injuries	is to deprior	tre cors	in Fever
The best way to reduce to office fatal	ulti	nately re	duce the #	F cars on	the rend
this is KNOWN and AVAILABLE. Th	1.5	should be	the plan, not	wishingf.	٥٢
autonomous vehicles, FADOT foul	ly u	umts zer	o trafficded	Hig.	
I would like to see rail, breggle, a	~				



55645



# **COMMENT FORM**

If you attended a public meeting in-person, please indicate meeting you attended by circling the location below.

**Central Region** GateWay Community College February 28, 2023 [5:30-7 p.m.

**South Region** Donna R. Liggins Recreation Center March 2, 2023 | 5:30-7 p.m.

**North Region** Flagstaff Aquaplex March 8, 2023 | 5:30-7 p.m.

1. what is y	our zip code? \	1000					
2. What is y	our age range?	(Circle one)	Under 18	18-33	34-54	55-64	65+
3. What is y	our total house	hold income? (Ci	rcle one) \$27,	750 or less 1	More than \$27,75	O Prefer not	to disclose
Optional:  • Nam • Emai • Addr	eJackie il: Jackie ress: 1631	OSonne 1000 65 W. Zage	LAN NEW WAR	ersa Ail. cu	City Ann	St	ate A
4. Please in	dicate what yo	ur comment is re	garding ( <i>check d</i>	ıll that apply)			
□ Visio	on and Goals						
☐ Anti	cipated Needs						
	cipated Revenu	es					
	ding Priorities	0 . 4	1-	MAG	Port St	1000 G	Date
Othe	er Dog,	PARKSO	1 Spro	of the	The second	ope so	
Comments	V	the he	p ful	2	Real St		
Would you li	ke someone fro	m the ADOT LRT	P Team to respor	nd to your com	nment? Yes _	No	
2 PQ					que to		the
fuble	O Seer	y-15 4	Las D	Choic	<i>e</i> .		
Where	is t	Le le	ght R.		Setween	PHZ	et tuc
Fire	Proj	est in	) this	Plan	,		
-			1-00-7			1-10	-
	_						



100145



# COMMENT FORM

If you attended a public meeting in-person, please indicate meeting you attended by circling the location below.

**Central Region GateWay Community College** February 28, 2023 | 5:30-7 p.m.

**South Region** Donna R. Liggins Recreation Center March 2, 2023 | 5:30-7 p.m.

**North Region** Flagstaff Aquaplex March 8, 2023 | 5:30-7 p.m.

1. What is your zip code?	
2. What is your age range? (Circle one) Under 18 18-33	34-54 55-64 65+
3. What is your total household income? (Circle one) \$27, 750 or le	ess More than \$27,750 Prefer not to disclose
Optional: D · ( )	
· Name: Don Darlargeon	
· Email: ballarde cox, net	
Name: Don Baillargeon     Email: parlard@cox.net     Address: 311 N Boulder Tor	CityStateState
	State State
4. Please indicate what your comment is regarding (check all that a	unnly)
☐ Vision and Goals	PP-//
☐ Anticipated Needs	
☐ Anticipated Revenues	
☐ Funding Priorities	
□ Other	
- Other	
Comments	
	V
Would you like someone from the ADOT LRTP Team to respond to you	ur comment? Yes No
Co	ivrent
Is there a section in thep. reviews past plan accoracies	law marka wlay lhat
TS 1 . 4 . 5 CT . ON IN DUCK.	jong range plan 3 mai
reviews past plan accoracies	and deficiencles in the
-1	
plans?	
Interests command that AD	NAT does not college to
	10 ) 010 (5 M ) 40 VO (412
for funds directly.	
R	I A Maril Magazi
Regarding Passenger rail service	would that require HPO)
7 MAGT PAG to be imple	nonted?
I TITU I TO DE IMORE	, in all tool





# **COMMENT FORM**

If you attended a public meeting in-person, please indicate meeting you attended by circling the location below.

**Central Region** GateWay Community College February 28, 2023 | 5:30-7 p.m.

1. What is your zip code?

**South Region** Donna R. Liggins Recreation Center (March 2, 2023 | 5:30-7 p.m.

**North Region** Flagstaff Aquaplex March 8, 2023 | 5:30-7 p.m.

Please indicate what your comment is regarding (check all that apply)    Vision and Goals   Anticipated Needs   Anticipated Revenues   Funding Priorities   Other    Other    Other    Other	onal:  Name: // Email:2  Address:	LLEN KINN KINNISON E 139 N CAM	lison Salc. org IND ESPA	Nor, Tuc.	SON 3571	City	State
uld you like someone from the ADOT LRTP Team to respond to your comment? Yes No	<ul><li>□ Vision and</li><li>□ Anticipated</li><li>□ Anticipated</li><li>□ Funding Pr</li></ul>	Goals d Needs d Revenues	nment is rega	rding ( <i>check d</i>	all that apply)		
	ıld you like som						



85705

2050 LONG-RANGE TRANSPORTATION PLAN | ARIZONA DEPARTMENT OF TRANSPORTATION



# **COMMENT FORM**

If you attended a public meeting in-person, please indicate meeting you attended by circling the location below.

### **Central Region** GateWay Community College February 28, 2023 |5:30-7 p.m.

1. What is your zip code?

### **South Region** Donna R. Liggins Recreation Center March 2, 2023 | 5:30-7 p.m.

**North Region** Flagstaff Aquaplex March 8, 2023 | 5:30-7 p.m.

	nat is your age range? (Circle one) nat is your total household income?		8-33 34-54 or less More than \$27,7	55-64 65+ 50 Prefer not to disclose
Option	pal:			
•	Name: MICHAL TAM ARACA Email: Lymaracum & y aho	<u>.                                    </u>		
•	Email: tymaracum & y aho	J. COM		
•	Address:		City	State
4. Ple	ease indicate what your comment i	s regarding ( <i>check all tl</i>	nat apply)	
	Vision and Goals			
	Anticipated Needs			
	Anticipated Revenues			
	Funding Priorities			
	Other			
Comm	ents			
Would	you like someone from the ADOT L	_RTP Team to respond to	o vour comment? Yes	No
_ N	1) MICROPHONE- DIFFICU	CTY HEARING SOME	OF PRESUNTATION	WD QUESTIONS
	V SUME VISUALY TOUSH.			
			100 (00 00)	10.24164
_				
_				
-			7-00-5	





# **COMMENT FORM**

If you attended a public meeting in-person, please indicate meeting you attended by circling the location below.

**Central Region** GateWay Community College February 28, 2023 | 5:30-7 p.m.

1. What is your zip code? 85705

**South Region** Donna R. Liggins Recreation Center March 2, 2023 | 5:30-7 p.m.

**North Region** Flagstaff Aquaplex March 8, 2023 | 5:30-7 p.m.

Name: LOWAN HINENS     Email: Loyanhavens @ a	www.l.com	
Address:	City	State
4. Please indicate what your commend Vision and Goals  Anticipated Needs	t is regarding (check all that apply)	
<ul><li>Anticipated Revenues</li><li>Funding Priorities</li><li>Other</li></ul>		
o other		
Comments	T LRTP Team to respond to your comment? Yes	No
Comments  Vould you like someone from the ADO	T LRTP Team to respond to your comment? Yes	
Comments  Vould you like someone from the ADO		
Comments  Would you like someone from the ADO		
Comments  Would you like someone from the ADO		

(34-54



65+

# **COMMENT FORM**

If you attended a public meeting in-person, please indicate meeting you attended by circling the location below.

**Central Region** GateWay Community College February 28, 2023 | 5:30-7 p.m.

2. What is your age range? (Circle one)

# **South Region**

Donna R. Liggins Recreation Center March 2, 2023 | 5:30-7 p.m.

**North Region** Flagstaff Aquaplex March 8, 2023 | 5:30-7 p.m.

55-64

YOUR INPUT IS IMPORTANT TO US! Please answer the following questions and return your comment form in at the meeting or by email or mail to one of the addresses printed below. Completion of this form is completely voluntary and helps the project team understand the public's views. Personal demographic information is used to determine whether ADOT reached a cross-section of the population and will not be shared with others. Thank you.

18-33

Under 18

3. What is your total household income? (Circle one) \$2	27, 750 or less More than \$27,750	Prefer not to disclose
Optional:		
• Name:		
Email:		
Address:	City	State
4. Please indicate what your comment is regarding (chec	k all that apply)	
☐ Vision and Goals		
☐ Anticipated Needs		
☐ Anticipated Revenues		
☐ Funding Priorities		
□ Other		
Comments		
Would you like someone from the ADOT LRTP Team to respect the time to the minutes people as an all then minutes are all then minutes are all the minutes are all the more conjunted as an all the people are all the more for the conjunction to expansion.  MOCTORORIES COMPANIENT to	toppreciate focus toppreciate focus toppreciate focus econs to facil to ternature to willen topereciate expension, the full which has mul	the strategies
ADOT2020Plan.com ADOT Communications 1655 W. Jackson St., MD 126F Phoe	enix, AZ 85007	king fers, remote
	WORK, All TO	Ling TDM

**Central Region** 

ADOT Communications 1655 W. Jackson St., MD 126F Phoenix, AZ 85007



**North Region** 

# **COMMENT FORM**

**South Region** 

If you attended a public meeting in-person, please indicate meeting you attended by circling the location below.

GateWay Community College February 28, 2023 [5:30-7 p.m.	Donna R. Liggins Recreation Center March 2, 2023   5:30-7 p.m.	Flagstaff Aquaplex March 8, 2023   5:30-7 p.m.
meeting or by email or mail to one of the helps the project team understand the ADOT reached a cross-section of the position.  1. What is your zip code: 2. What is your age range? (Circle one)	use answer the following questions and return the addresses printed below. Completion of the public's views. Personal demographic inform opulation and will not be shared with others.  Under 18 18-33 34-5  (Circle one) \$27,750 or less More than	ation is completely voluntary and ation is used to determine whether Thank you.  4 55-64 65+
	11 150 gmail.com wderosa Parkway cityFL	AGState AZ_
Funding Priorities	e AZ511 System.	· * * * * * * * * * * * * * * * * * * *
Would you like someone from the ADOT on DUC rea the THO rea and the Oa awesome	TERTP Team to respond to your comment?	rest joh Recently resurfacing, were
ADOT2020Plan.com ADOT Communications 1655 W. Jackson	placa to Pinon) en #Novajo, he	e rer needs





If you attended a public meeting in-person, please indicate meeting you attended by circling the location below.

**Central Region** GateWay Community College February 28, 2023 | 5:30-7 p.m.

South Region Donna R. Liggins Recreation Center March 2, 2023 | 5:30-7 p.m.

**North Region** Flagstaff Aquaplex March 8, 2023 | 5:30-7 p.m.

YOUR INPUT IS IMPORTANT TO US! Please answer the following questions and return your comment form in at the meeting or by email or mail to one of the addresses printed below. Completion of this form is completely voluntary and helps the project team understand the public's views. Personal demographic information is used to determine whether ADOT reached a cross-section of the population and will not be shared with others. Thank you.

- 1. What is your zip code? 76502
- 2. What is your age range? (Circle one)

Under 18

18-33

34-54 55-64 65+

3. What is your total household income? (Circle one) \$27, 750 or less More than \$27,750) Prefer not to disclose

Optional:

- Name: Vernitu S. Isosie
- Email: Liedervins enavajochopters
- Address: PO. Bux 208

city Unumbers

- 4. Please indicate what your comment is regarding (check all that apply)
  - Vision and Goals
  - Anticipated Needs
  - Anticipated Revenues
  - Funding Priorities
  - Y Other

#### Comments

Would you like someone from the ADOT LRTP Team to respond to your comment? ✓ Yes No

Modernization: Putting Forth Gurding prosities to Sting roadways in ruralareas such as spacke court Plackflooding Which caused Overtopping of roods Which also inalides erosion sround Culverts under the meeting & the roads which washes out pow fences, filling up 2 culverts it sand washed arrow hamay. This is such



65+

Prefer not to disclose

## **COMMENT FORM**

If you attended a public meeting in-person, please indicate meeting you attended by circling the location below.

### **Central Region**

**GateWay Community College** February 28, 2023 [5:30-7 p.m.

1. What is your zip code? 86003 2. What is your age range? (Circle one)

### **South Region**

Donna R. Liggins Recreation Center March 2, 2023 | 5:30-7 p.m.

**North Region** Flagstaff Aquaplex March 8, 2023 | 5:30-7 p.m.

55-64

YOUR INPUT IS IMPORTANT TO US! Please answer the following questions and return your comment form in at the meeting or by email or mail to one of the addresses printed below. Completion of this form is completely voluntary and helps the project team understand the public's views. Personal demographic information is used to determine whether ADOT reached a cross-section of the population and will not be shared with others. Thank you.

18-33

Under 18

3. What is your total household income? (Circle one) \$27,750 or less More than \$27,750

Optional:		
Name:		
• Email:		
Address:	City	State
4. Please indicate what your comment is regarding (che Vision and Goals Anticipated Needs Anticipated Revenues Funding Priorities Other	eck all that apply)	
Comments		
Would you like someone from the ADOT LRTP Team to re	espond to your comment? Yes	_ No
- Apot news to cut powement Public Transit like Rail to get out of Apots 1:46:1/dy	cent Roads to reduce	its liability
realing the Revenue + Needs.  I would enrounce ADOT to enrounce Maintenance 18886.		





If you attended a public meeting in-person, please indicate meeting you attended by circling the location below.

#### **Central Region**

**GateWay Community College** February 28, 2023 | 5:30-7 p.m.

#### South Region

Donna R. Liggins Recreation Center March 2, 2023 | 5:30-7 p.m.

**North Region** Flagstaff Aquaplex March 8, 2023 | 5:30-7 p.m.

ional:		·	·		,	750 Prefer not to disclose
• N	ame:					
	mail:					
• A	ddress:		<u></u>		City	State
<ul><li>V</li><li>A</li><li>A</li><li>F</li></ul>	e indicate what your Vision and Goals Anticipated Needs Anticipated Revenues Funding Priorities Other		egarding ( <i>ci</i>	heck all that (	apply)	
	u like someone from				ur comment? Yes	<del>_</del>
R	Escarch on	optimal	paven	ent for	cold clima	v/undo pesses.
		1000	- 1100			





If you attended a public meeting in-person, please indicate meeting you attended by circling the location below.

Central Region	South Region	North Region
GateWay Community College	Donna R. Liggins Recreation Center	Flagstaff Aquaplex
February 28, 2023  5:30-7 p.m.	March 2, 2023   5:30-7 p.m.	March 8, 2023   5:30-7 p.m.
meeting or by email or mail to one of t helps the project team understand the	ease answer the following questions and return the addresses printed below. Completion of the public's views. Personal demographic inform opulation and will not be shared with others.	is form is completely voluntary and ation is used to determine whether
1. What is your zip code? 6633 2. What is your age range? (Circle one		4 55-64 65+
3. What is your total household incom	ie? (Circle one) \$27, 750 or less More than	\$27,750 Prefer not to disclose
Optional:  Name: Defina Bina Email: azdeanna a Address: 10 Est cella	levial.com Rd. City_	Bedona State AZ
<ul> <li>4. Please indicate what your commer</li> <li>Vision and Goals</li> <li>Anticipated Needs</li> <li>Anticipated Revenues</li> <li>Funding Priorities</li> <li>Other</li> </ul>	nt is regarding ( <i>check all that apply</i> )	
Comments		
Would you like someone from the ADO	T LRTP Team to respond to your comment?	Yes No
Incedaques answered plea	tion has weed, a	us ec
Do passenger in Airzona	Lars driving on pul	on DOTapprove



If you attended a public meeting in-person, please indicate meeting you attended by circling the location below.

#### **Central Region**

**GateWay Community College** February 28, 2023 |5:30-7 p.m.

### **South Region**

Donna R. Liggins Recreation Center March 2, 2023 | 5:30-7 p.m.

**North Region** Flagstaff Aquaplex March 8, 2023 | 5:30-7 p.m.

1. What is your zip code? \$6004
2. What is your age range? (Circle one) Under 18 18-33 (34-54) 55-64 65+
3. What is your total household income? (Circle one) \$27, 750 or less   More than \$27,750 / Prefer not to disclose
Optional:
<ul> <li>Name: Kim Robinson</li> <li>Email: Krobinson øg ø 4 @ gm ail. com</li> </ul>
· Email: Krobinson og ø 4 (a) gmail. com
• Address: City State
4. Please indicate what your comment is regarding (check all that apply)
🕱 Vision and Goals
☐ Anticipated Needs
☐ Funding Priorities
Other
Comments
Would you like someone from the ADOT LRTP Team to respond to your comment? Yes $\cancel{\mathcal{X}}$ No
I'm hoping to see the rest areas all rest areas reosen
I'm hoping to see the rest areas, all rest areas, reopen for the general public, not just commercial rehicles.
tor the general public, not just commercial reliables.
This was an excellent presentation! Thank you
prosovoja prosovoja kaj



If you attended a public meeting in-person, please indicate meeting you attended by circling the location below.

#### **Central Region**

**GateWay Community College** February 28, 2023 [5:30-7 p.m.

#### **South Region**

Donna R. Liggins Recreation Center March 2, 2023 | 5:30-7 p.m.

North Region Flagstaff Aquaplex March 8, 2023 | 5:30-7 p.m,

YOUR INPUT IS IMPORTANT TO US! Please answer the following questions and return your comment form in at the meeting or by email or mail to one of the addresses printed below. Completion of this form is completely voluntary and helps the project team understand the public's views. Personal demographic information is used to determine whether ADOT reached a cross-section of the population and will not be shared with others. Thank you.

1. What is your zip code? 6003  2. What is your age range? (Circle one)  Under 18	18-33	55-64 65+
3. What is your total household income? (Circle one) \$27,	750 or less More than \$27,75	
Optional:		
• Name:		
Email:		
Address:	City	State
4. Please indicate what your comment is regarding (check of Vision and Goals  X Anticipated Needs  Anticipated Revenues  Funding Priorities  Other	ill that apply)	
Comments		

#### C

Nould you like someone from the ADOT LRTP Team to respond to your comment? Yes No
I am disappointed that I must own a car to three in
my community. There are no vasful public transit which should be
the goal for reducing climate change. It appears from the graphs
and posters were just ingraring that we cannot keep producing roads and expect the problem to go away. We need sorte public transit, massive taxes on SUVG and Small Light Trucks. As a bike computer there are
and expect the problem to go away. He need sorte public transit, massive
taxes on SUVg and Gnall Light Trucks. As a bike commoter there are
no easy Rail public transit to Phoenix, bow am I to avoid cars athornis

# Appendix M—Earned Media Clips



#### 03.07.23 ADOT Media Clips

Group Totals

Totals Total National Audience: 0 National Media Value: \$0.00 Total Audience: 80,611

### General: 2 MVD: 1 Planning and Public Involvement: 1 Media Value: \$691.93 Projects: 3 General (2) The Sun (Yuma, Arizona) T March 6, 2023 | 01:31 PM PST | 6 hours ago Yuma council to meet with legislators, attend water hearing The Yuma City Council will meet with state legislators on Tuesday and Wednesday to discuss local issues. ... The tentative schedule includes ... meetings with Gov. Hobbs and Chief of Staff Allie Bones $\dots$ and officials with the Arizona Department of Transportation $\dots$ ♥ 1 NA Š NA azgovernor.gov March 6, 2023 | 12:20 PM PST | 7 hours ago Governor Hobbs Visits Arizona Border for Second Time In First 100 Days of H... The Governor visited ADOT and the San Luis Commercial Port of Entry in order to observe the infrastructure and trade aspects of the Port of Entry and how ADOT, GSA, and U.S Customs work together to facilitate trade. ♥ 1 NA \$ NA MVD (1) inbusinessphx.com March 6, 2023 | 08:36 AM PST | 11 hours ago Arizona License and I.D. Cards Are Getting an Updated Look The Arizona Department of Transportation Motor Vehicle Division (MVD) will be releasing brand new driver license and ID cards this March. The new design will include several new security features that help prevent counterfeit reproductions or fraudulent use. Š NA Planning and Public Involvement (1) 1,767 💲 0.97 eastvalleytribune.com March 6, 2023 | 11:34 AM PST | 8 hours ago Passenger rail dispute likely to resume Tuesday Arizona Department of Transportation and the Maricopa Association of Governments ... have been looking at commuter rail for some time and commissioned a number of studies ... ADOT in 2015 completed a five-year study looking at the feasibility of a passenger rail system between Tucson and Phoenix ... 1,767 \$ 0.97 Projects (3) **9** 78,844 **\$** 690.96 Arizona Daily Star (Tucson) T March 6, 2023 | 12:40 PM PST | 7 hours ago Road closures in Pima County this week An online meeting hosted by the Arizona Department of Transportation is scheduled for Thursday, March 9. The department is asking for the public's feedback on transportation priorities for its "2050 Long Range Transportation Plan."

61,402 \$ 258.30

KPNX (NBC)

March 6, 2023 | 04:00 AM MST | 17 hours ago

Ch. 12 @ 4 a.m.

Anchor read: Preview of upcoming construction projects and their associated restrictions.











KTVK (Independent)

March 5, 2023 | 09:00 PM MST | 1 day ago

### Ch. 3 @ 9 p.m.

Anchor read: Drivers on US 60 may encounter debris from a weekend pavement-removal project.



Phoenix (Prescott)



\$ 297.89



#### 3.10.23 ADOT Media Clips

Group Totals I-10 Wild Horse Pass Corridor: 1 Projects: 4 Safety: 1 Totals
Total National Audience: 0
National Media Value: \$0.00
Total Audience: 220,559

### Safety: 1 Media Value: \$322.25 I-10 Wild Horse Pass Corridor (1) 9,189 \$ 121.41 KGUN (ABC) March 9, 2023 | 06:00 AM MST | 15 hours ago Good Morning Tucson- I-10 widening project Anchor read on bipartisan effort to expand I-10, followed by a segment on ADOT's Long-Range Transportation Plan. • 9,189 \$ 121.41 (E) Tucson (Sierra Vista) Projects (4) 68,223 \$ 129.27 March 9, 2023 | 01:55 PM PST | 6 hours ago Overnight lane restrictions on US 95 near Yuma There will be overnight lane restrictions on US 95 between Rifle Range Road (milepost 35) and Wellton Mohawk Canal Bridge (milepost 39) beginning March 9. ♥ 1 NA Š NA the standard newspaper. on line T March 9, 2023 PST | 8 hours ago Traffic light near The Last Stop being argued What board member Jean Bishop referenced as a "what the heck were you thinking" letter will be composed for delivery to the Arizona Department of Transportation (ADOT) after Mohave County Supervisors expressed bewilderment by placement of a traffic light on U.S. 93 north of Kingman. \* abc15.com March 9, 2023 | 09:11 AM PST | 11 hours ago Widening I-10 a priority for Rep. Ciscomani Pat Parris It is an issue with true bipartisan support, according to Juan Ciscomani. Arizona's freshman congressman tells our sister station KGUN 9 that he is making it a priority to widen I-10, the major corridor between Tucson and Phoenix. 58,773 \$ 29.39 KVOA (NBC) March 9, 2023 | 06:00 AM MST | 15 hours ago Tucson Today at 6am- Transportation meeting Anchor read about transportation plan meeting tonight. Tucson (Sierra Vista) 9,450 \$ 99.88 (E) Safety (1) 143,147 \$ 71.57 azcentral.com March 9, 2023 | 01:29 PM PST | 7 hours ago Arizona will see warmer weather, melting snow and increasing flood risk in th...

safety tips for driving near flooded areas from the Arizona Department of Transportation.

Š 71.57

143,147

### Appendix N—Website Analytics

Approximately 3,700 users visited the ADOT 2050 Long Range Transportation Plan website (adot2050plan.com) between February 28-March 31, 2023.



Figure 1 - Website Visits from February 28 - March 31, 2023

The highest spike of visitors was on March 8, 2023 when 626 users visited the site and the web pages were viewed 9,247 times overall. This corresponds to a series of e-blasts sent out March 7-8.

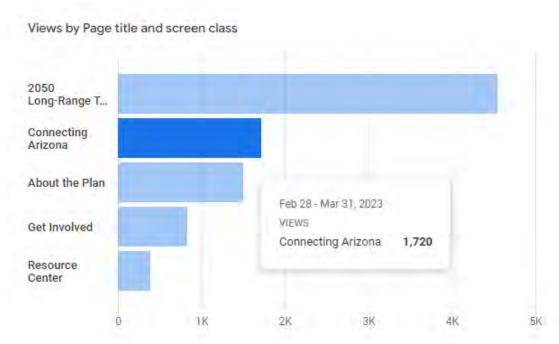


Figure 2 - Website Page Views During Comment Period

Of those that visited during that time, the most popular page was the home page followed by Connecting Arizona ("Why You Should Care") with 1,720 users clicking over to read more about the plan.

	Page title and screen class 👻 🛨	↓ Views	Users	Views per user
		<b>9,247</b> 100% of total	3,675 100% of total	<b>2.52</b> Avg 0%
1	2050 Long-Range Transportation Plan - Arizona Department Of Transportation	4,547	3,237	1.40
2	Connecting Arizona	1,720	1,391	1.24
3	About the Plan	1,504	1,238	1.21
4	Get Involved	833	605	1.38
5	Resource Center	386	288	1.34
6	FAQs	257	230	1.12

Figure 4 - Page Views and Visitors During Comment Period

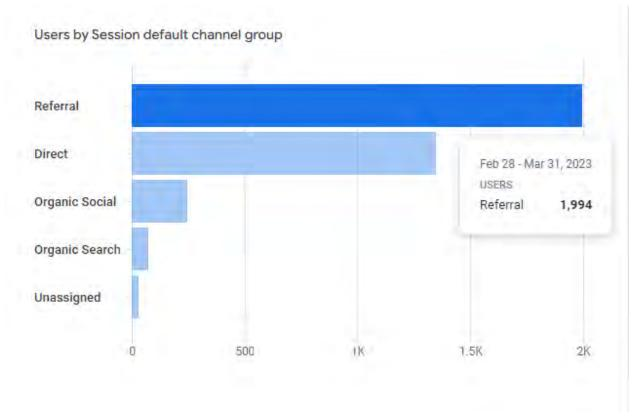


Figure 3 - Users via Source During Comment Period

Lastly, most users discovered the website via URLs linked on other web pages or via e-blasts (referrals.) The second-most common ways visitors found the website was via typing the URL into their browser directly (Direct), followed by social media searches or search engines.