

## RIGGS ROAD TRAFFIC INTERCHANGE AT SR 347

### **OVERVIEW**

The Arizona Department of Transportation (ADOT), in partnership with the Gila River Indian Community, Maricopa Association of Governments, and in coordination with the Bureau of Indian Affairs, has initiated a study for a proposed traffic interchange at Riggs Road and State Route (SR) 347.

#### **PURPOSE**

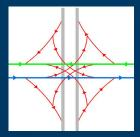
- Provide free-flowing traffic movements along SR 347 as it passes Riggs Road.
- Reconstruct the existing intersection to separate SR 347 from Riggs Road traffic on a new bridge.

### **NEED**

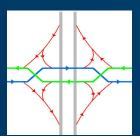
- Reduce traffic congestion and travel times.
- Reduce crash rates at the intersection.
- Enhance regional mobility.



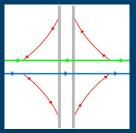
The study will evaluate a range of interchange alternatives to separate SR 347 from Riggs Road traffic on a new bridge. Alternatives developed will consider the following types:



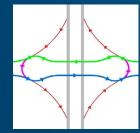
Single Point Urban Interchange (SPUI)



Diverging Diamond Interchange (DDI)

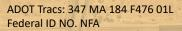


Diamond Interchange Tight Diamond (TDI) Spread Diamond (SDI)



Double Roundabout Interchange (DRI)

The study will include a Design Concept Report with a conceptual design for the Recommended Build Alternative for evaluation and decision making. The study team will identify and evaluate environmental impacts of a Recommended Build Alternative for the interchange and any mitigation, and compare those to a No Build Alternative, which represents the existing transportation system with ongoing maintenance.











# RIGGS ROAD TRAFFIC INTERCHANGE AT SR 347

### **KEY CONSIDERATIONS**

The study will consider various factors in the selection of a preferred alternative including:

- Gila River Indian Community, agency and public input.
- Minimizing right-of-way, allottee lands, environmental and utility impacts (including the GRICUA substation).
- Limiting impacts to traffic during construction.
- Future Community plans for development.
- Future 2050 traffic operations.
- Engineering considerations.
- · Estimated construction cost.

### **SCHEDULE**

The project is currently in the study phase. The study is expected to continue through summer of 2025. If a build alternative is selected, the project is anticipated to advertise for construction in late 2026.

### STAY INFORMED

Scan the code below to visit the project website or visit <u>tinyurl.com/riggsrdsr347</u> for more information and to subscribe for project updates by email.

### **CONTACT US**

• **Phone:** 480.589.4366

Email: Kimberly Larson at KLarson@azdot.gov

 Mail: ADOT Community Relations 1655 W. Jackson St., MD 126F Phoenix, AZ 85007



Pursuant to Title VI of the Civil Rights Act of 1964, the Americans with Disabilities Act (ADA) and other nondiscrimination laws and authorities, ADOT does not discriminate on the basis of race, color, national origin, sex, age, or disability. Persons that require a reasonable accommodation based on language or disability should contact Kimberly Larson at KLarson@azdot.gov or 480.589.4366. Requests should be made as early as possible to ensure the State has an opportunity to address the accommodation.



ADOT Tracs: 347 MA 184 F476 01L Federal ID NO. NFA





