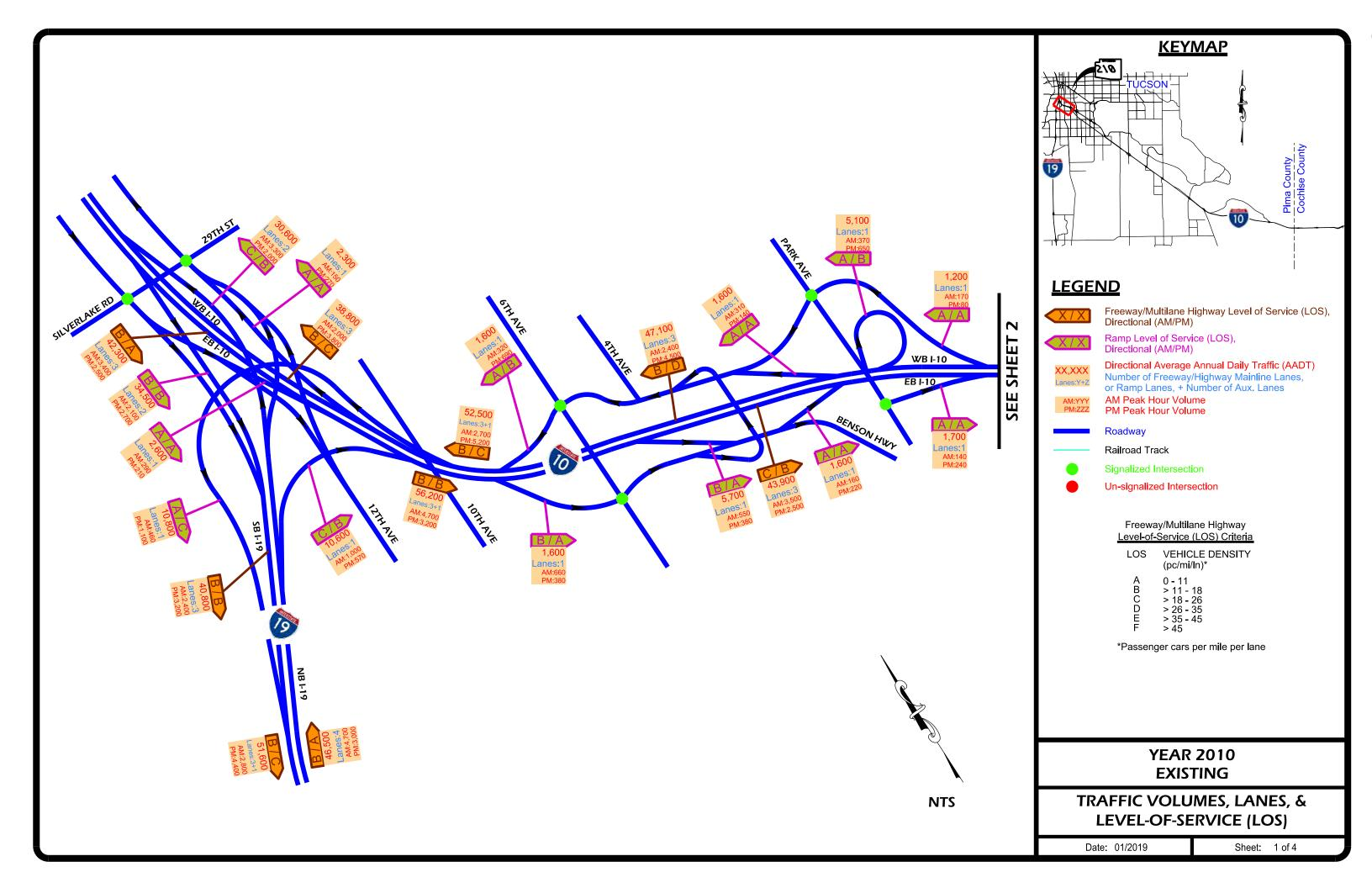
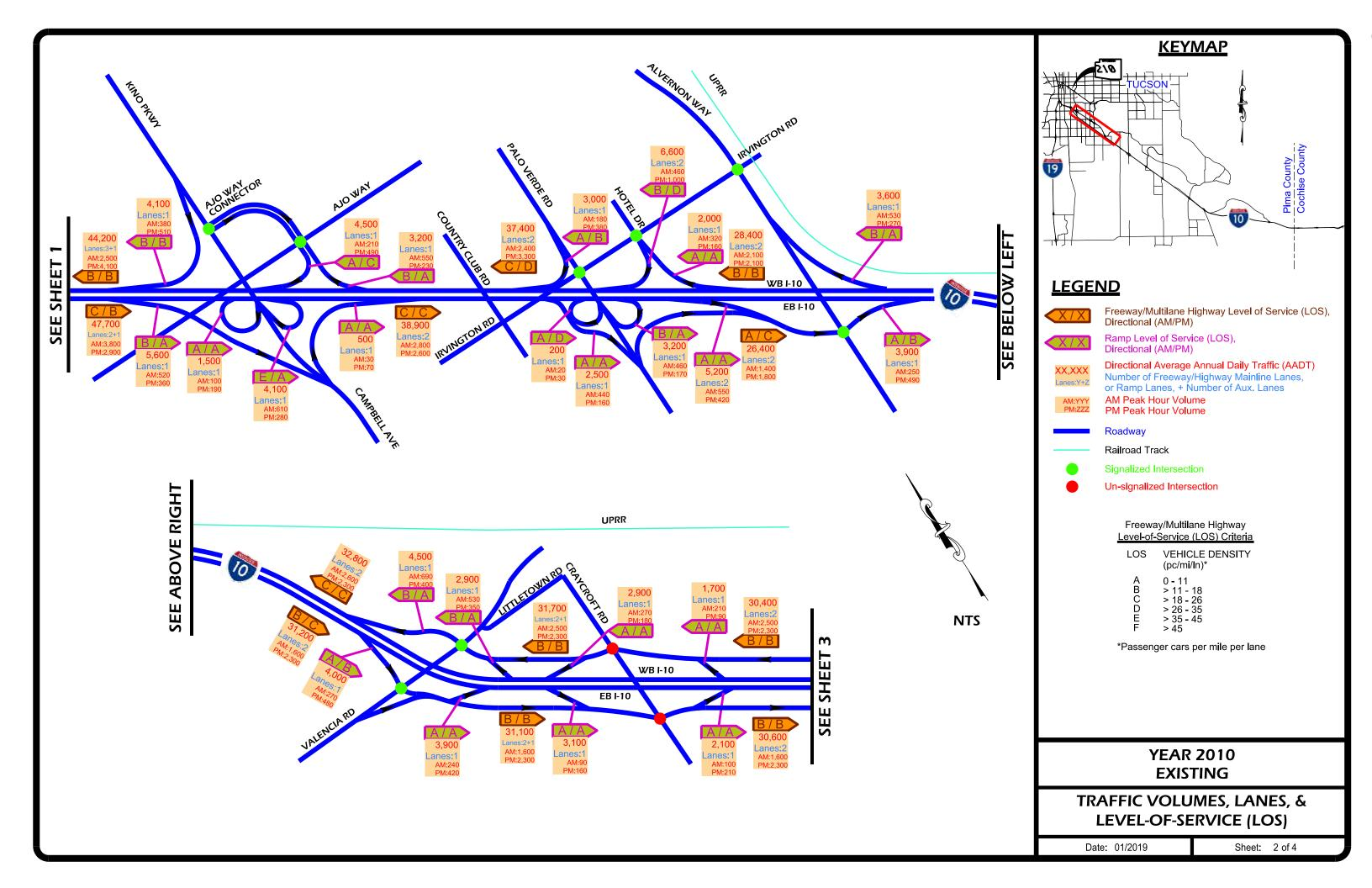


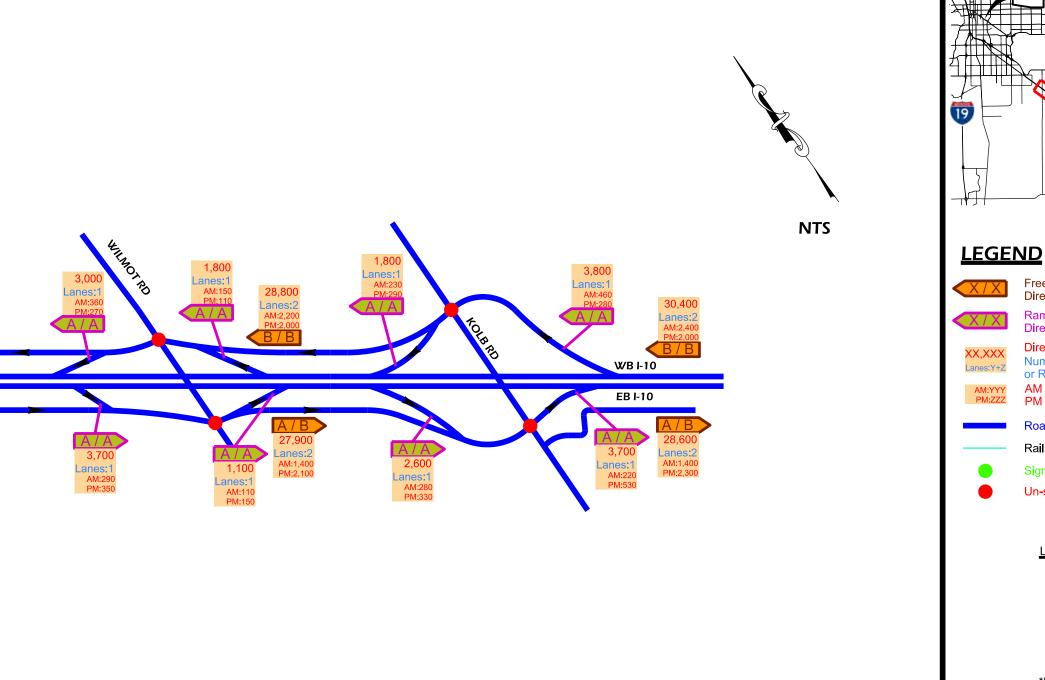
APPENDIX B FINAL TRAFFIC REPORT FIGURES



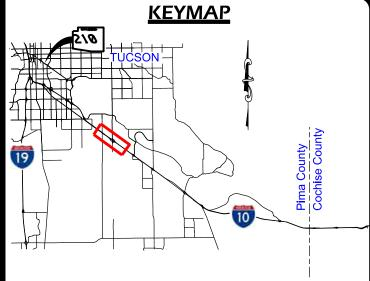
THIS PAGE INTENTIONALLY LEFT BLANK







SEE SHEET



Freeway/Multilane Highway Level of Service (LOS), Directional (AM/PM)

Ramp Level of Service (LOS), Directional (AM/PM)

Directional Average Annual Daily Traffic (AADT) Number of Freeway/Highway Mainline Lanes, or Ramp Lanes, + Number of Aux. Lanes



AM Peak Hour Volume PM Peak Hour Volume

Roadway Railroad Track

Signalized Intersection

Un-signalized Intersection

Freeway/Multilane Highway Level-of-Service (LOS) Criteria

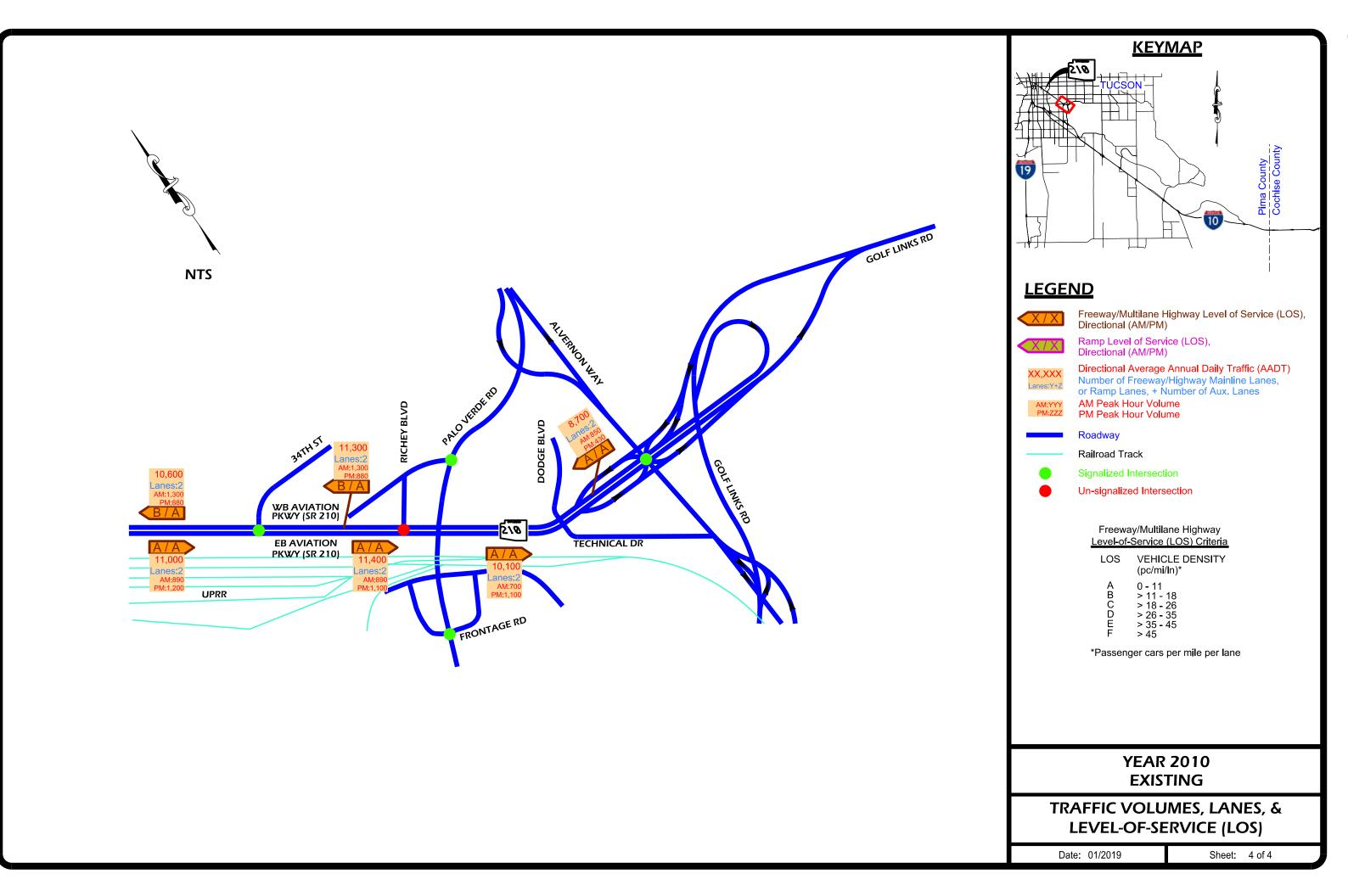
LOS VEHICLE DENSITY (pc/mi/ln)* 0 - 11 > 11 - 18 > 18 - 26 > 26 - 35 > 35 - 45 > 45 ABCDEF

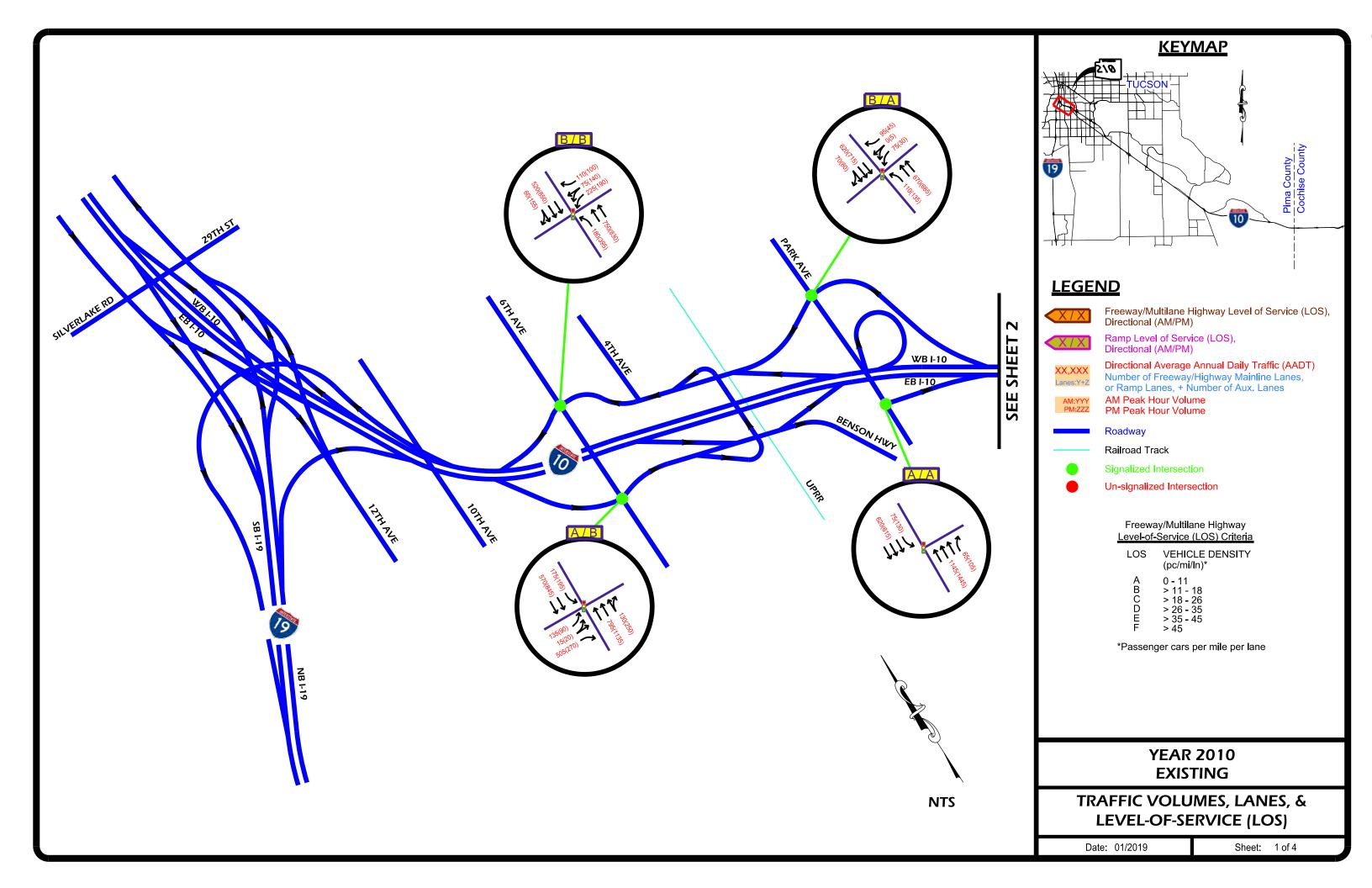
*Passenger cars per mile per lane

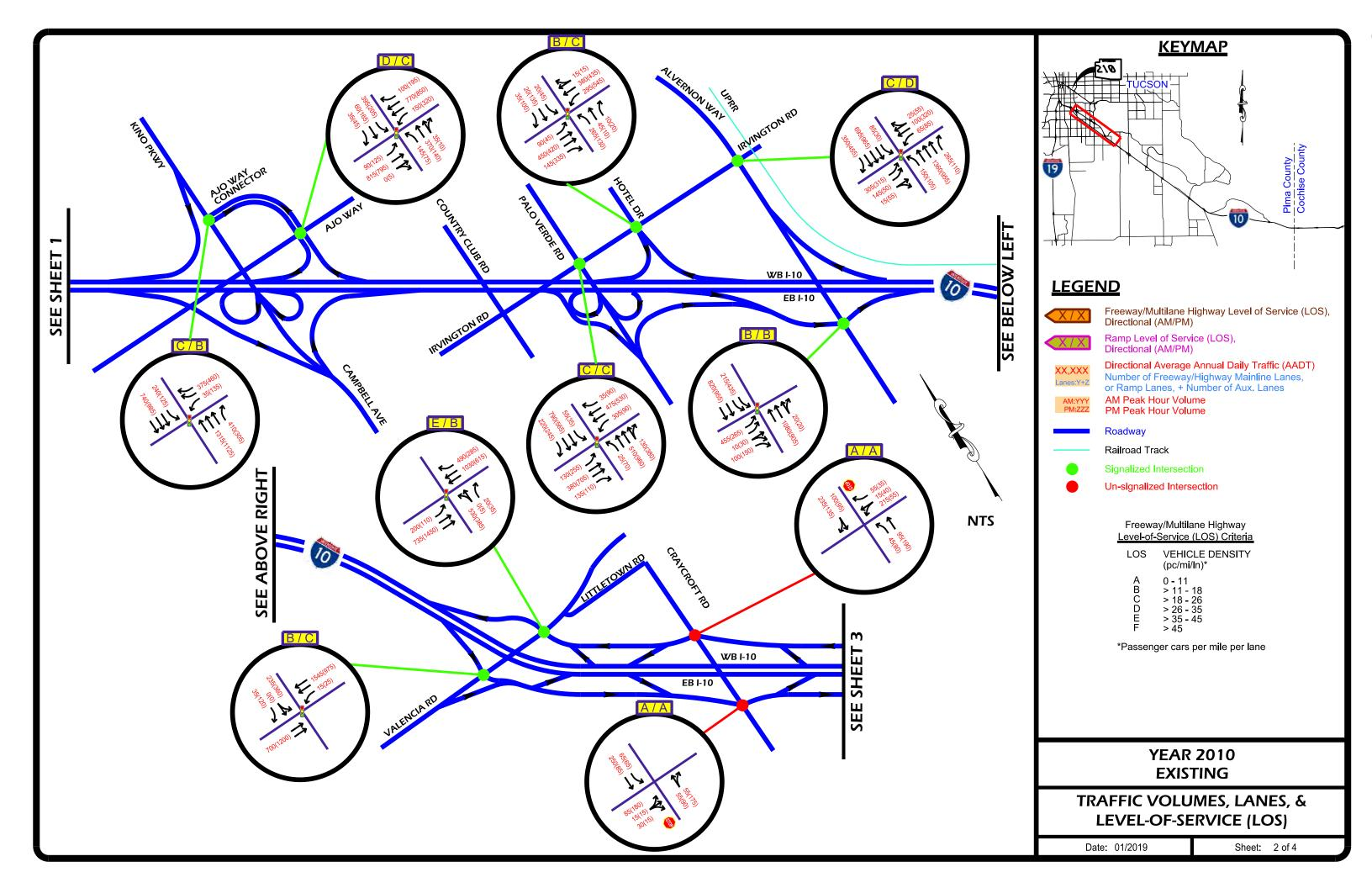
YEAR 2010 EXISTING

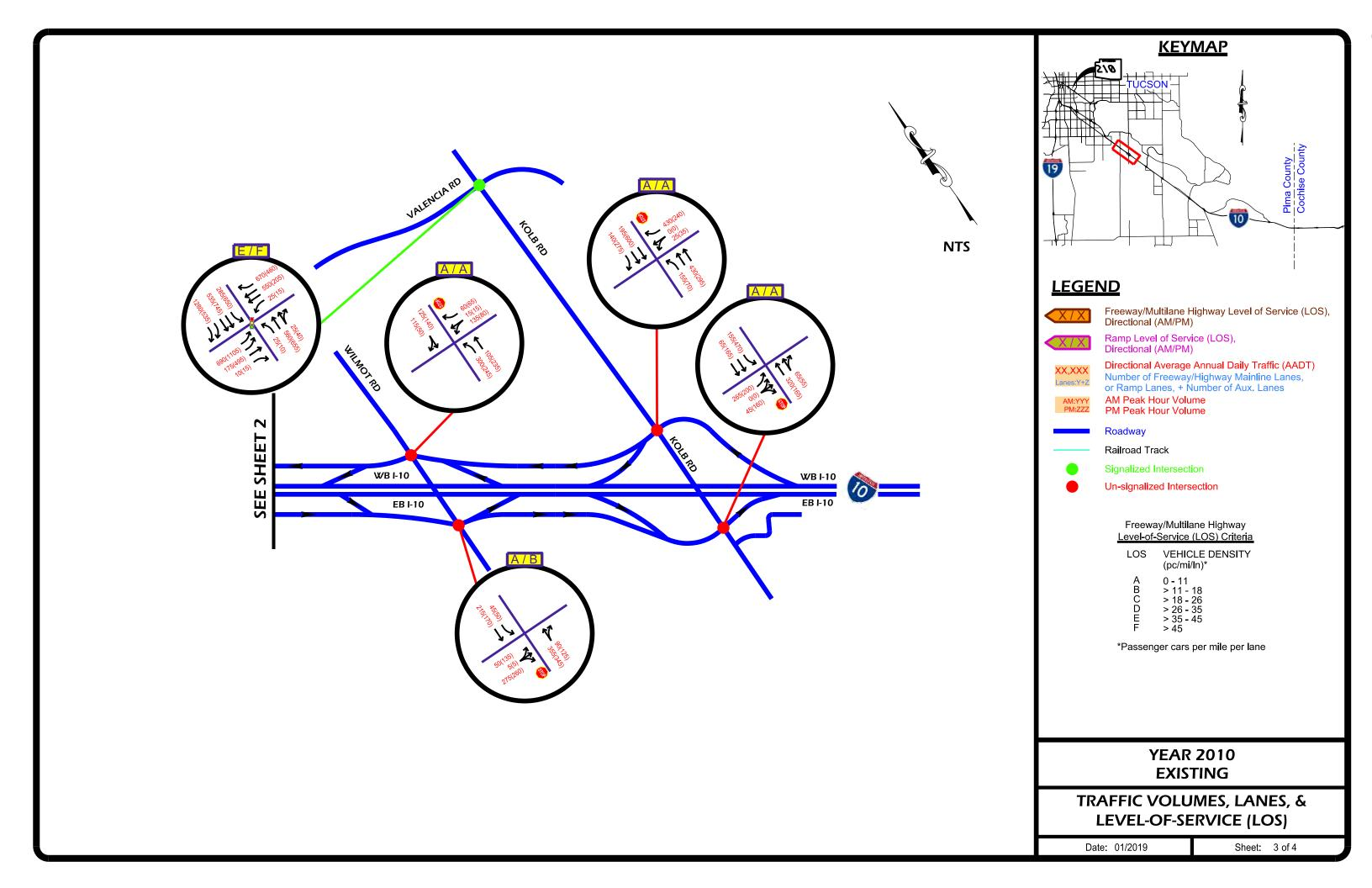
TRAFFIC VOLUMES, LANES, & **LEVEL-OF-SERVICE (LOS)**

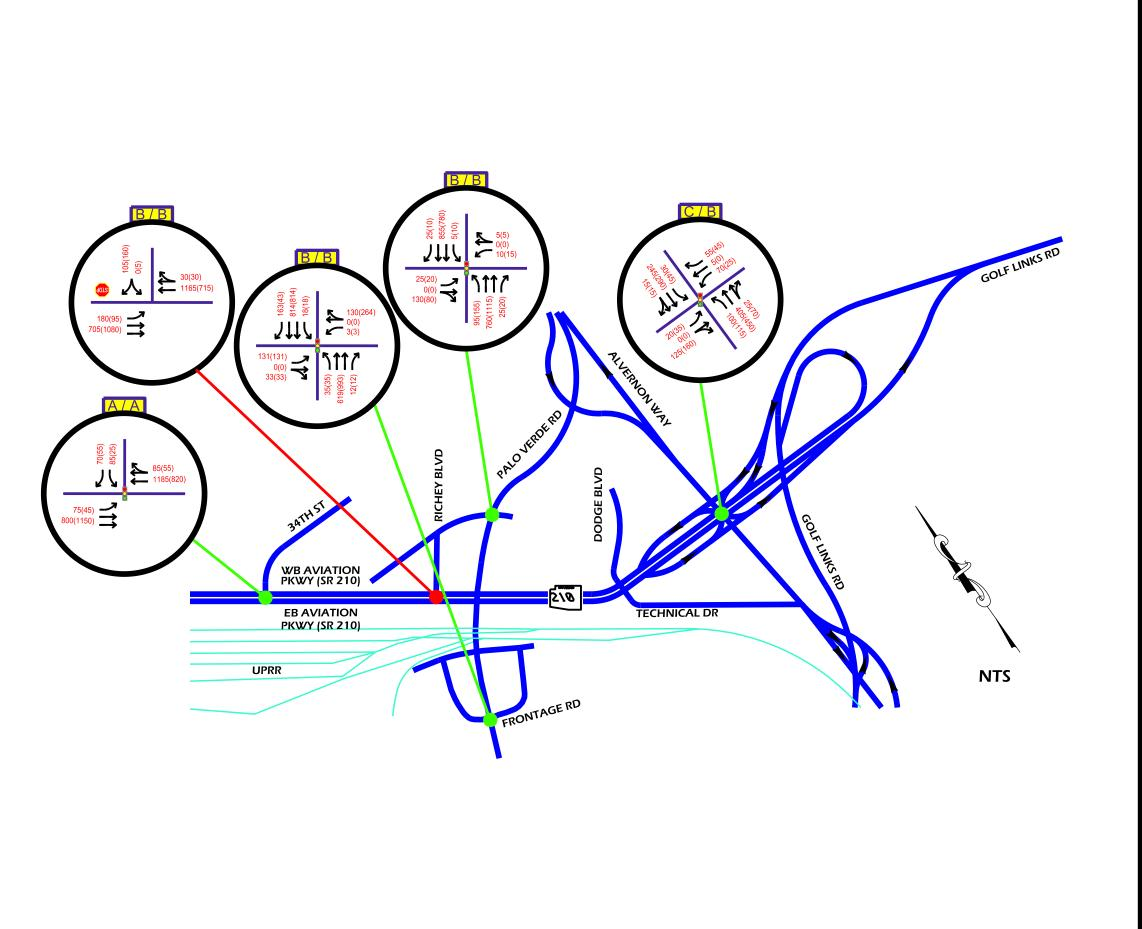
Date: 01/2019 Sheet: 3 of 4

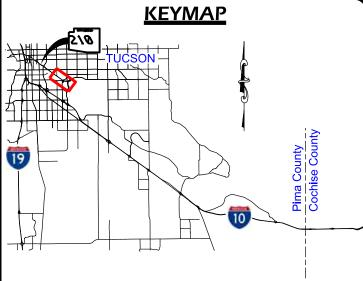












X/X

Freeway/Multilane Highway Level of Service (LOS), Directional (AM/PM)



Ramp Level of Service (LOS), Directional (AM/PM)



Directional Average Annual Daily Traffic (AADT) Number of Freeway/Highway Mainline Lanes, or Ramp Lanes, + Number of Aux. Lanes



AM Peak Hour Volume PM Peak Hour Volume



Roadway



Signalized Intersection



Un-signalized Intersection

Freeway/Multilane Highway Level-of-Service (LOS) Criteria

LOS VEHICLE DENSITY (pc/mi/ln)*

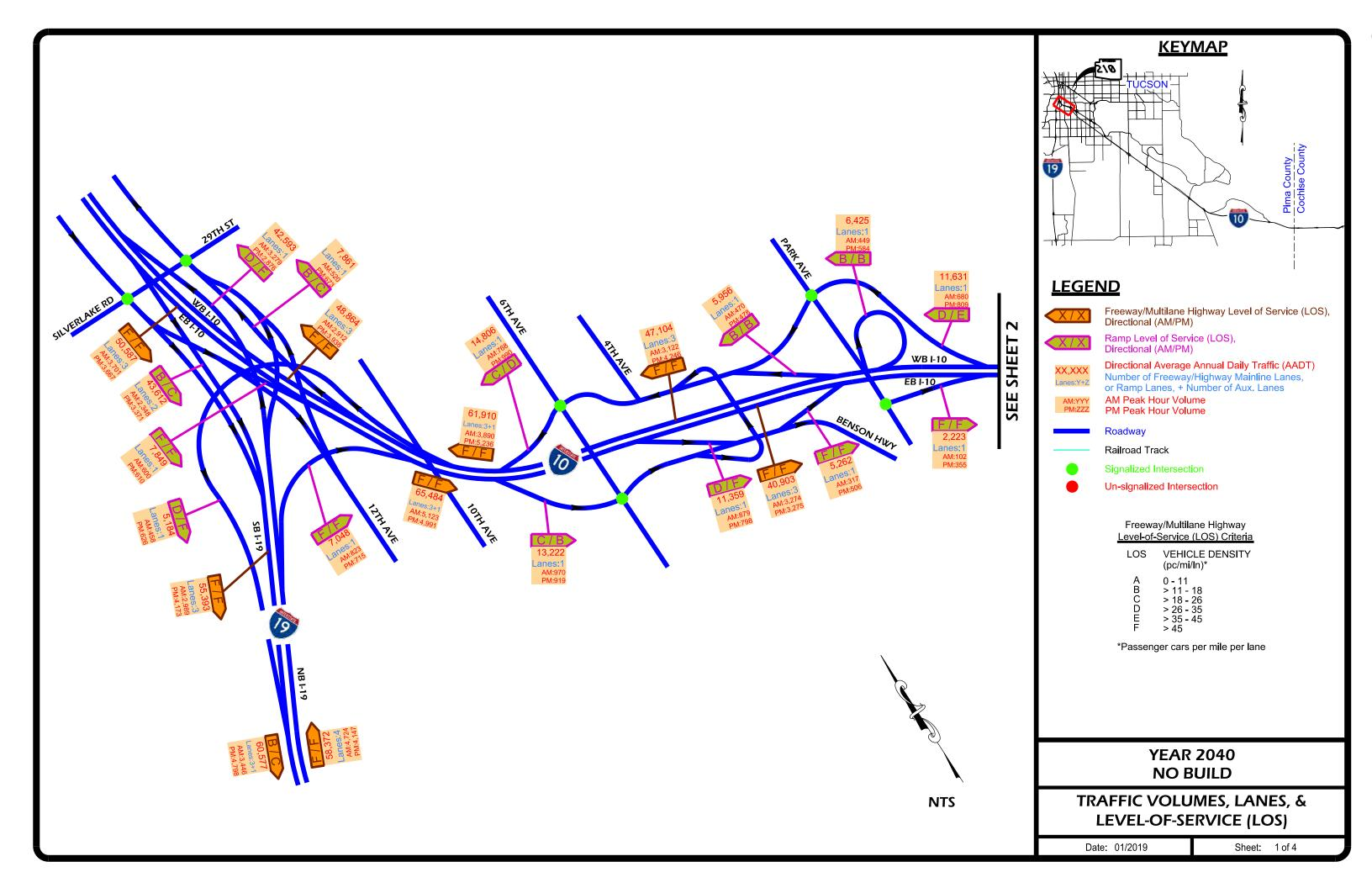
A 0 - 11
B > 11 - 18
C > 18 - 26
D > 26 - 35
E > 35 - 45
F > 45

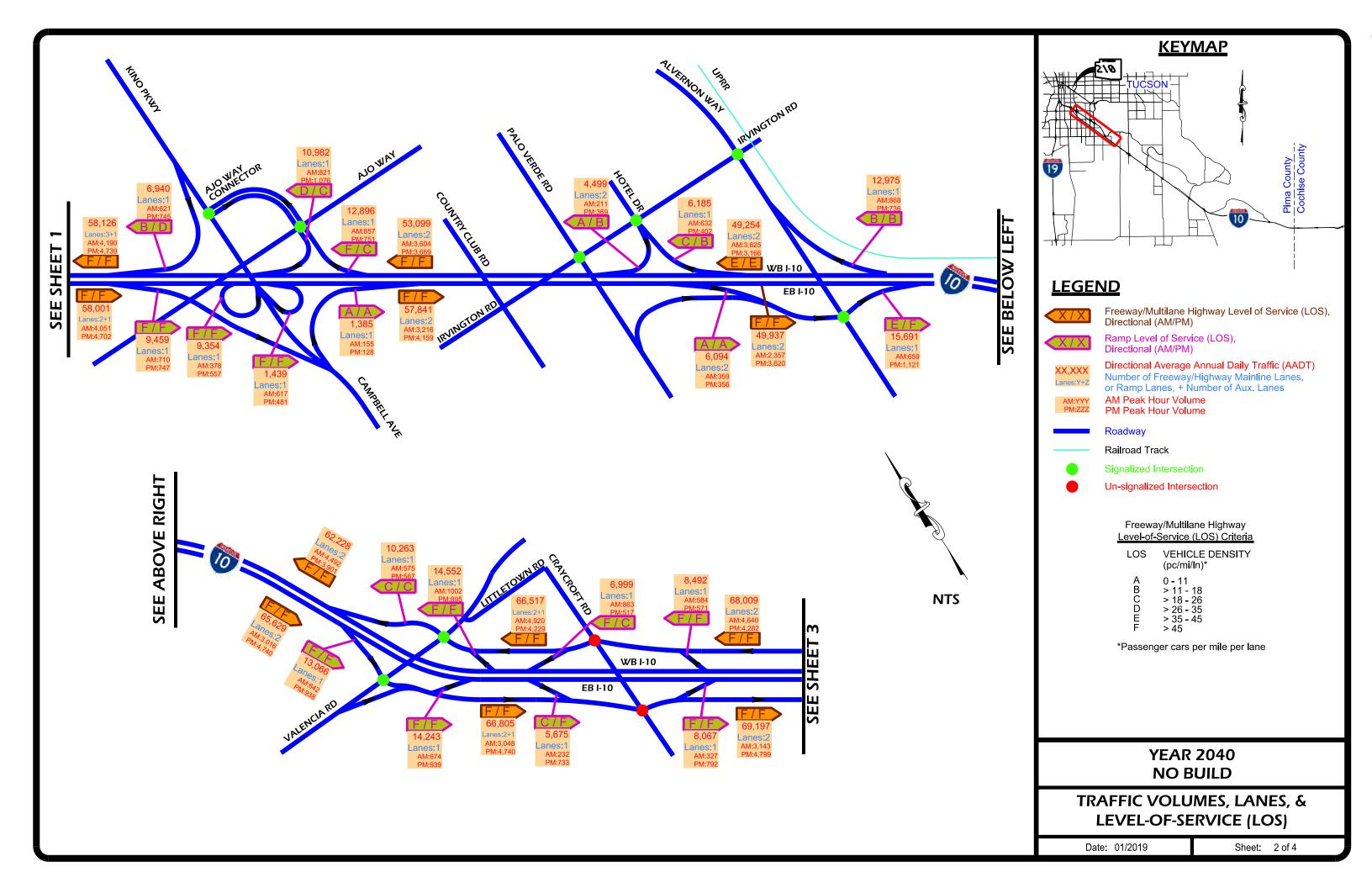
*Passenger cars per mile per lane

YEAR 2010 EXISTING

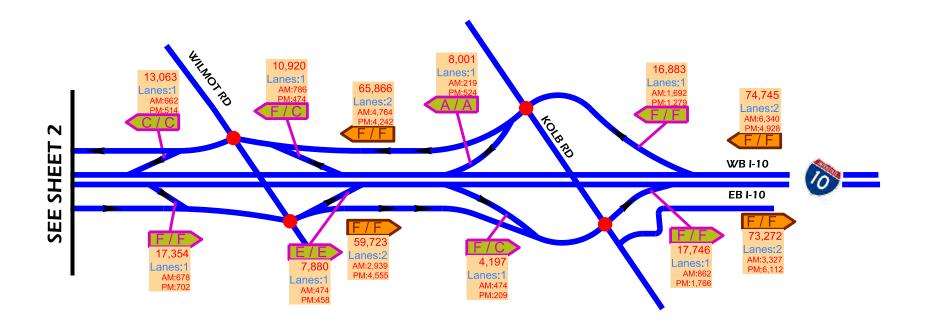
TRAFFIC VOLUMES, LANES, & LEVEL-OF-SERVICE (LOS)

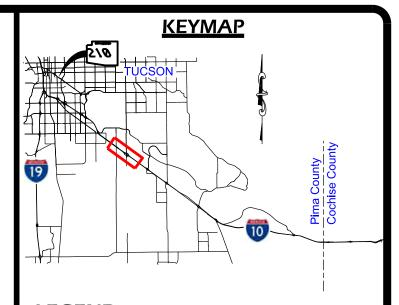
Date: 01/2019 Sheet: 4 of 4













Freeway/Multilane Highway Level of Service (LOS), Directional (AM/PM)



Ramp Level of Service (LOS), Directional (AM/PM)



Directional Average Annual Daily Traffic (AADT) Number of Freeway/Highway Mainline Lanes, or Ramp Lanes, + Number of Aux. Lanes



AM Peak Hour Volume PM Peak Hour Volume



Roadway
Railroad Track



Signalized Intersection



Un-signalized Intersection

Freeway/Multilane Highway Level-of-Service (LOS) Criteria

LOS VEHICLE DENSITY (pc/mi/ln)*

A 0 - 11

B > 11 - 18

C > 18 - 26

D > 26 - 35

E > 35 - 45

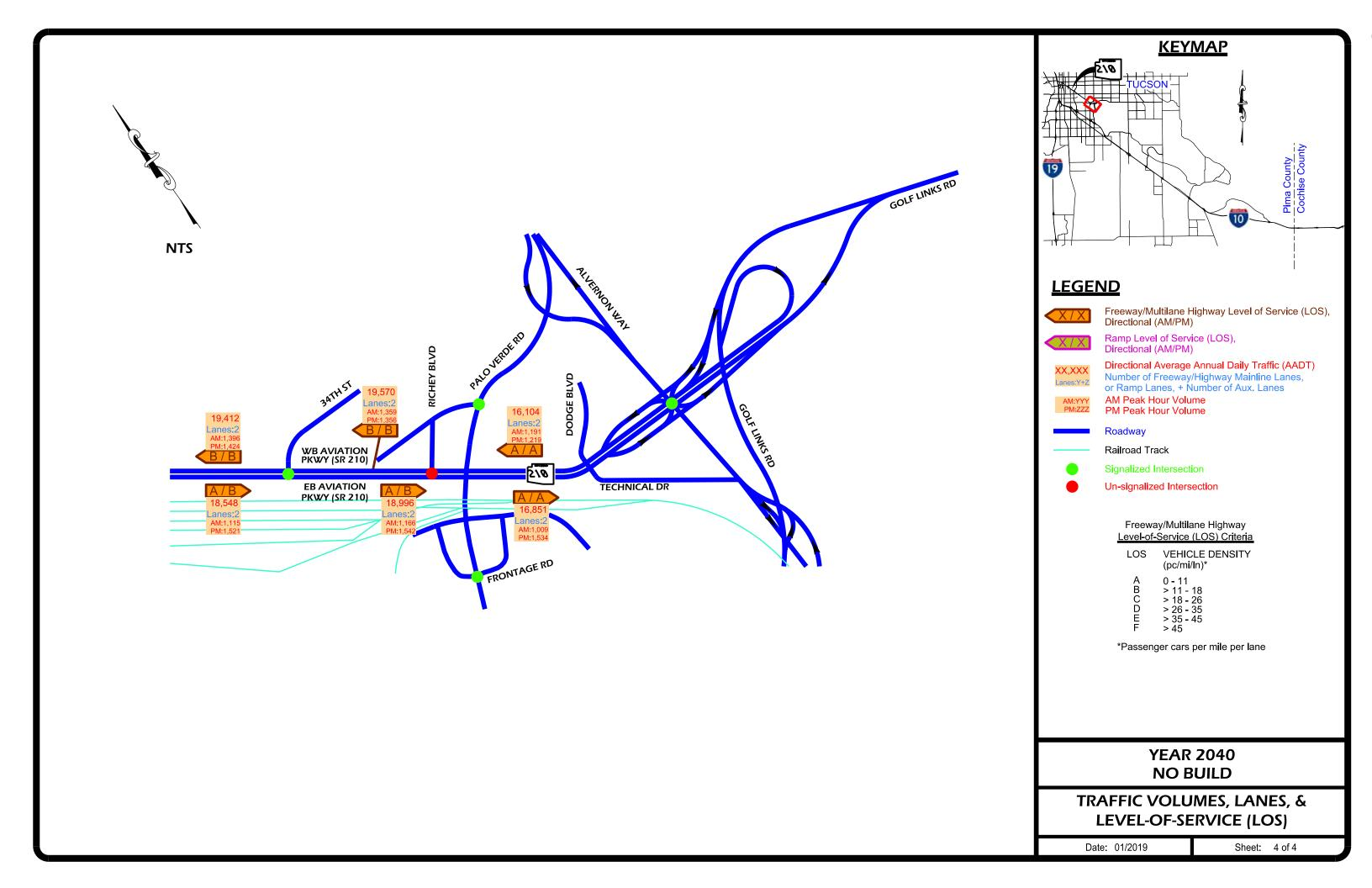
F > 45

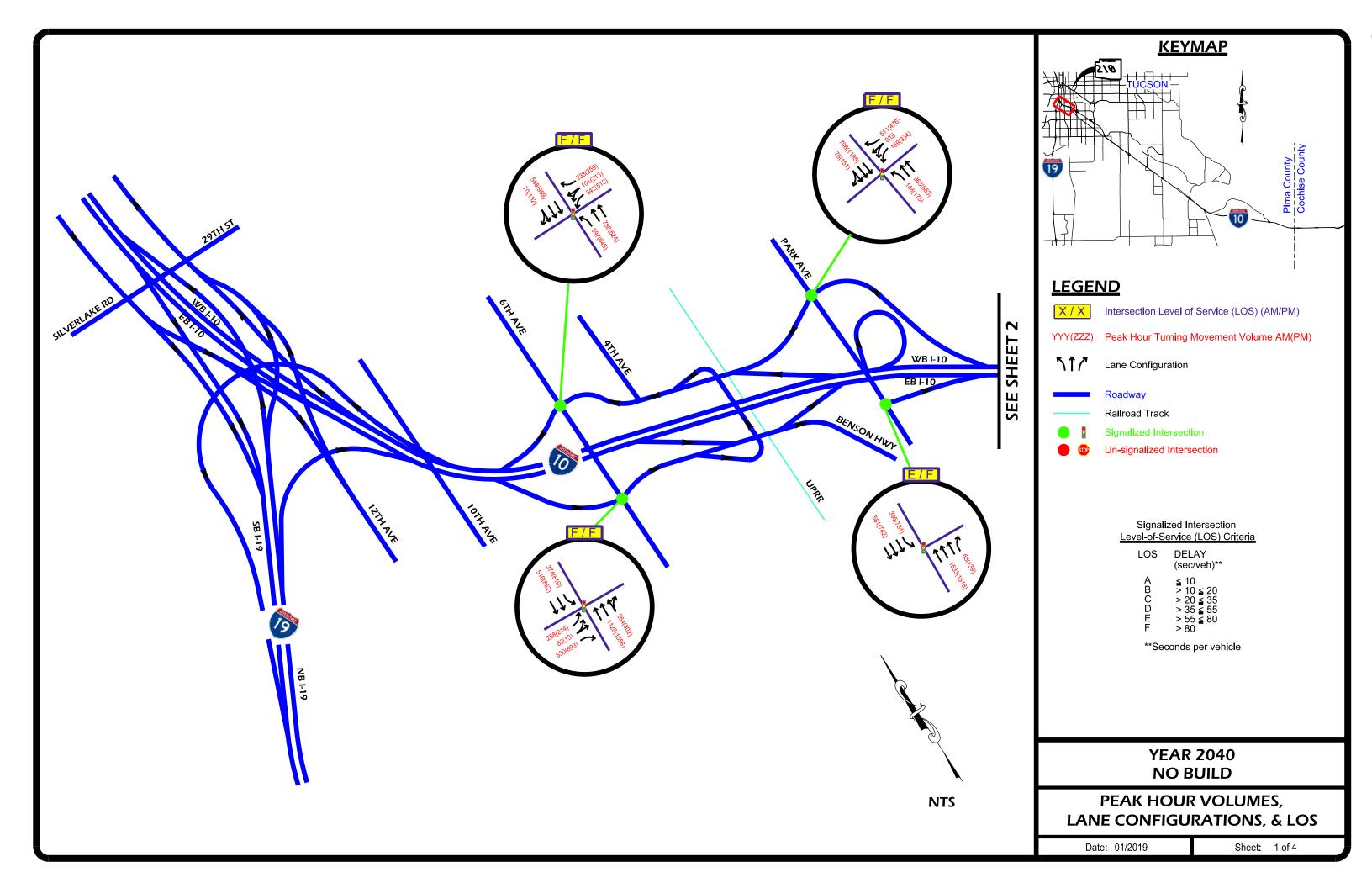
*Passenger cars per mile per lane

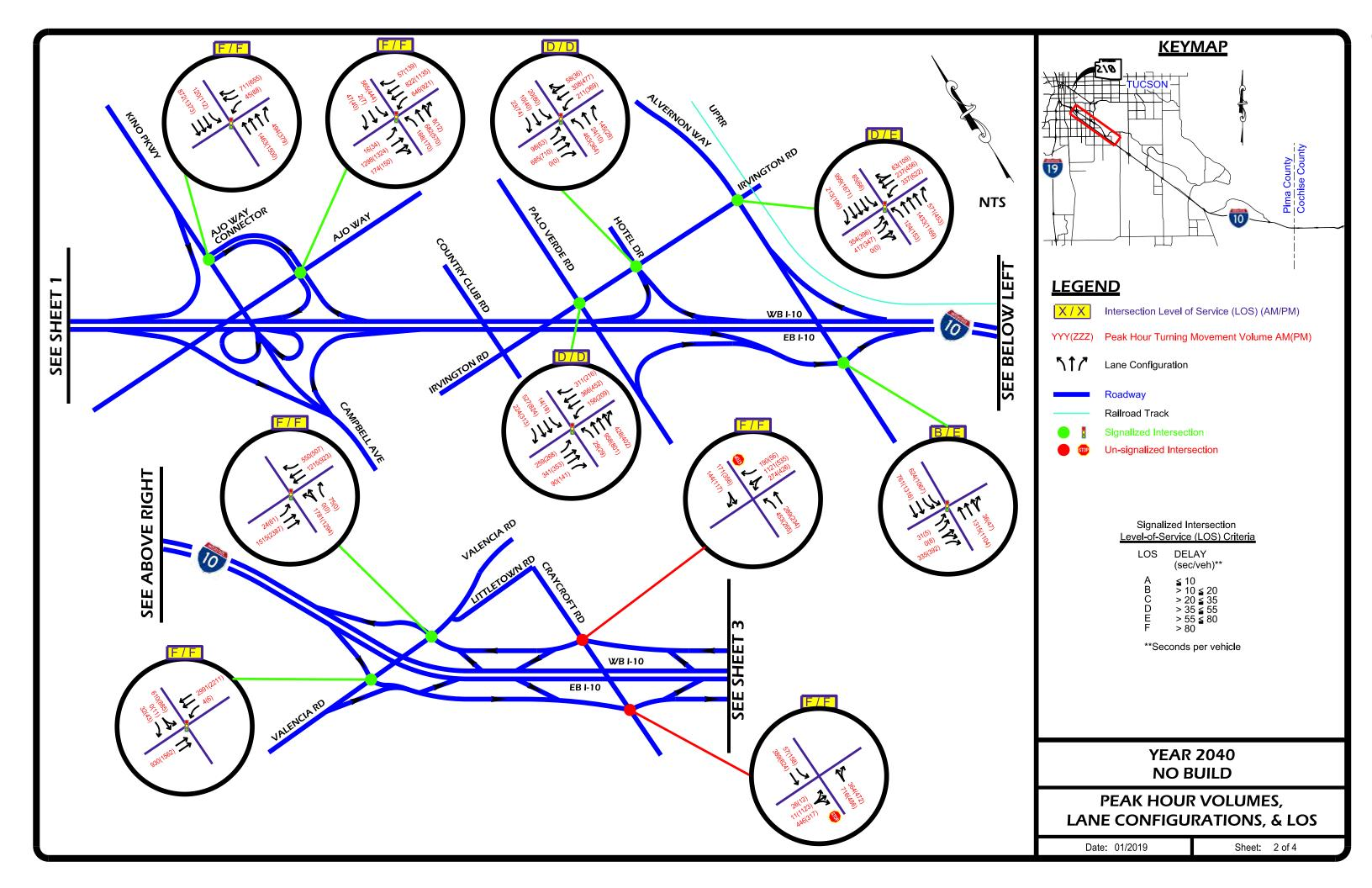
YEAR 2040 NO BUILD

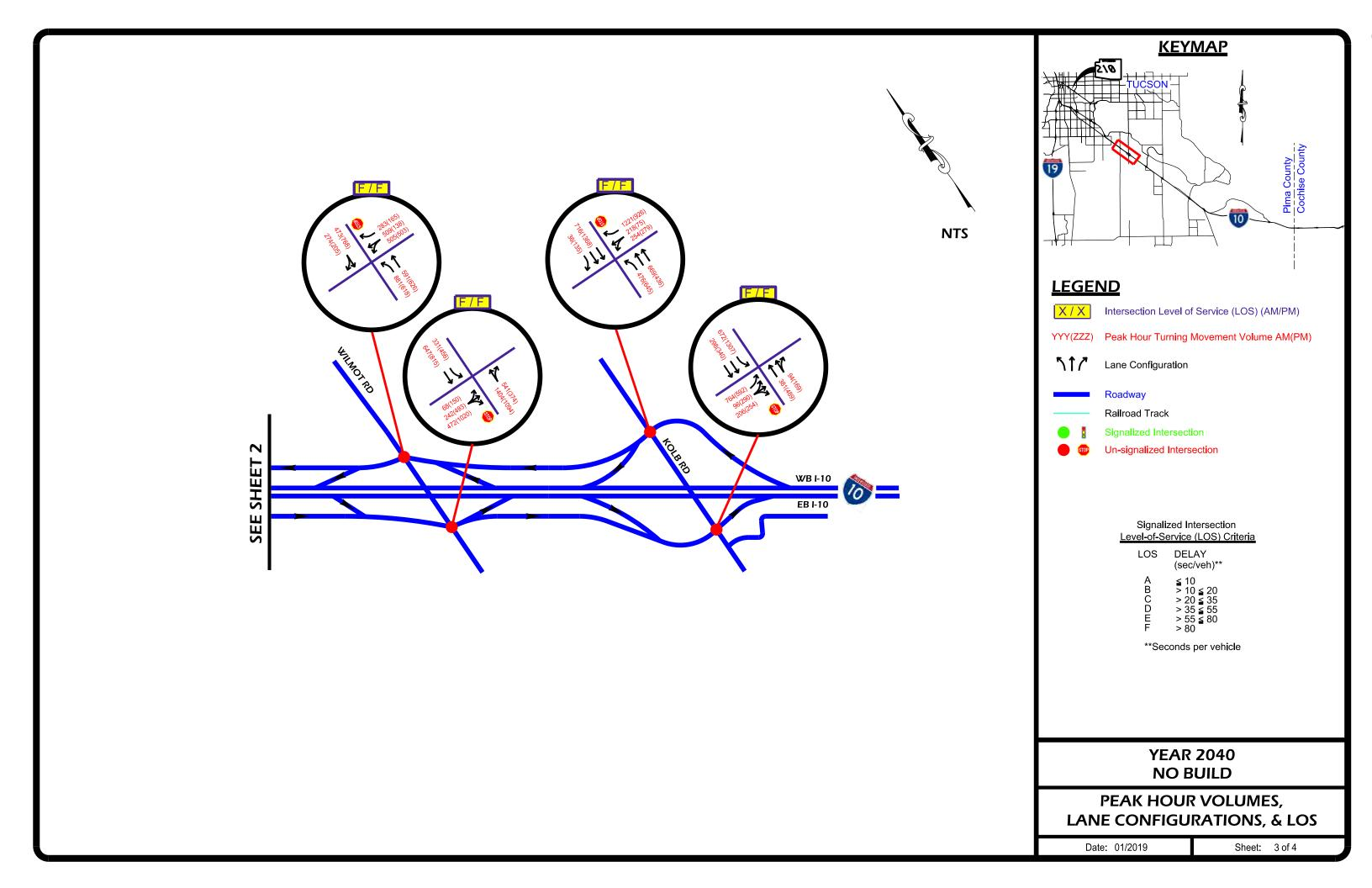
TRAFFIC VOLUMES, LANES, & LEVEL-OF-SERVICE (LOS)

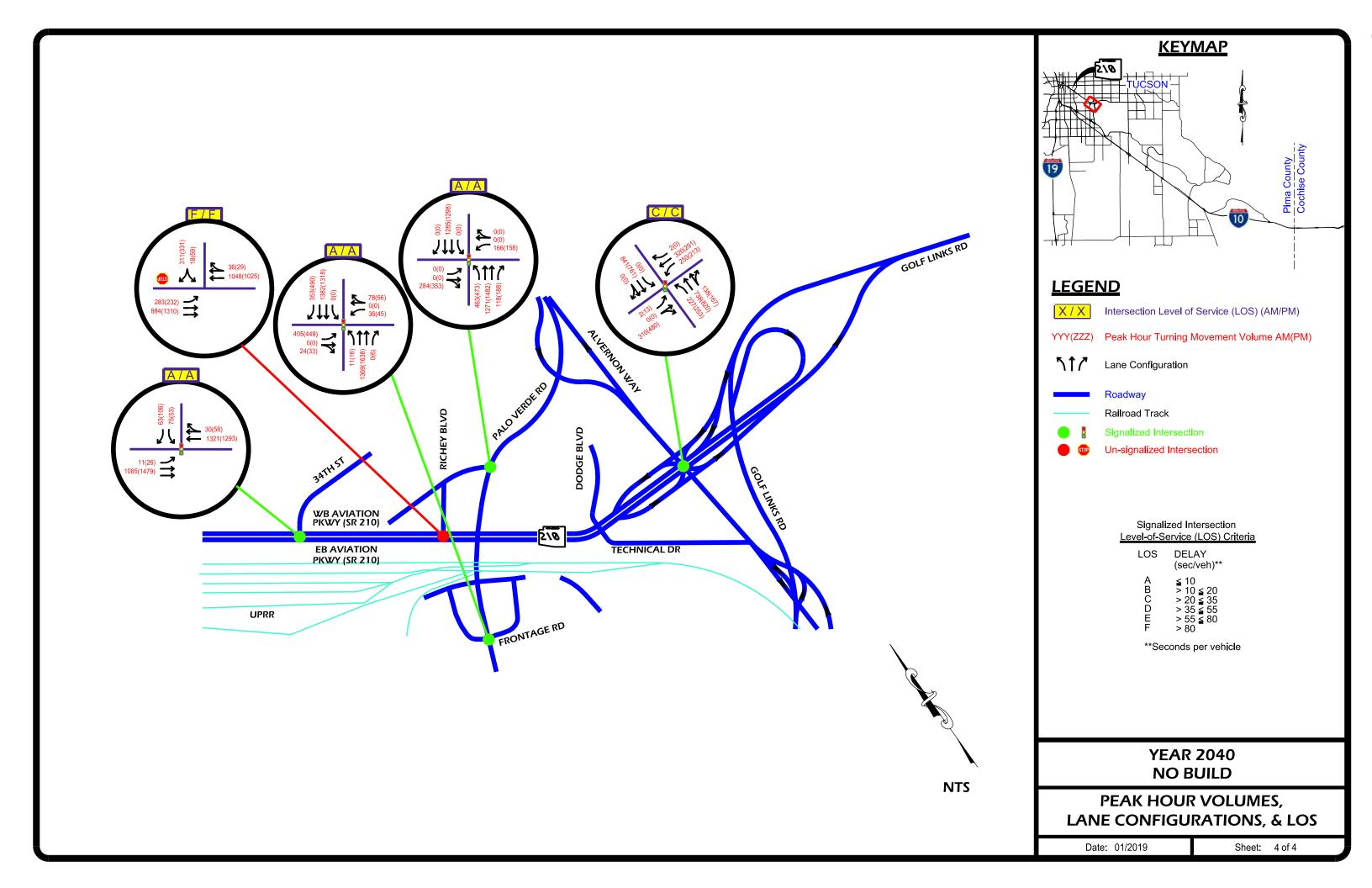
Date: 01/2019 Sheet: 3 of 4

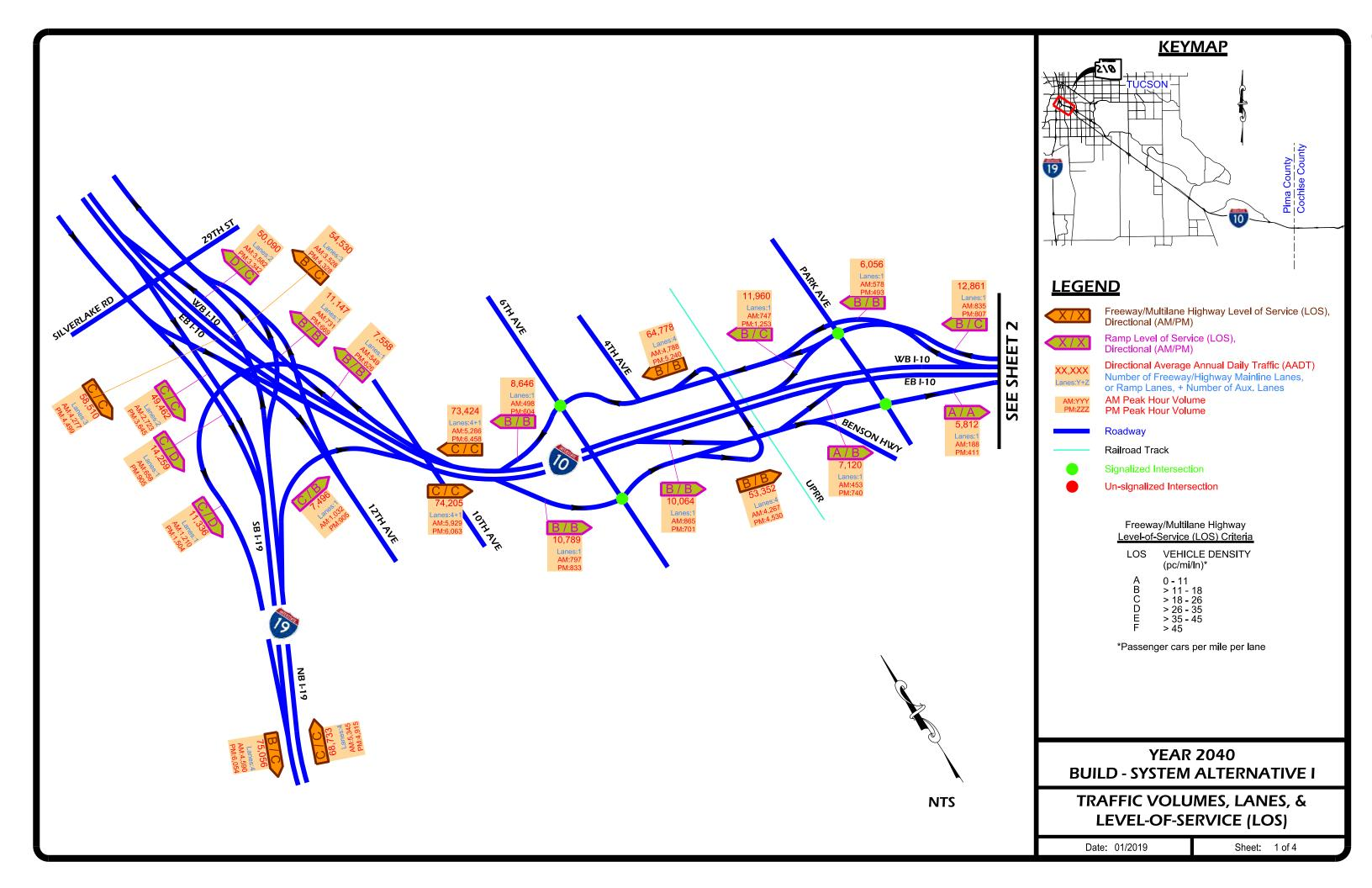


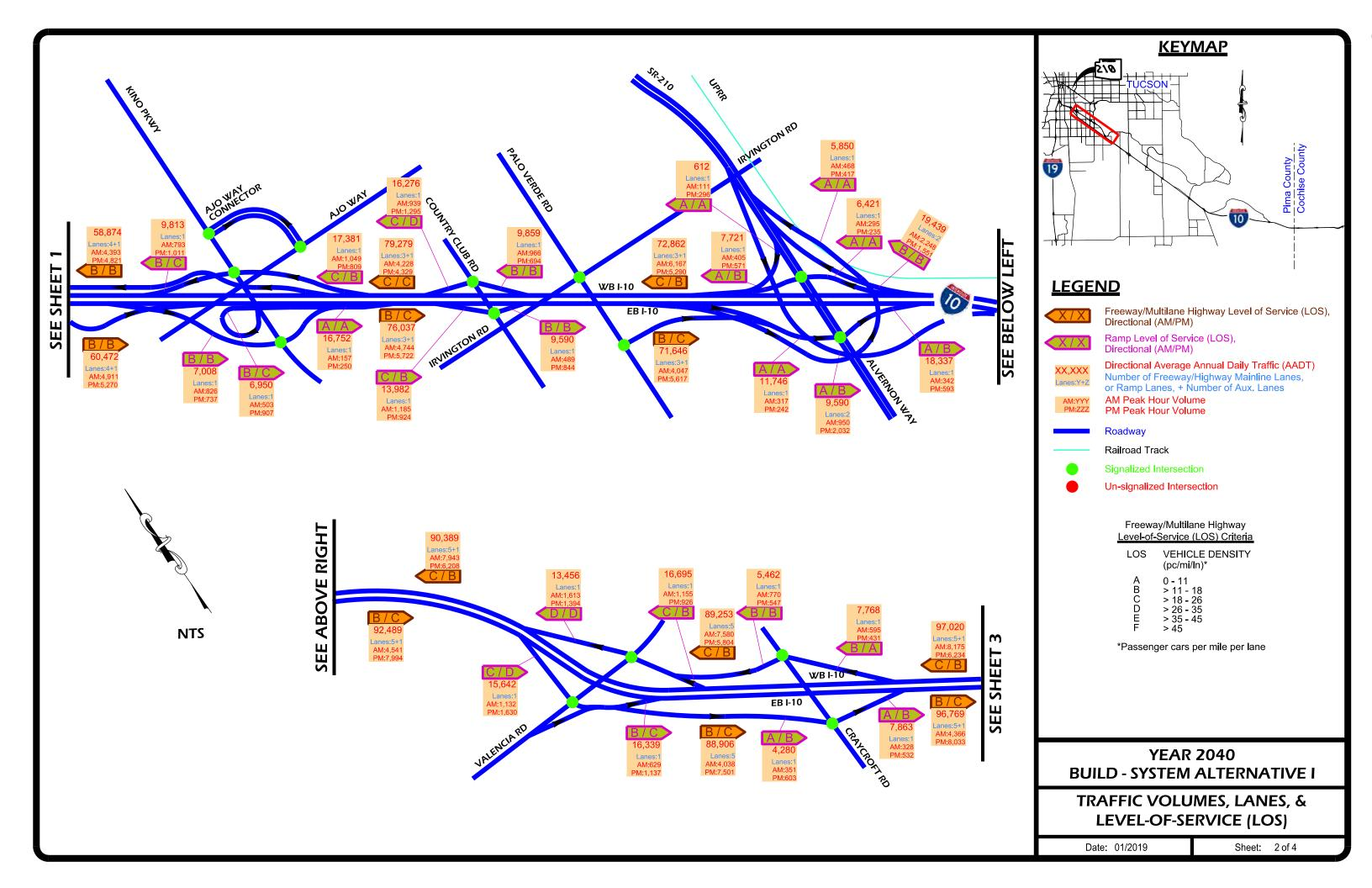


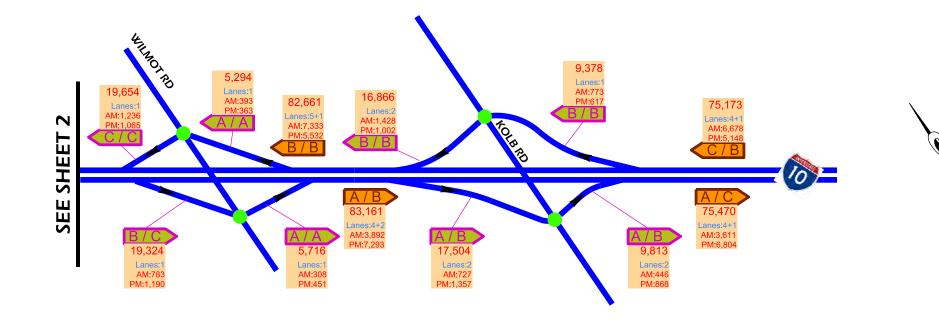


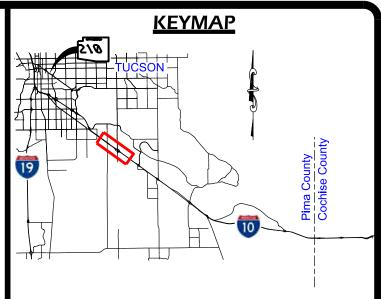














Freeway/Multilane Highway Level of Service (LOS), Directional (AM/PM)



Ramp Level of Service (LOS), Directional (AM/PM)



Directional Average Annual Daily Traffic (AADT) Number of Freeway/Highway Mainline Lanes, or Ramp Lanes, + Number of Aux. Lanes



AM Peak Hour Volume PM Peak Hour Volume



Roadway



Railroad Track



NTS

Un-signalized Intersection

Signalized Intersection

Freeway/Multilane Highway Level-of-Service (LOS) Criteria

LOS VEHICLE DENSITY
(pc/mi/ln)*

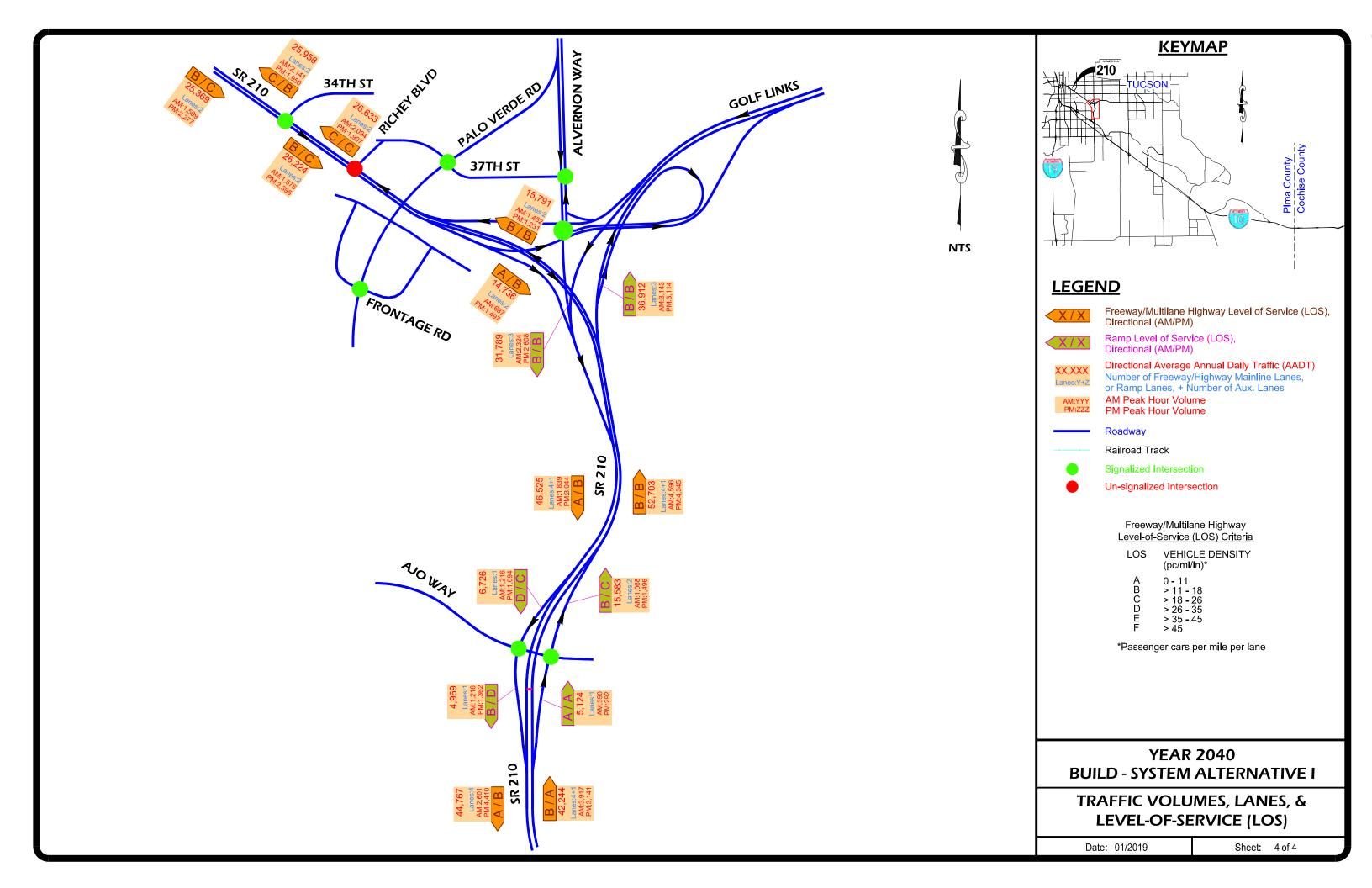
A 0 - 11
B > 11 - 18
C > 18 - 26
D > 26 - 35
E > 35 - 45
F > 45

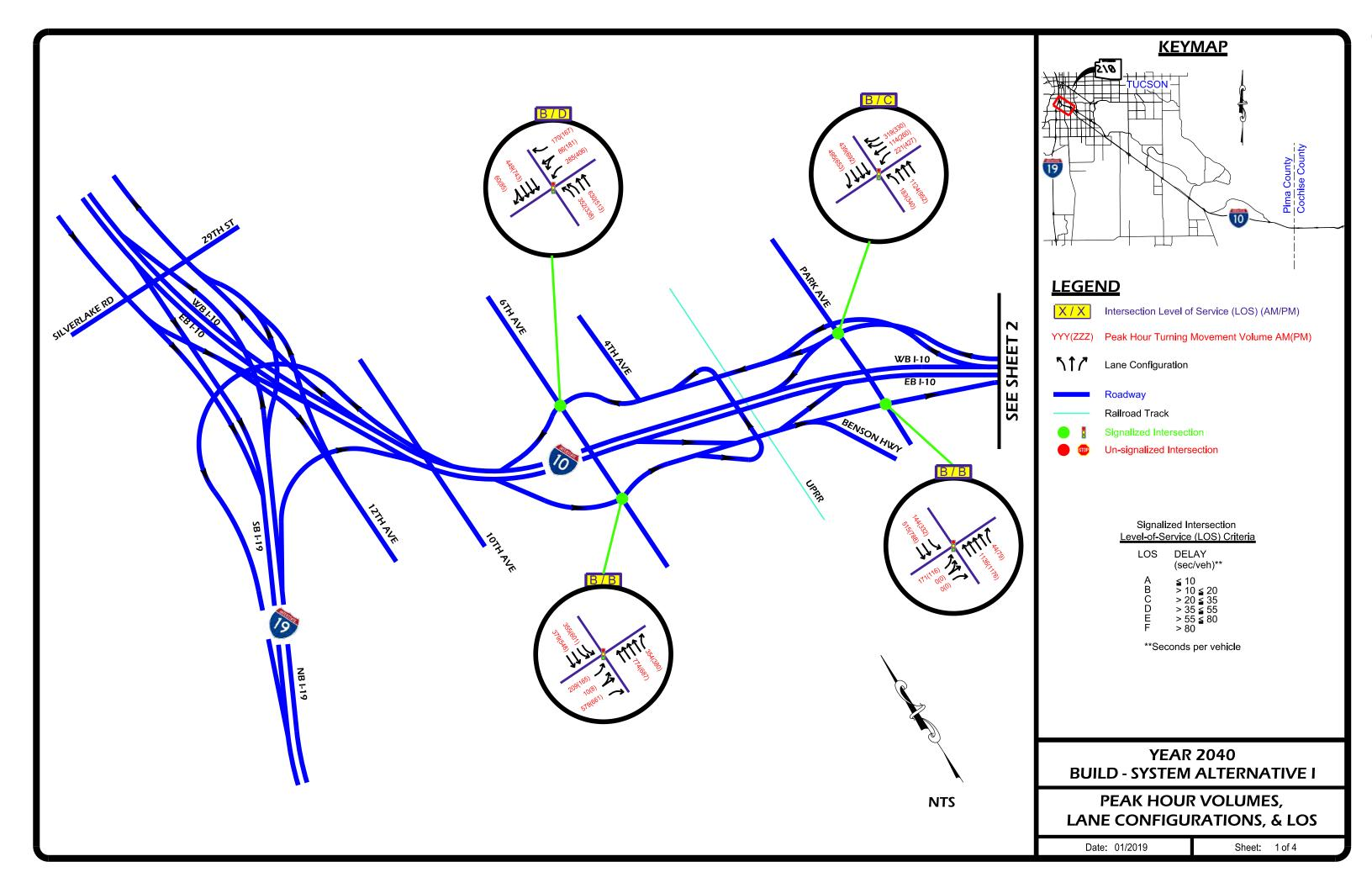
*Passenger cars per mile per lane

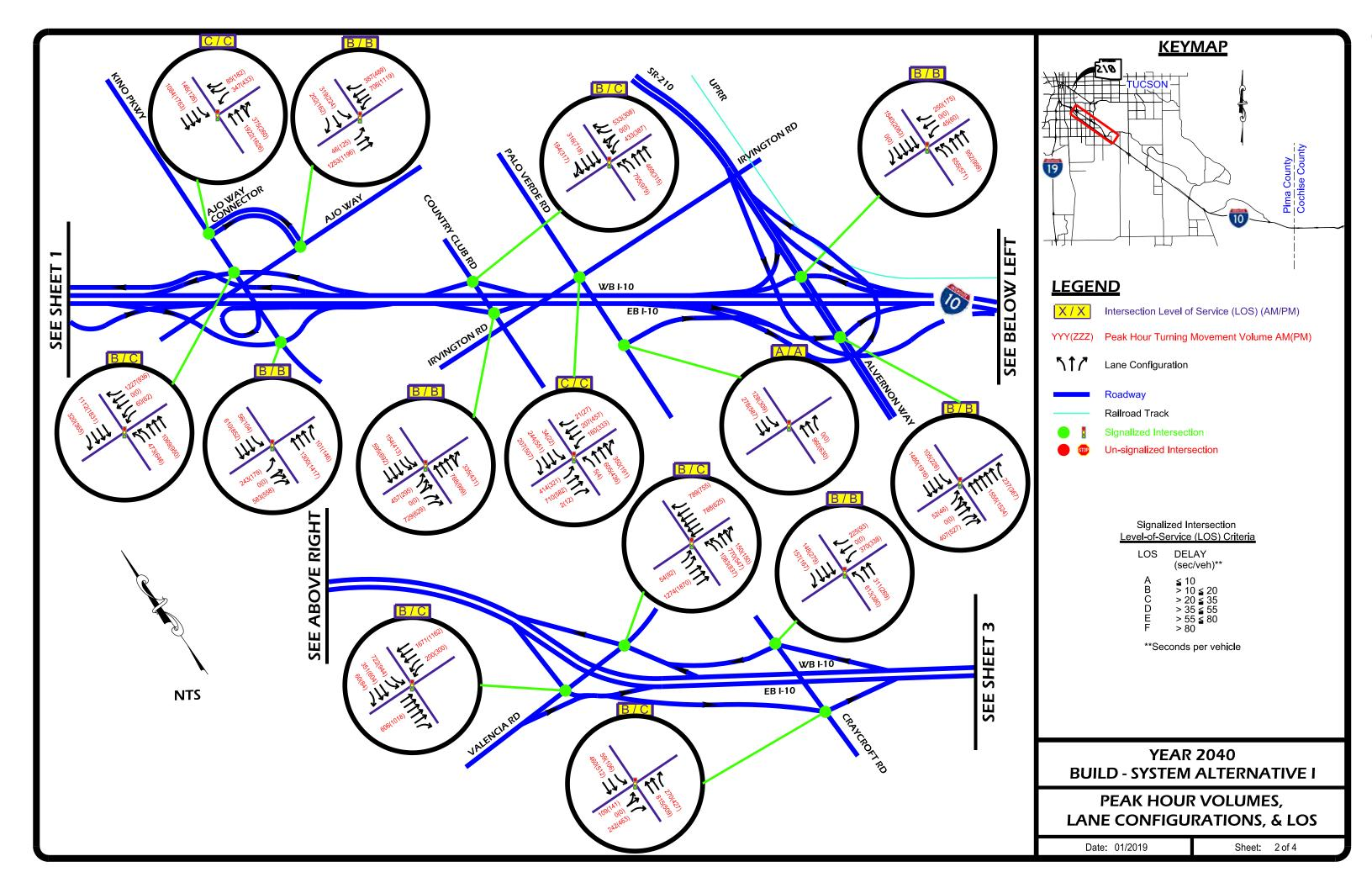
YEAR 2040 BUILD - SYSTEM ALTERNATIVE I

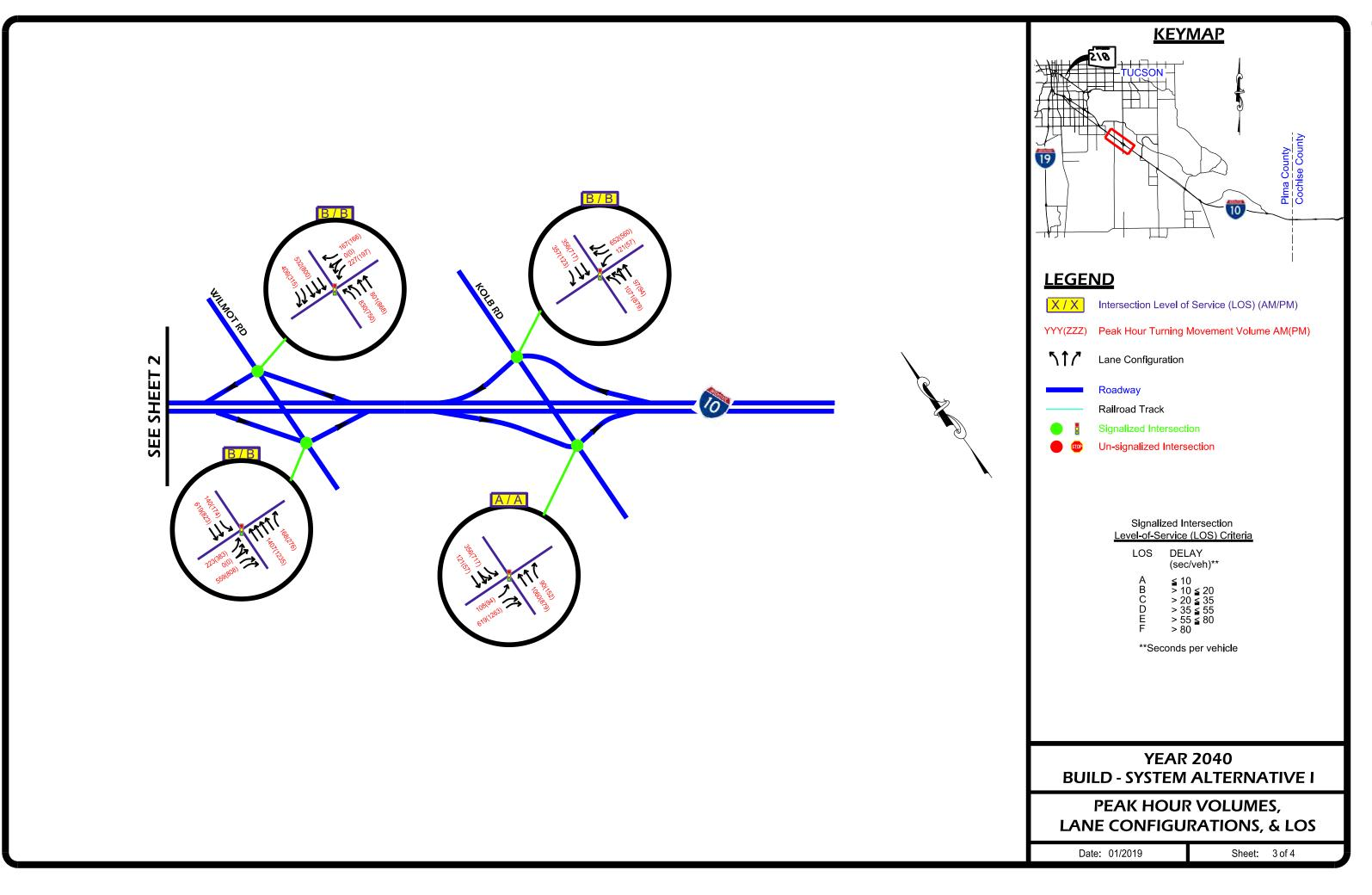
TRAFFIC VOLUMES, LANES, & LEVEL-OF-SERVICE (LOS)

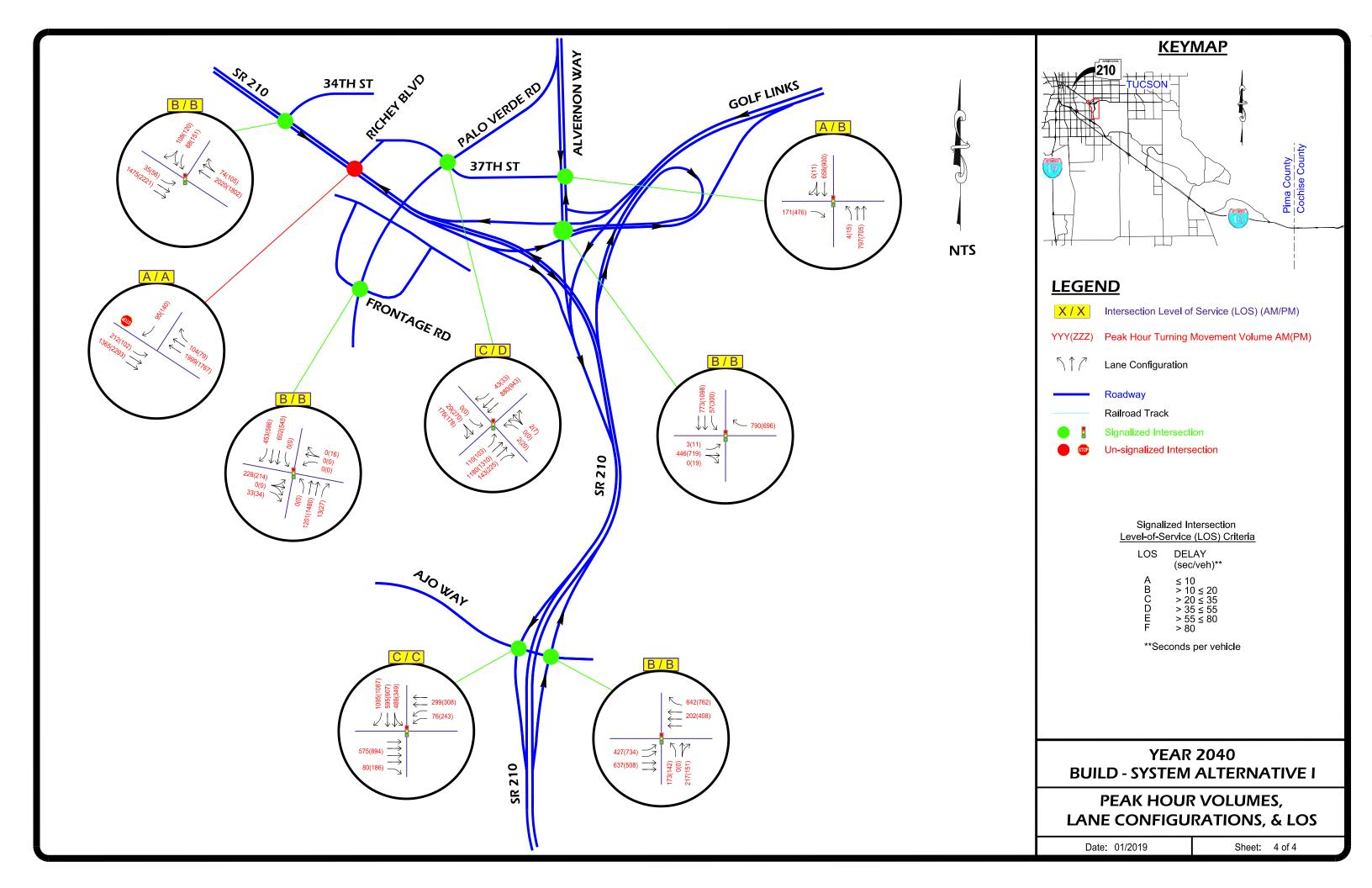
Date: 01/2019 Sheet: 3 of 4

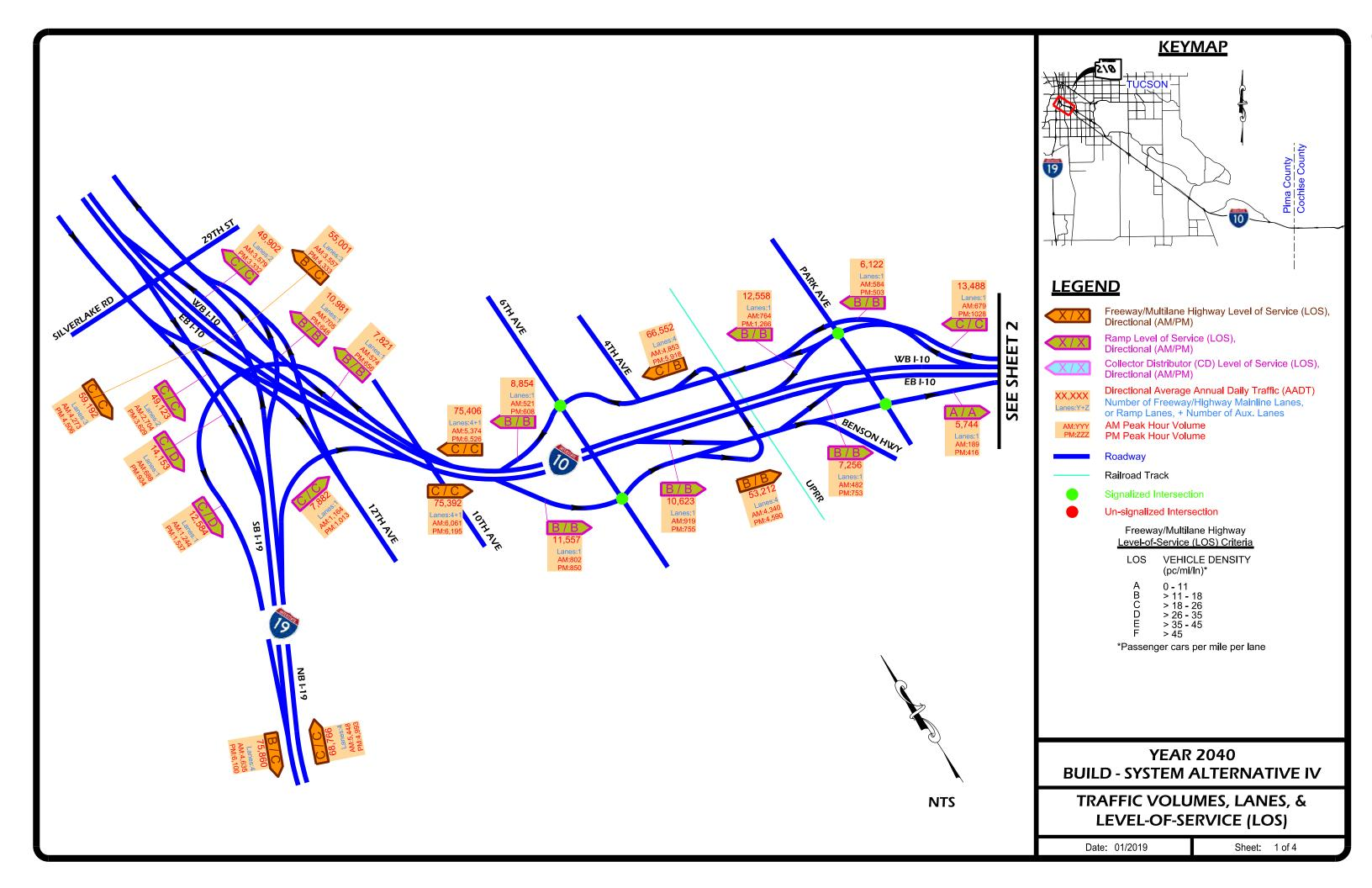


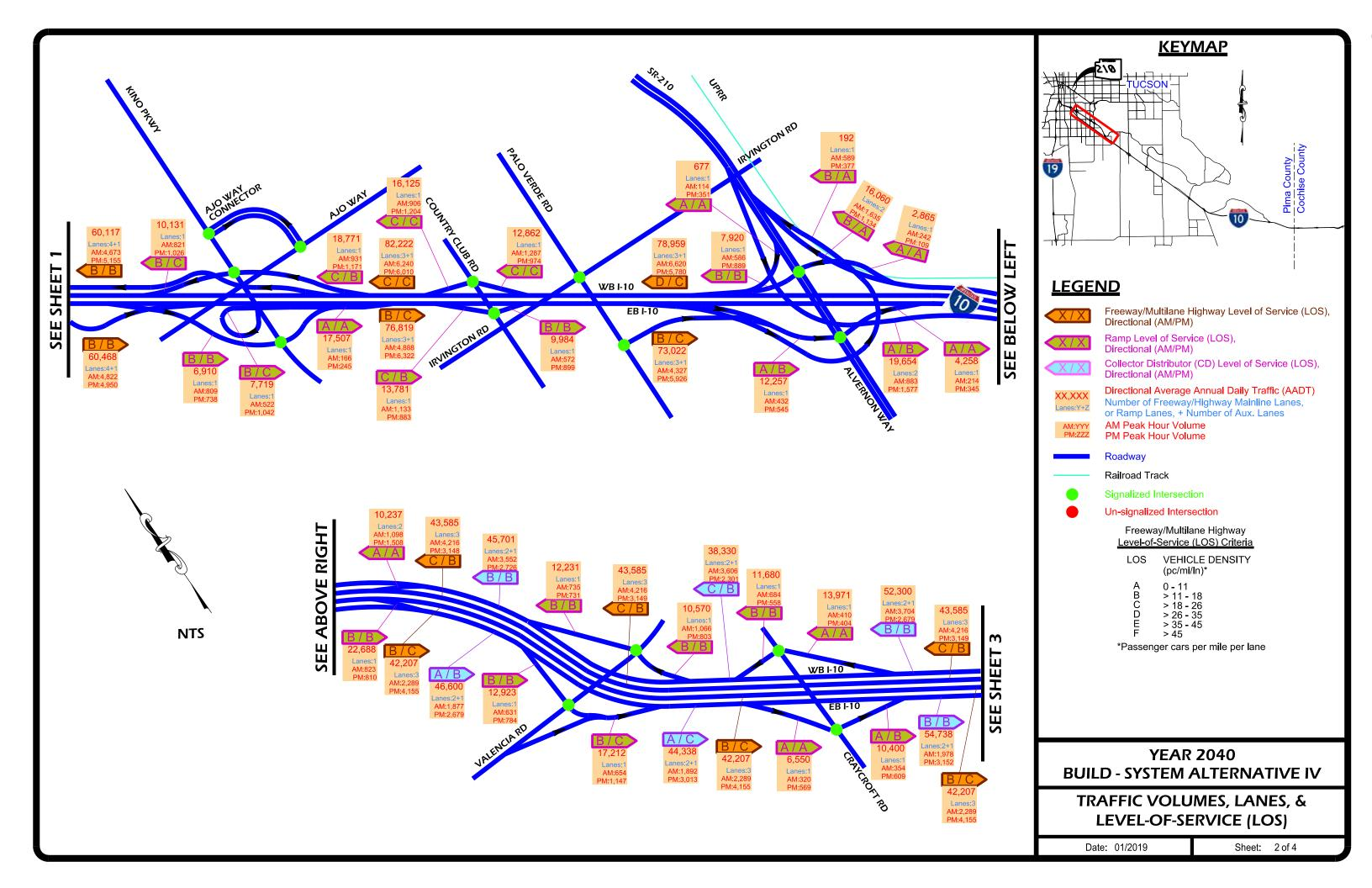


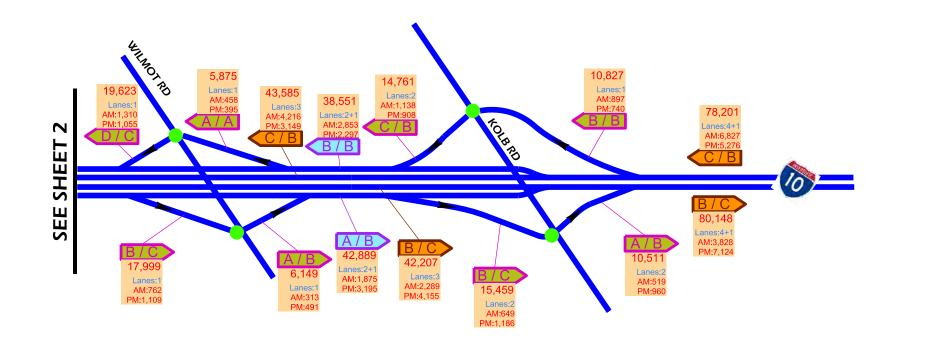


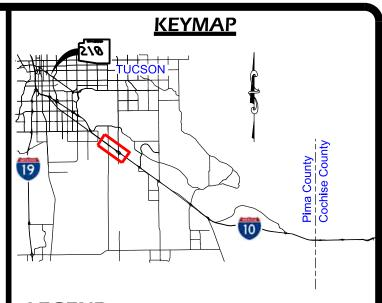














Freeway/Multilane Highway Level of Service (LOS), Directional (AM/PM)



Ramp Level of Service (LOS), Directional (AM/PM)



Collector Distributor (CD) Level of Service (LOS), Directional (AM/PM)



Directional Average Annual Daily Traffic (AADT) Number of Freeway/Highway Mainline Lanes, or Ramp Lanes, + Number of Aux. Lanes





Roadway

Railroad Track



Signalized Intersection

Un-signalized Intersection

Freeway/Multilane Highway Level-of-Service (LOS) Criteria

LOS VEHICLE DENSITY
(pc/mi/ln)*

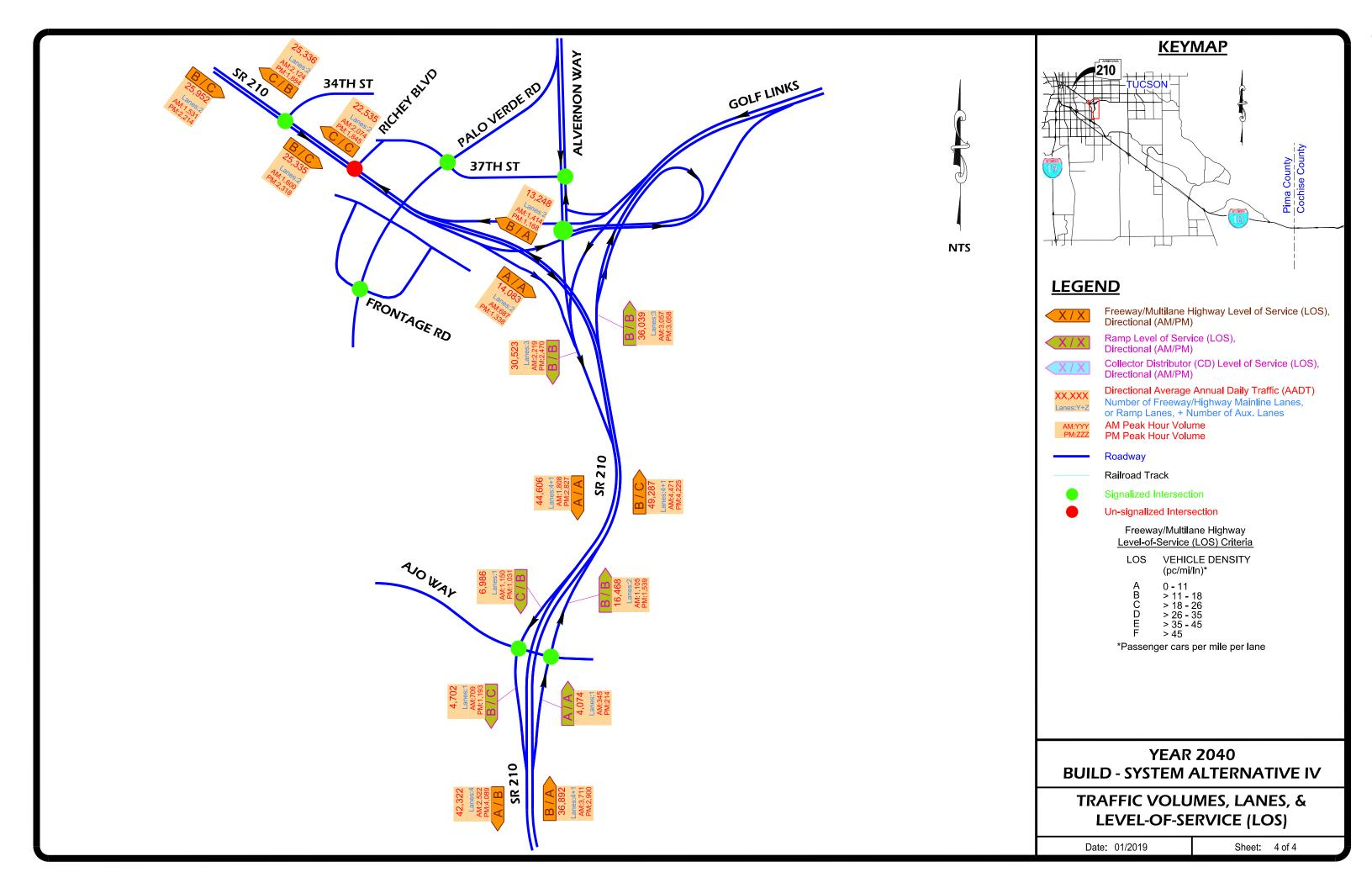
A 0 - 11
B > 11 - 18
C > 18 - 26
D > 26 - 35
E > 35 - 45
F > 45

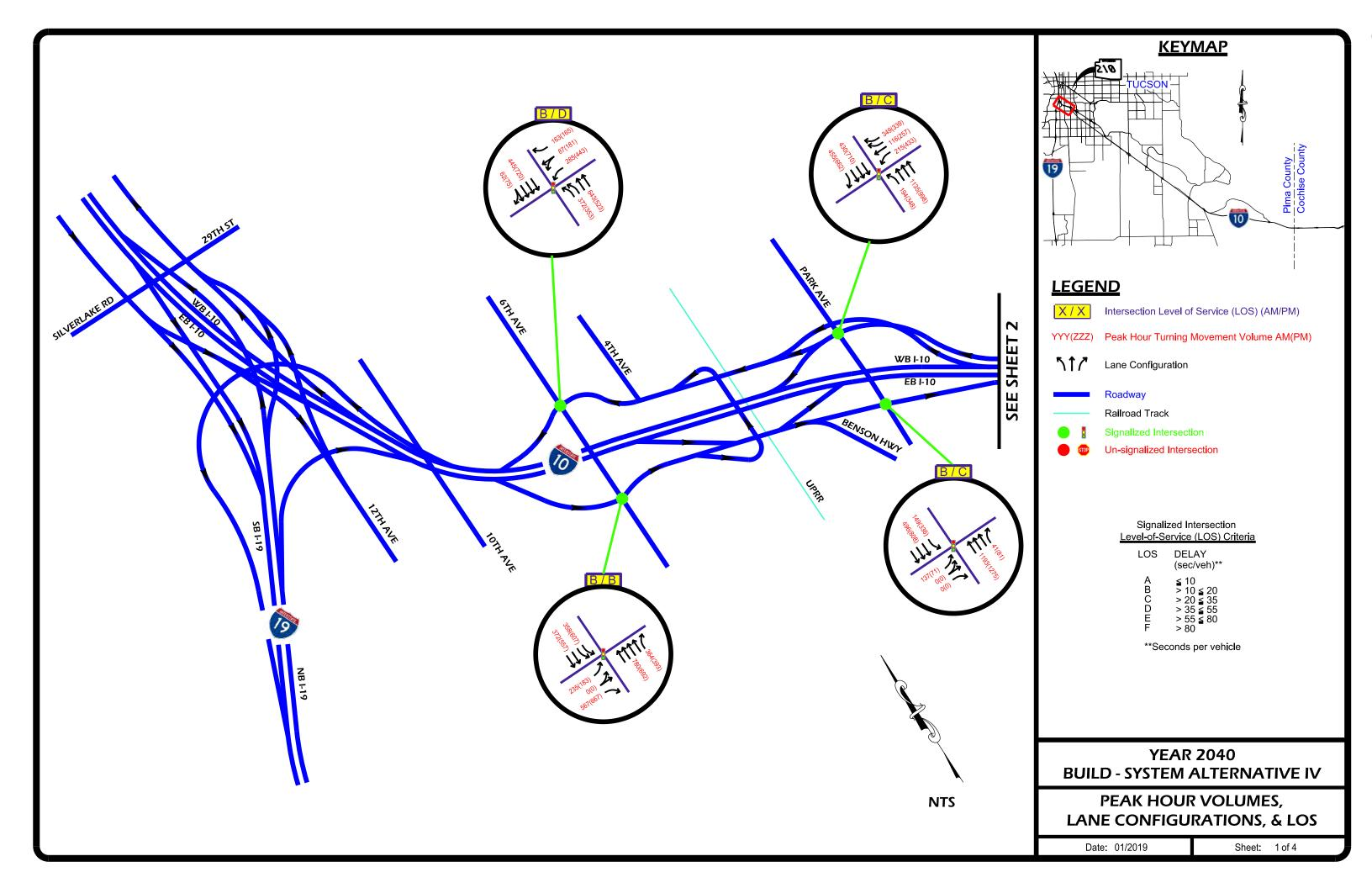
*Passenger cars per mile per lane

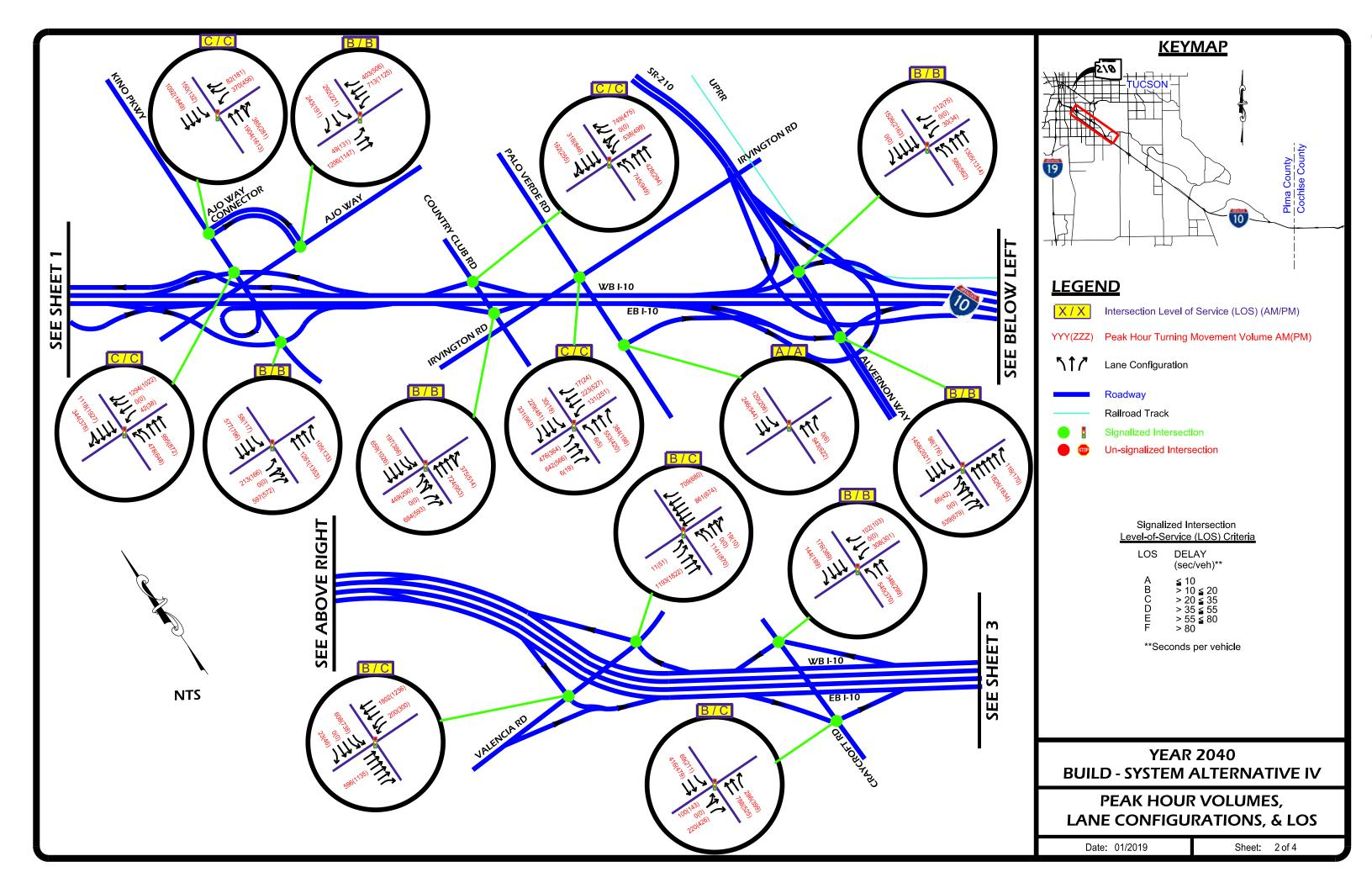
YEAR 2040 BUILD - SYSTEM ALTERNATIVE IV

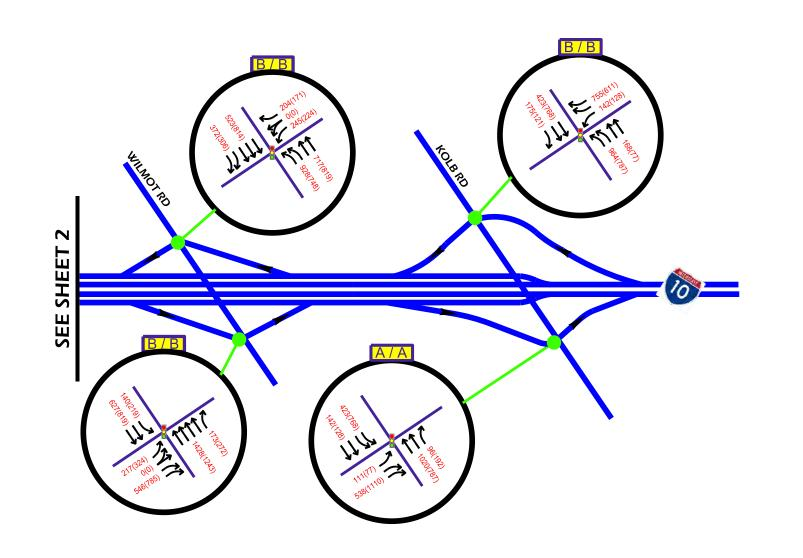
TRAFFIC VOLUMES, LANES, & LEVEL-OF-SERVICE (LOS)

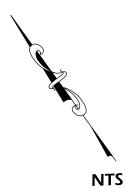
Date: 01/2019 Sheet: 3 of 4

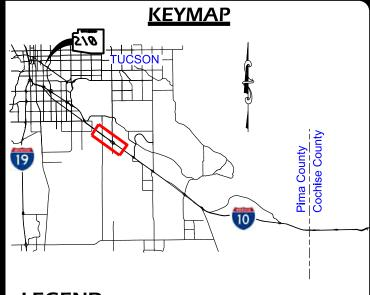












Intersection Level of Service (LOS) (AM/PM)

YYY(ZZZ) Peak Hour Turning Movement Volume AM(PM)



Lane Configuration



Roadway



Railroad Track



Signalized Intersection Un-signalized Intersection

Signalized Intersection Level-of-Service (LOS) Criteria

LOS DELAY (sec/veh)**

**Seconds per vehicle

YEAR 2040 BUILD - SYSTEM ALTERNATIVE IV

PEAK HOUR VOLUMES, LANE CONFIGURATIONS, & LOS

Date: 01/2019

Sheet: 3 of 4

