

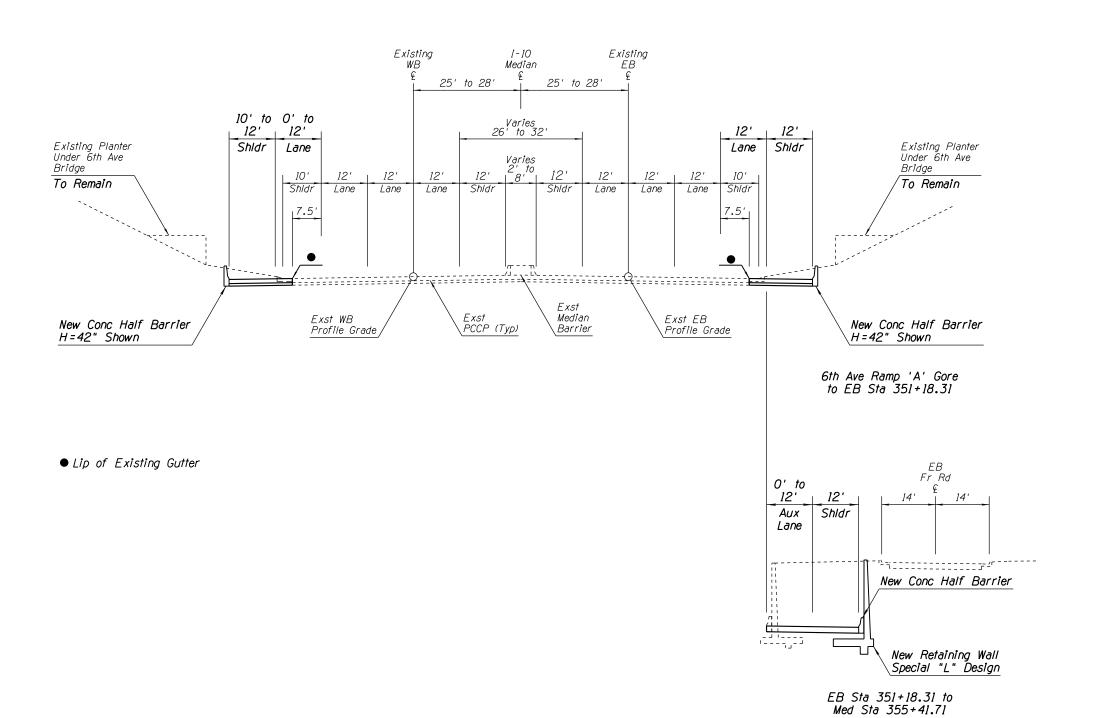
APPENDIX D SYSTEM ALTERNATIVE I TYPICAL SECTIONS

(RECOMMENDED ALTERNATIVE)



THIS PAGE INTENTIONALLY LEFT BLANK

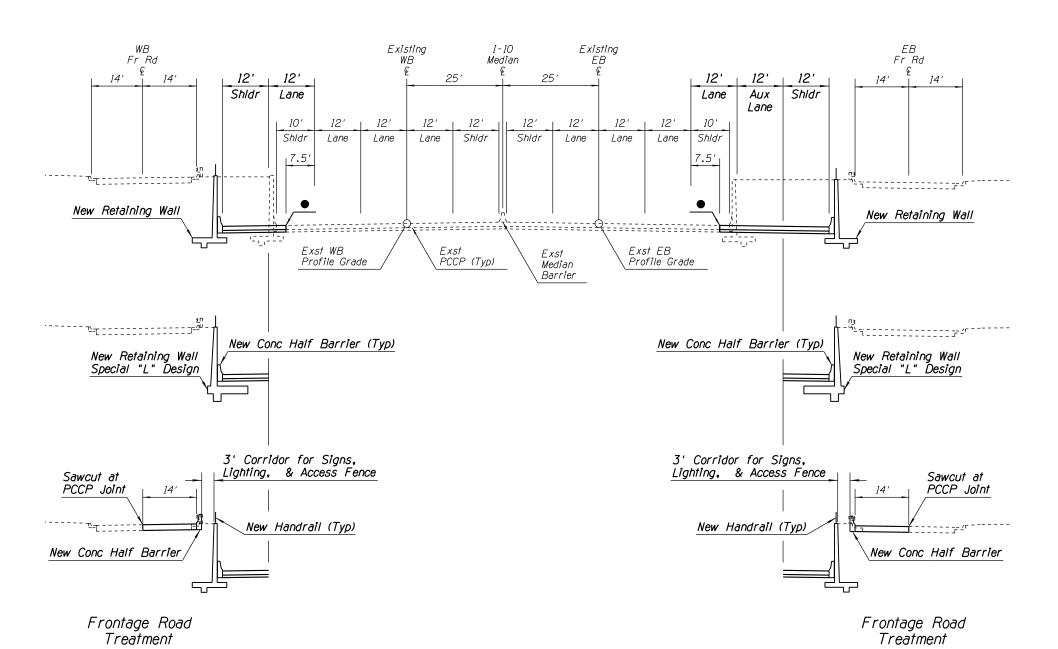
| F.H.W.A. REGION | STATE | PROJECT NO. | SHEET NO. | TOTAL SHEETS | RECORD DRAWING |
|--------------------|-------|-------------|--------------|-----------------|----------------|
| 9 ARIZ. | | 010-E(210)S | 1 | 44 | |
| | | 010 PM 260 | | | |



I-10 Depressed Mainline Outside Widening Between 6th Ave Ramp 'A' Gore and Median Sta 355+41.71

| | | | | — — . | | • – | |
|---------------------------------------|-------------|-----------|---|-------------------------|----|------------------------------|--|
| | NAME | DATE | ARIZONA DEPA | RTMENT OF TRANSPORTATIO | N | | |
| DESIGN | MKO/JBC | 10-17 INF | INFRASTUCTURE DELIVERY & OPERATIONS DIVISION | | | | |
| DRAWN | SR/JLM | 10-17 | -17 ROADWAY DESIGN SERVICES PRELIM | PRELIMINARY | | | |
| CHECKED | PNB | 12-17 | | NOT FOR | | | |
| JACOBS' | | | DESIGN SHEET I-10 SYSTEM ALT I TYPICAL SECTIONS | | | CONSTRUCTION OR RECORDING | |
| ROUTE | LOCATION [- | 10 - JO | CT. I-19 T | O KOLB ROAD | | | |
| I-10 SR 210 - GOLF LINKS ROAD TO I-10 | | | | | | SHEET TYP-01 | |
| TRACS N | O. H7825 OI | L | 010-E(210)S | | OF | | |

| F.H.W.A. REGION | STATE | | | TOTAL SHEETS | RECORD DRAWING |
|--------------------|-------|-------------|---|-----------------|----------------|
| 9 | ARIZ. | 010-E(210)S | 2 | 44 | |
| | | 010 PM 260 | | | |

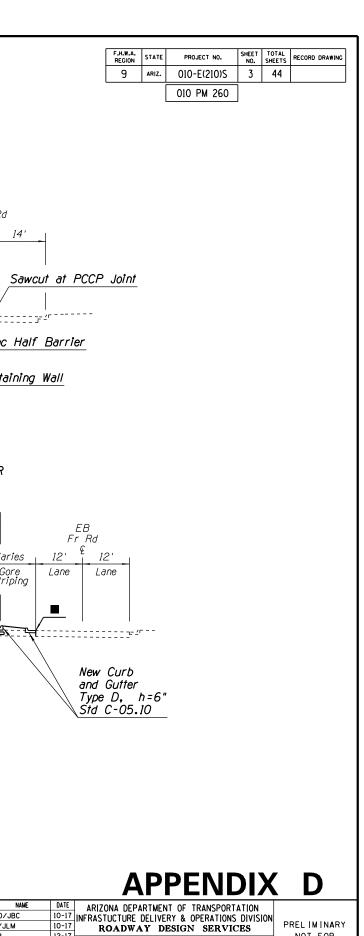


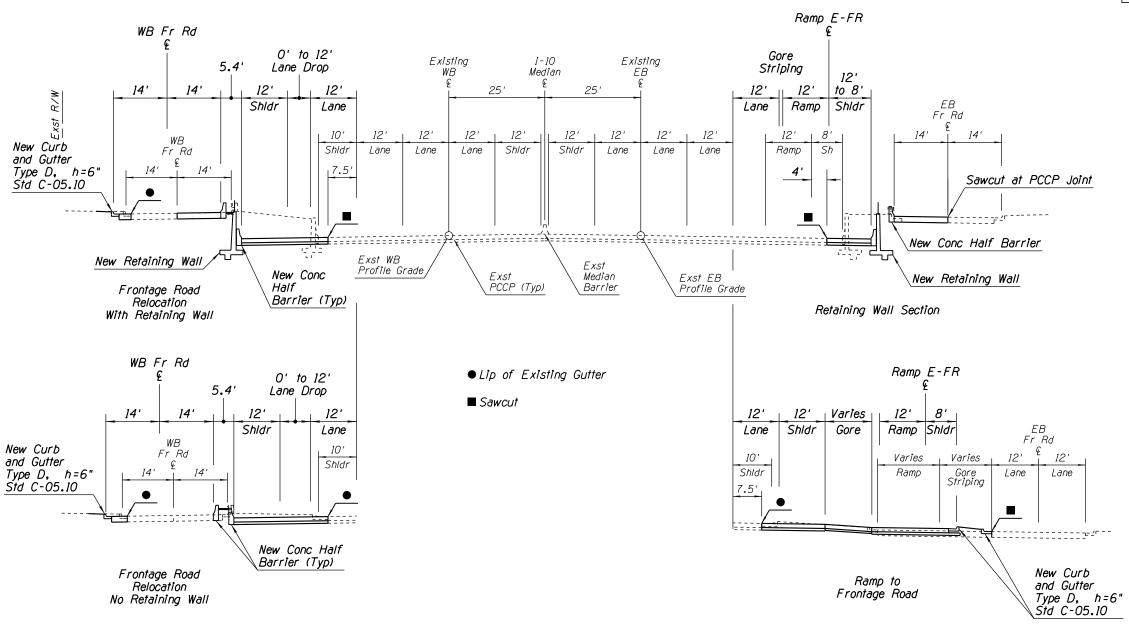
● Lip of Existing Gutter

TYPICAL SECTION

I-10 Depressed Mainline Outside Widening Sta 355+41.71 to 4th Avenue

| DESIGN DRAWN CHECKED | NAME MKO/JBC SR/JLM PNB COBS | 10-17 | ARIZONA DEPARTMENT OF TRANSPORTATION INFRASTUCTURE DELIVERY & OPERATIONS DIVISION ROADWAY DESIGN SERVICES DESIGN SHEET I-10 SYSTEM ALT I TYPICAL SECTIONS | | PRELIMINARY NOT FOR CONSTRUCTION OR RECORDING |
|----------------------|------------------------------|--------------|--|-------------|---|
| ROUTE | | | | O KOLB ROAD | |
| 1-10 | SR | SHEET TYP-02 | | | |
| TRACS N | O. H7825 OI | L | | 010-E(210)S | OF |





I - 10 Depressed Mainline 4th Avenue to Crossover Ramps Outside Widening WB Frontage Road Relocation

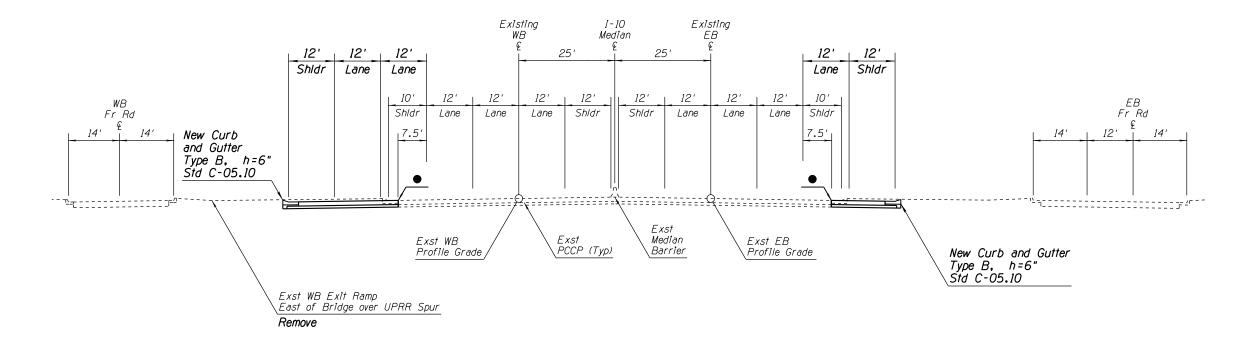
JACOBS TYPICAL SECTIONS

TRACS NO. H7825 OIL

I-10 - JCT. I-19 TO KOLB ROAD SR 210 - GOLF LINKS ROAD TO I-10

SHEET TYP-03 010-E(210)S OF_

| F.H.W.A. REGION | STATE | PROJECT NO. | SHEET NO. | TOTAL SHEETS | RECORD DRAWING |
|--------------------|-------|-------------|--------------|-----------------|----------------|
| 9 ARIZ. | | 010-E(210)S | 4 | 44 | |
| | | 010 PM 260 | | | |

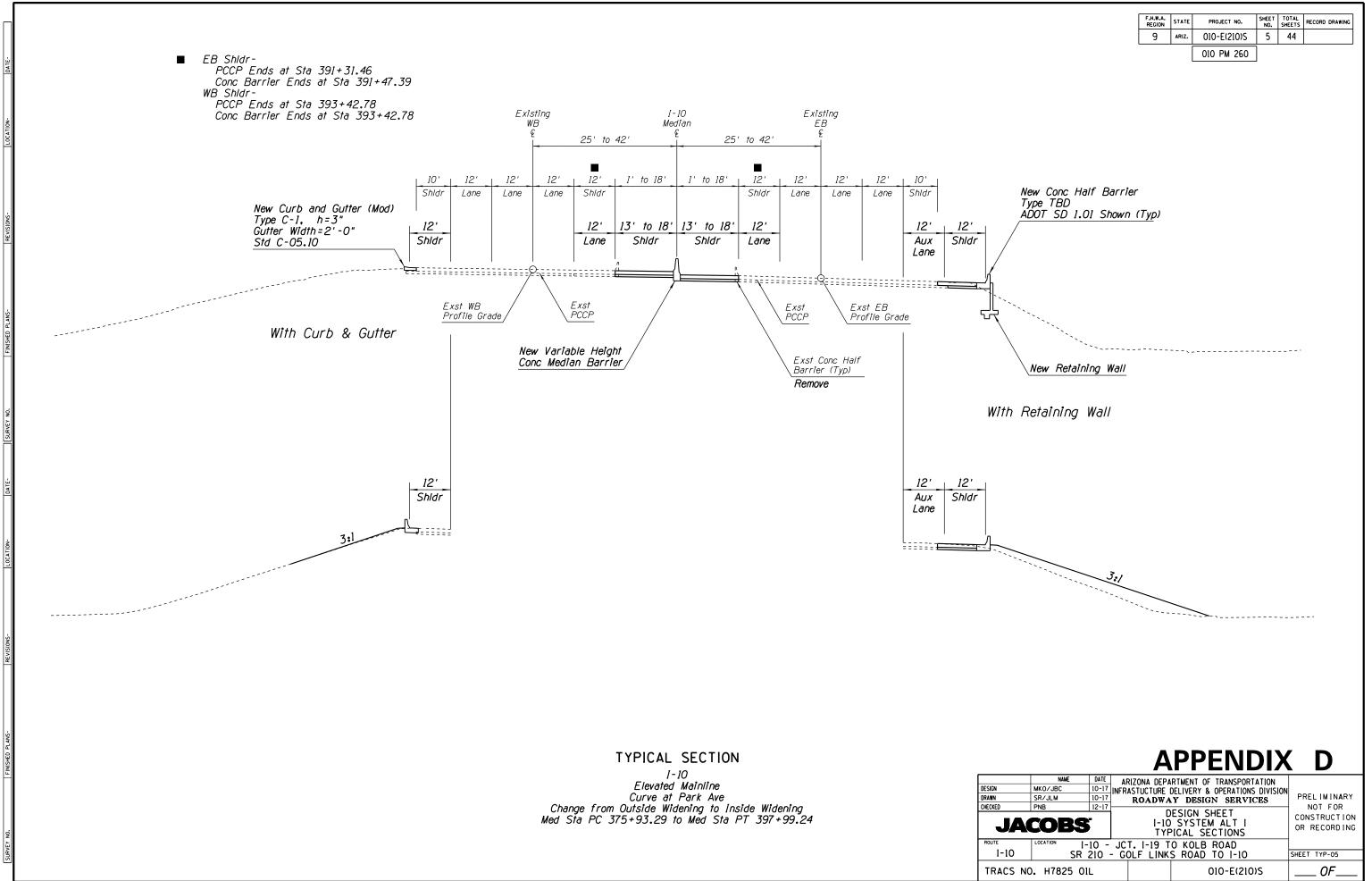


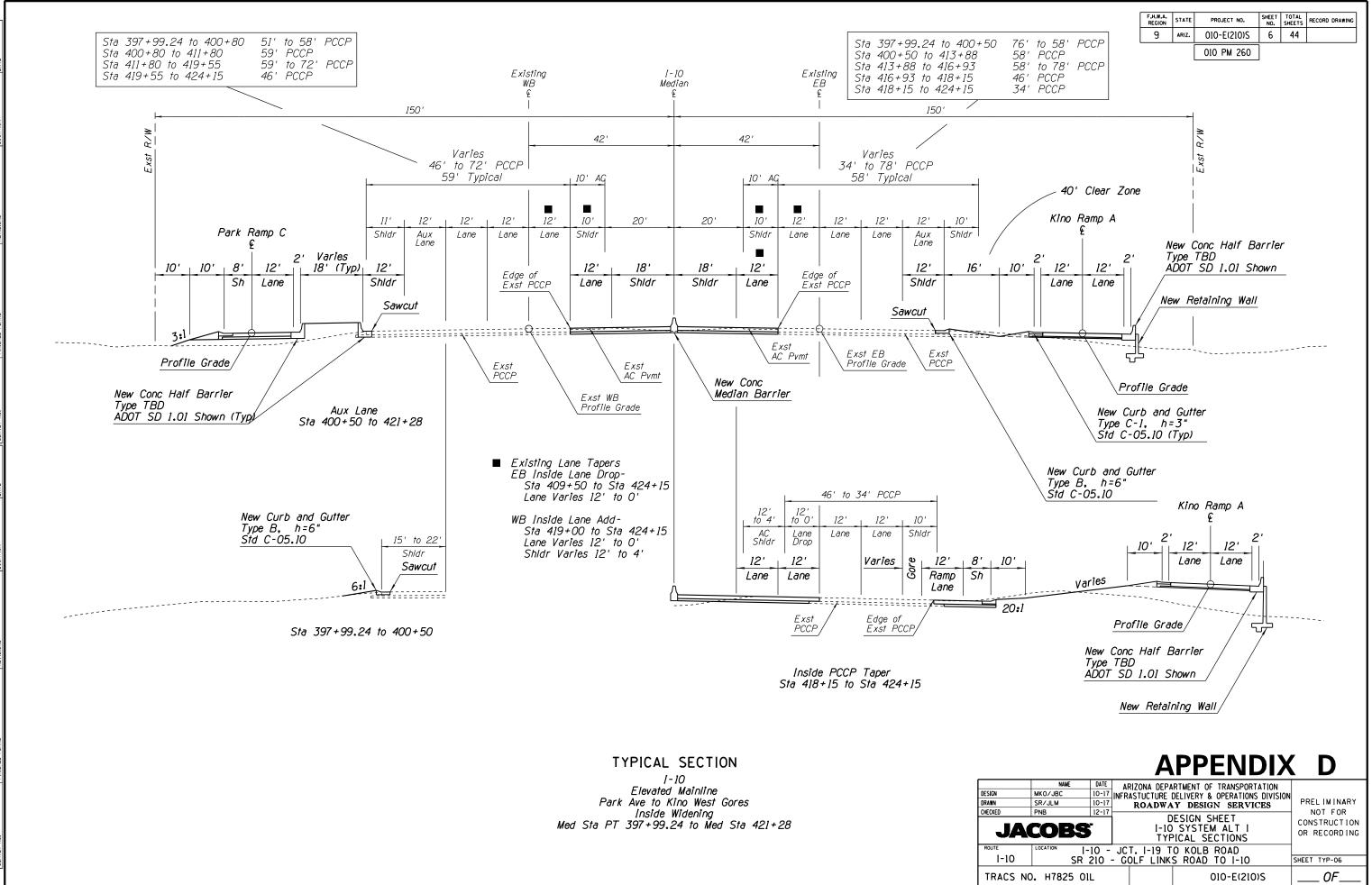
● Lip of Existing Gutter

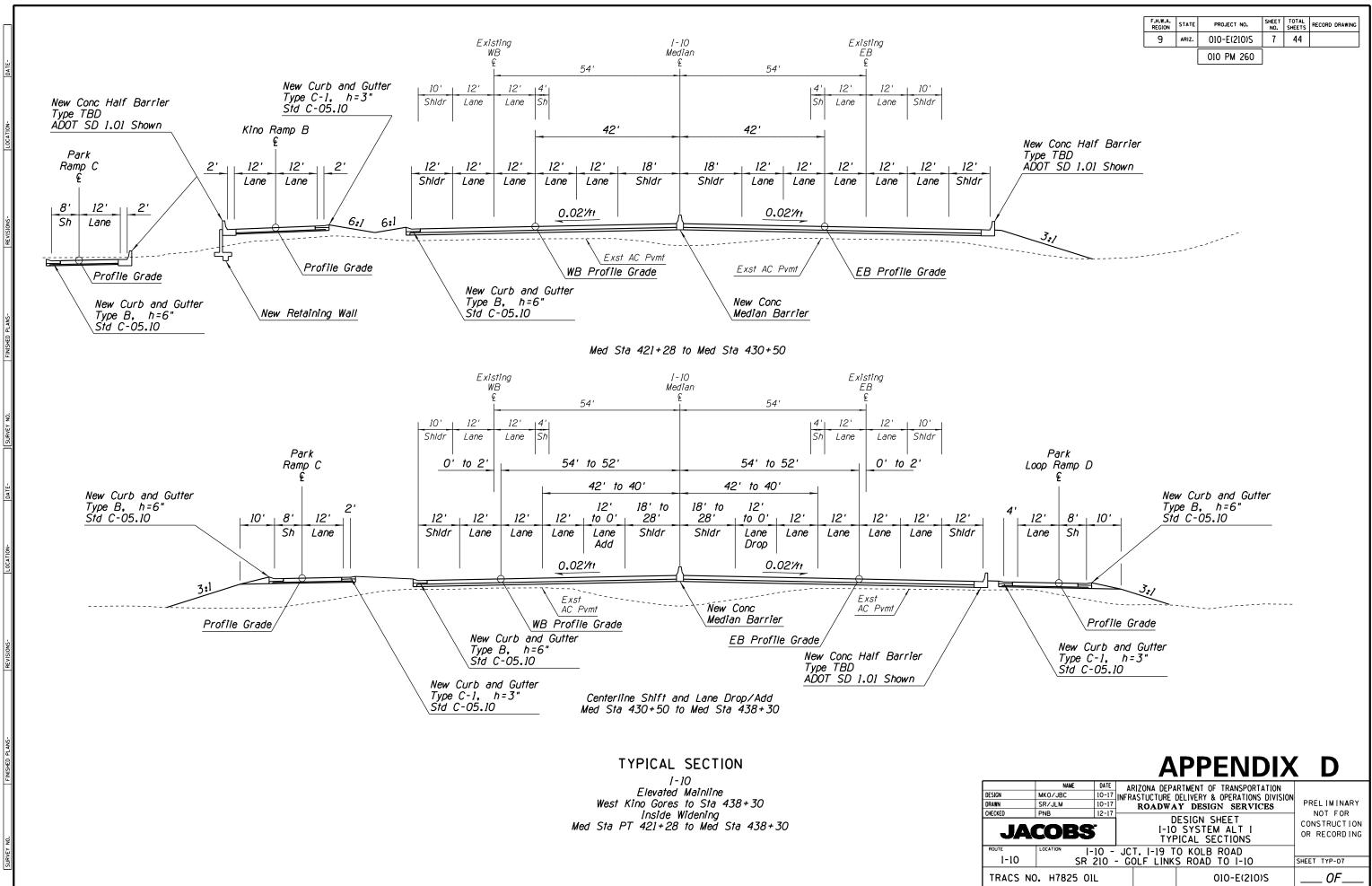
TYPICAL SECTION

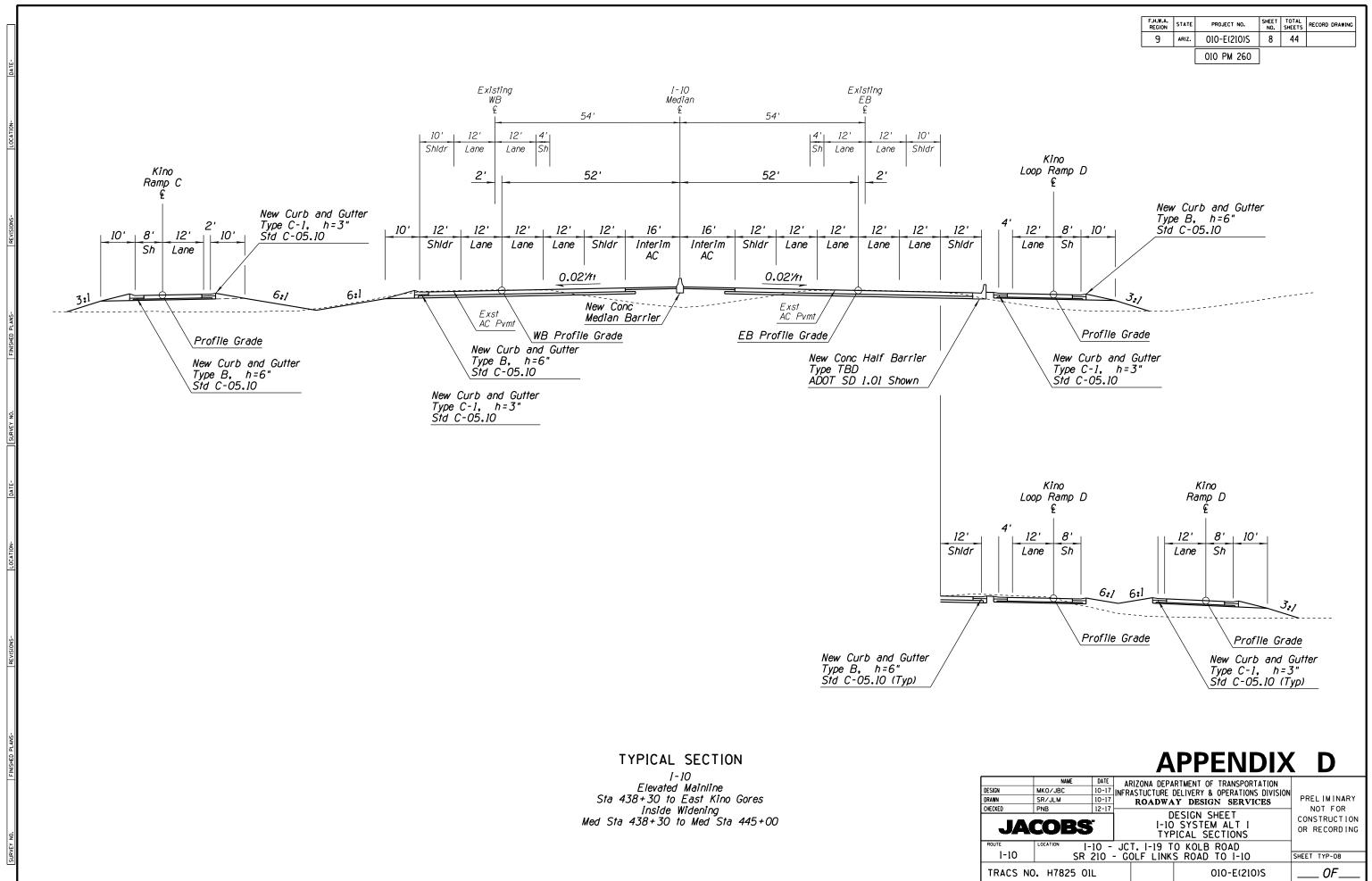
I-10
Elevated Mainline
In the Vicinity of UPRR Spur
Outside Widening
Between EB Exit and Sta PC 375+93.29

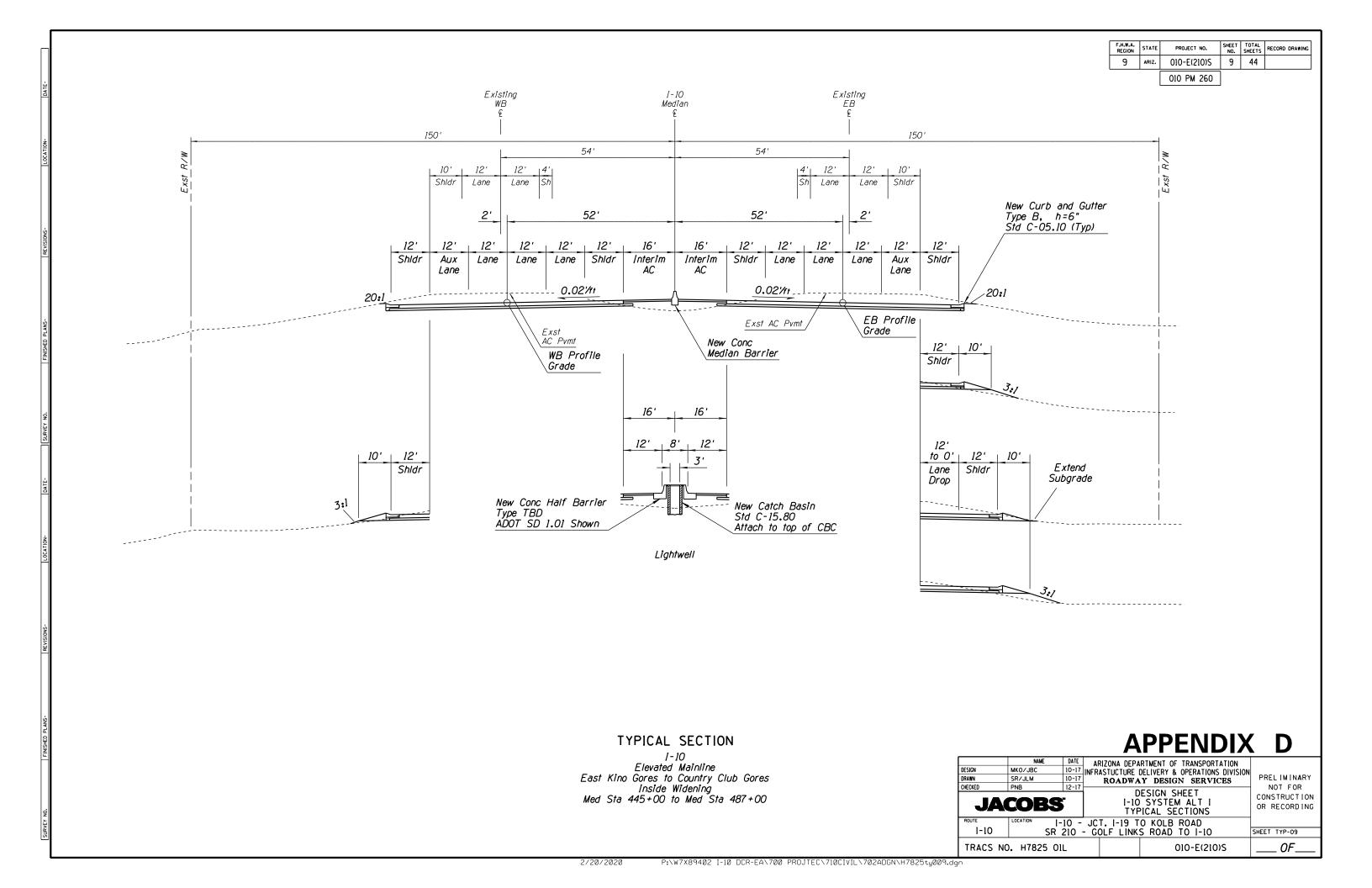
| | | | | - | |
|---------------------|--------|----------------|--------------------------------------|---|----|
| DESIGN Drawn | SR/JLM | 10-17 10-17 | ARIZONA DEPA RASTUCTURE ROADWA | FRELIMINARI | |
| CHECKED | COBS | 12-17 | 0 I-10 TYF | NOT FOR CONSTRUCTION OR RECORDING | |
| I-10 | | | CT. I-19 T GOLF LINK | SHEET TYP-04 | |
| TRACS NO. H7825 OIL | | | | 010-E(210)S | OF |

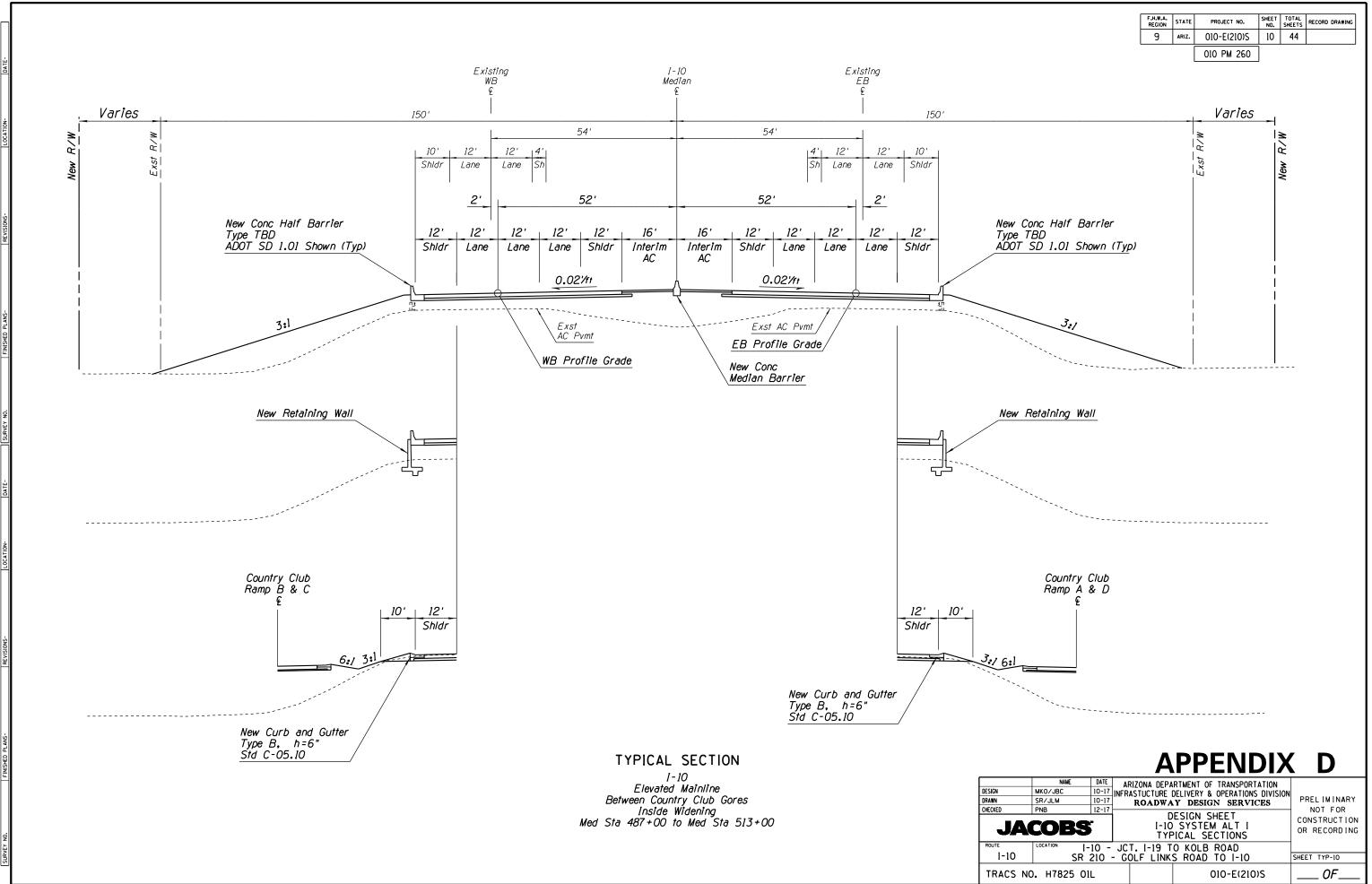


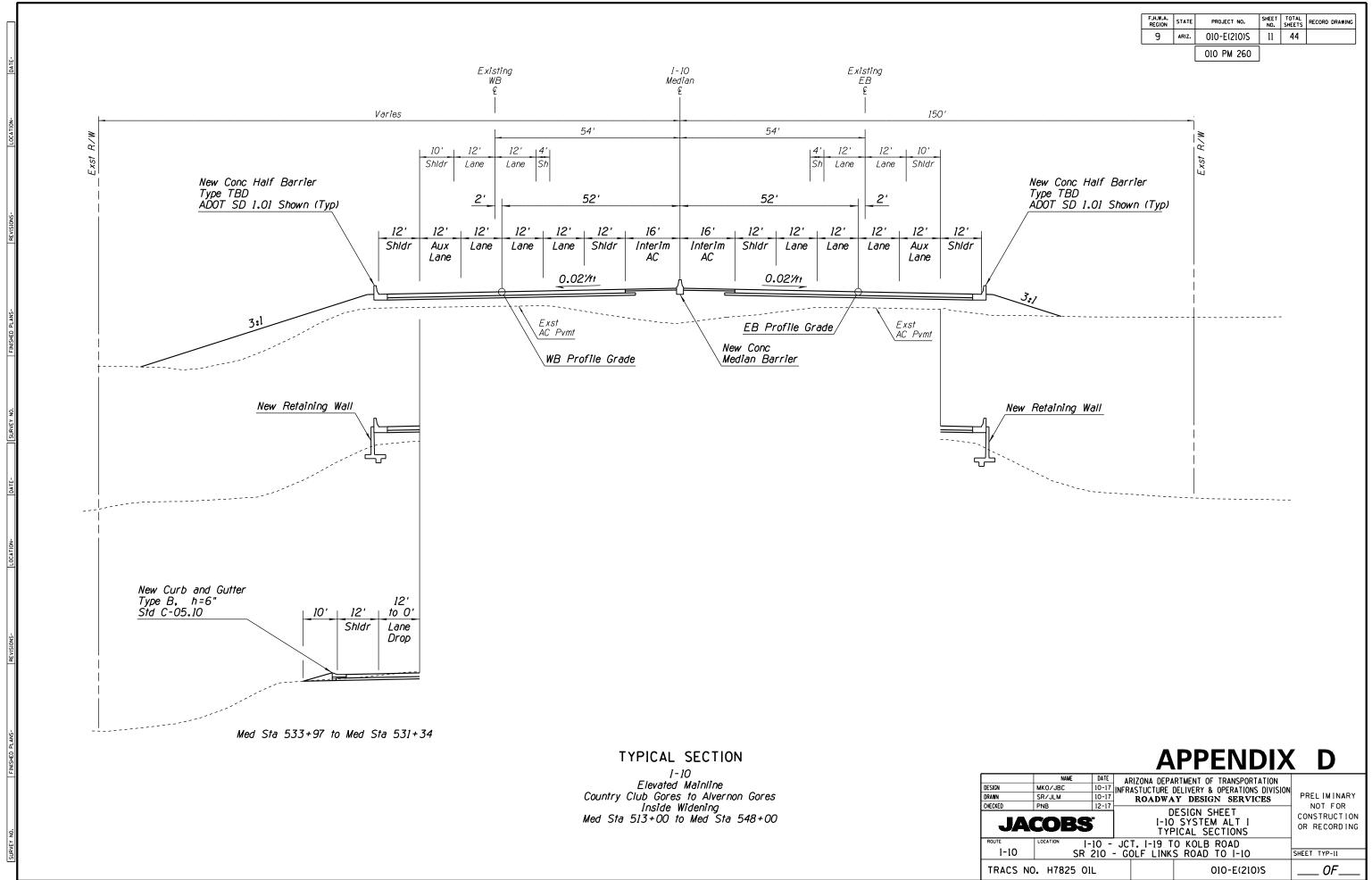


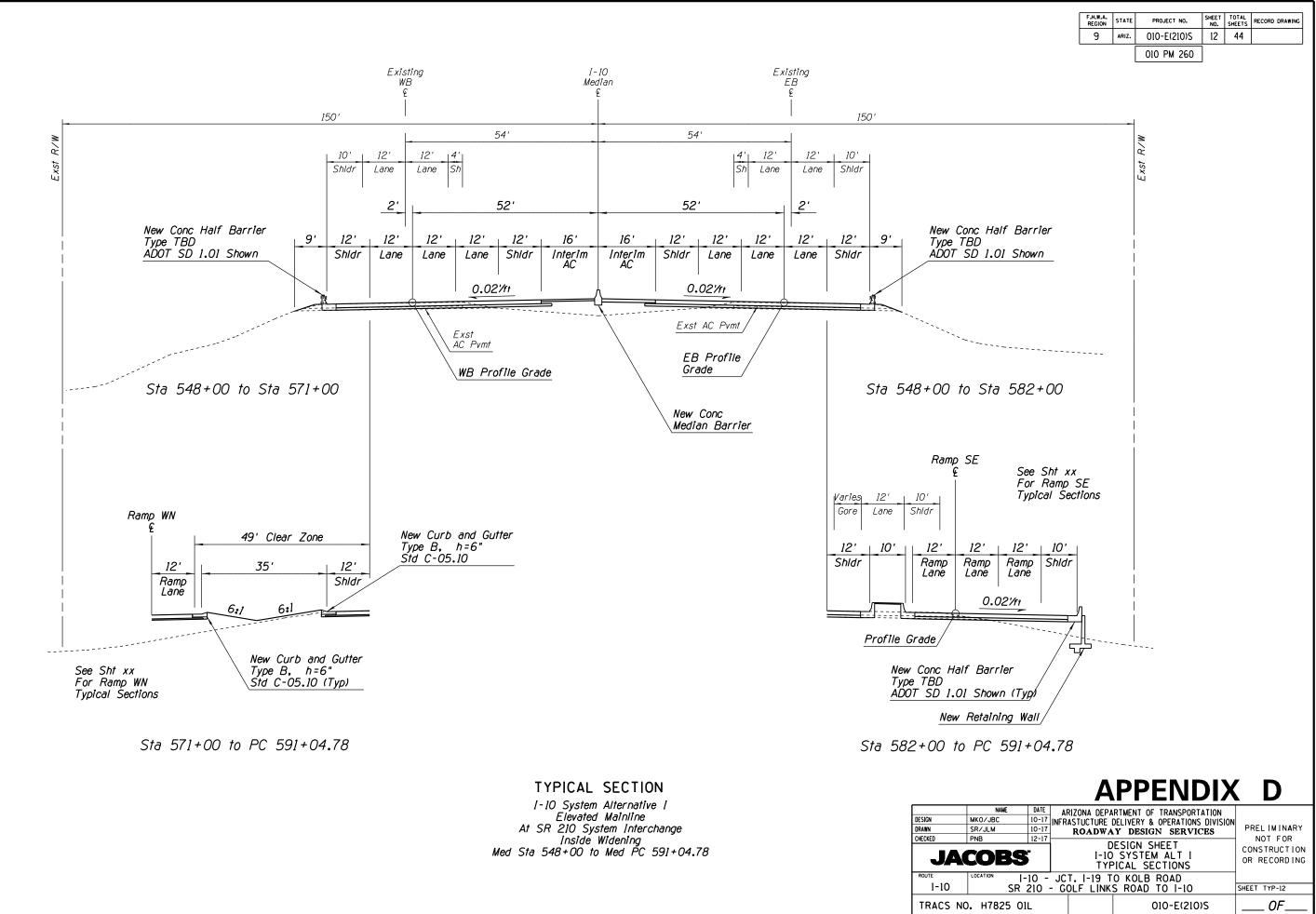


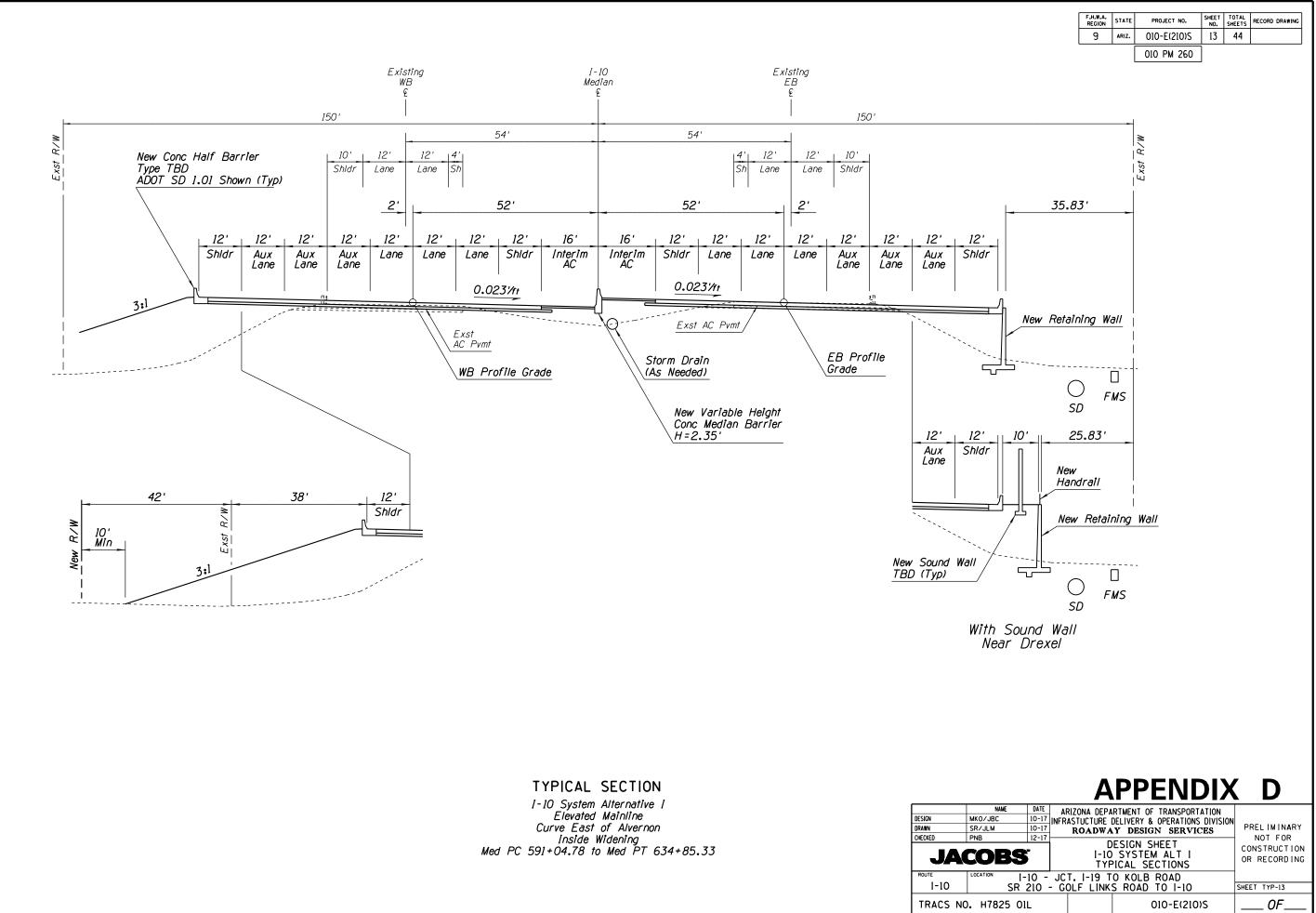


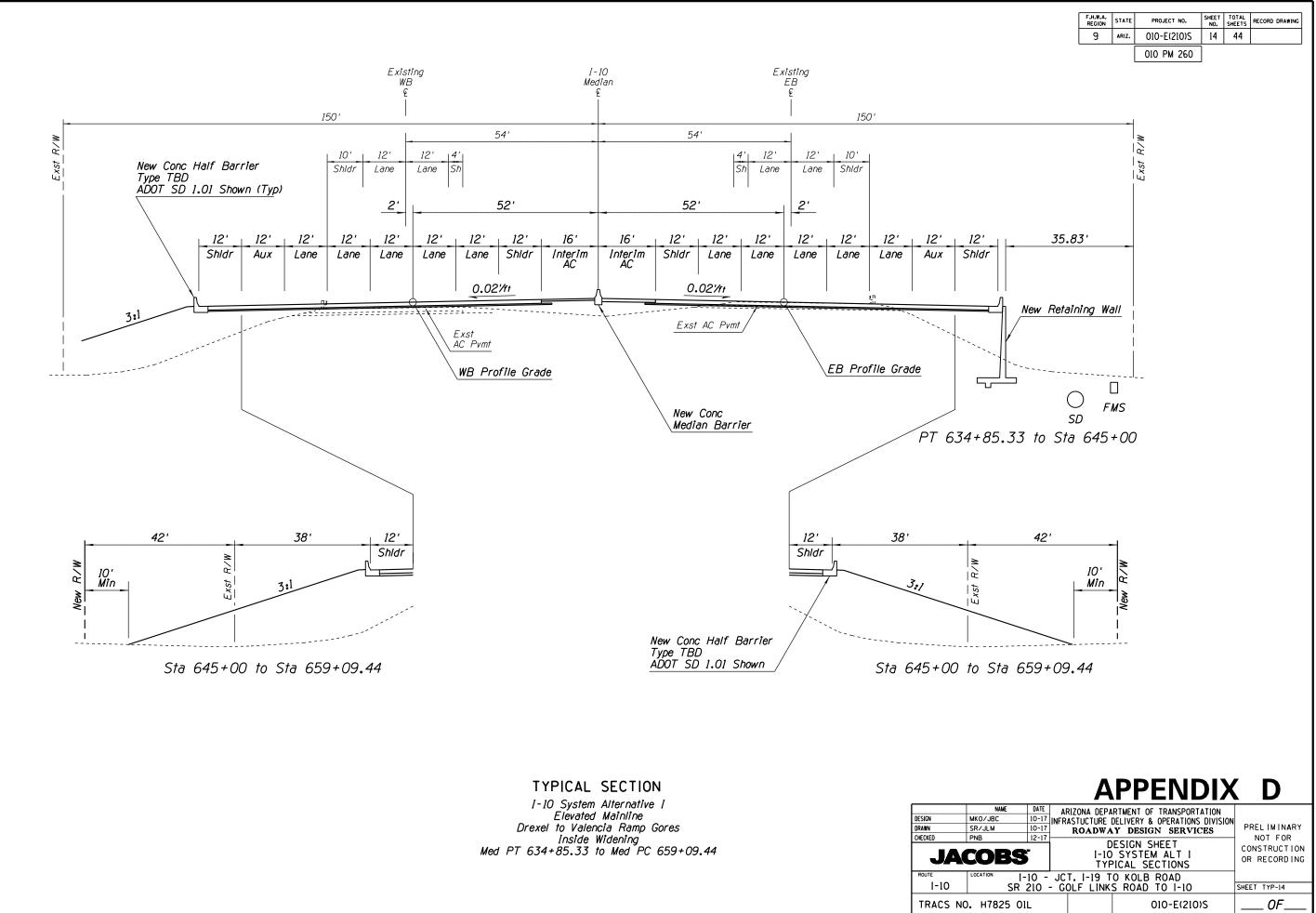


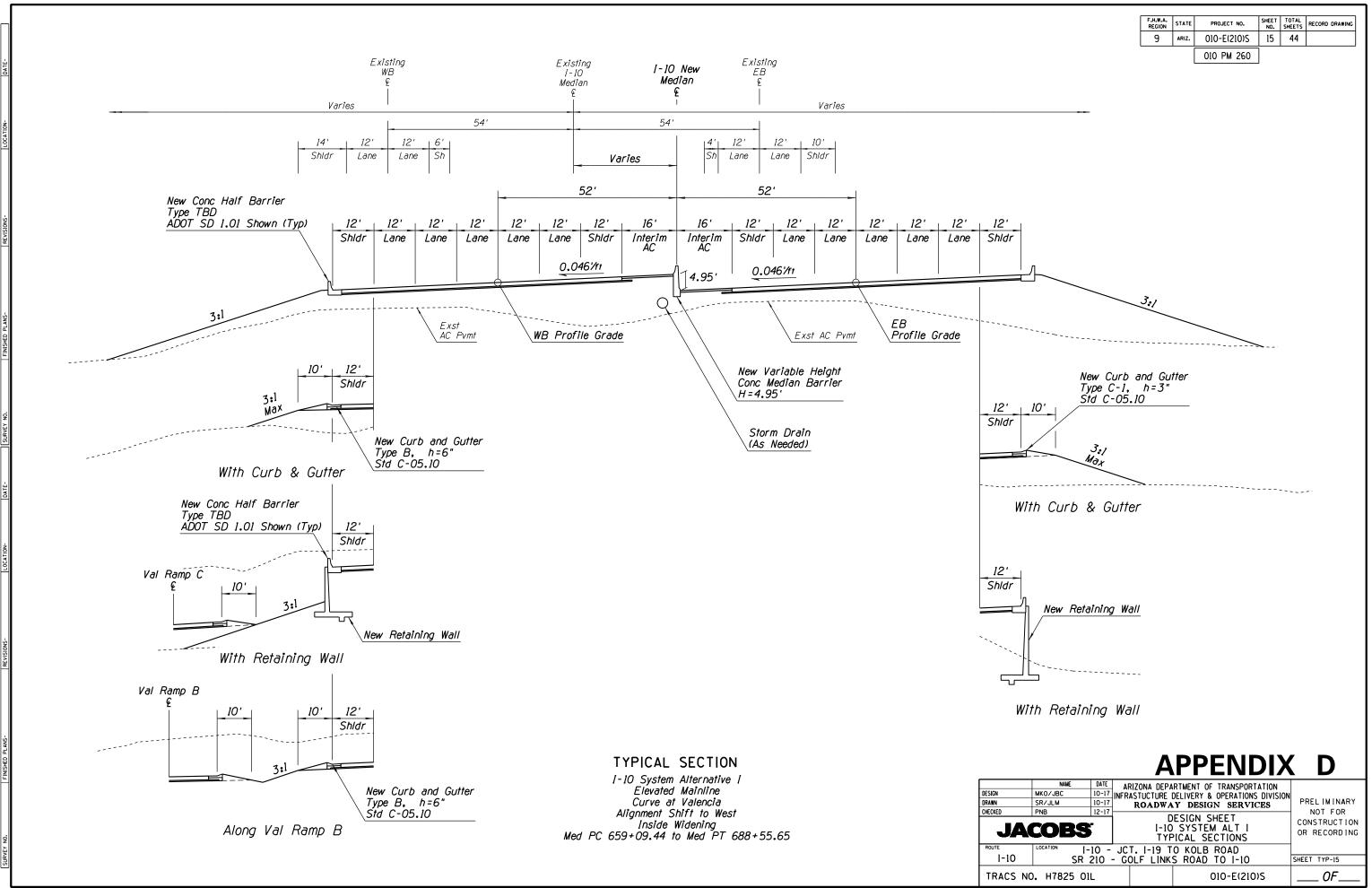


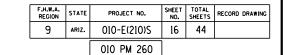


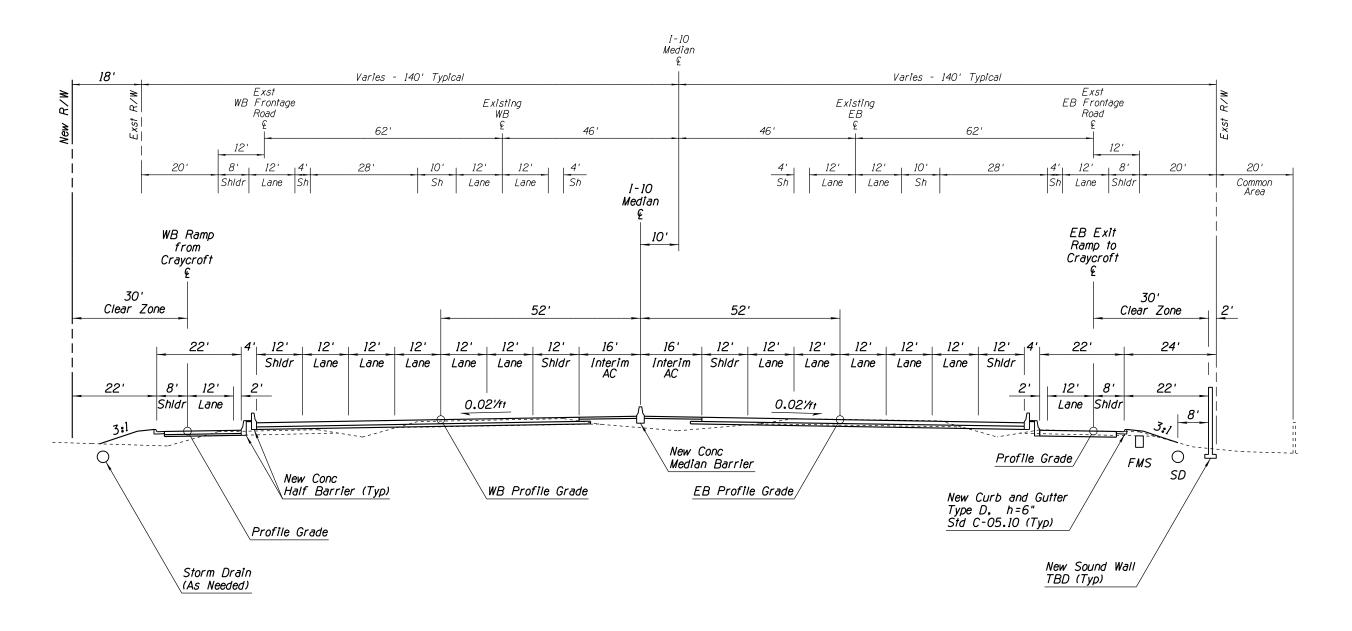






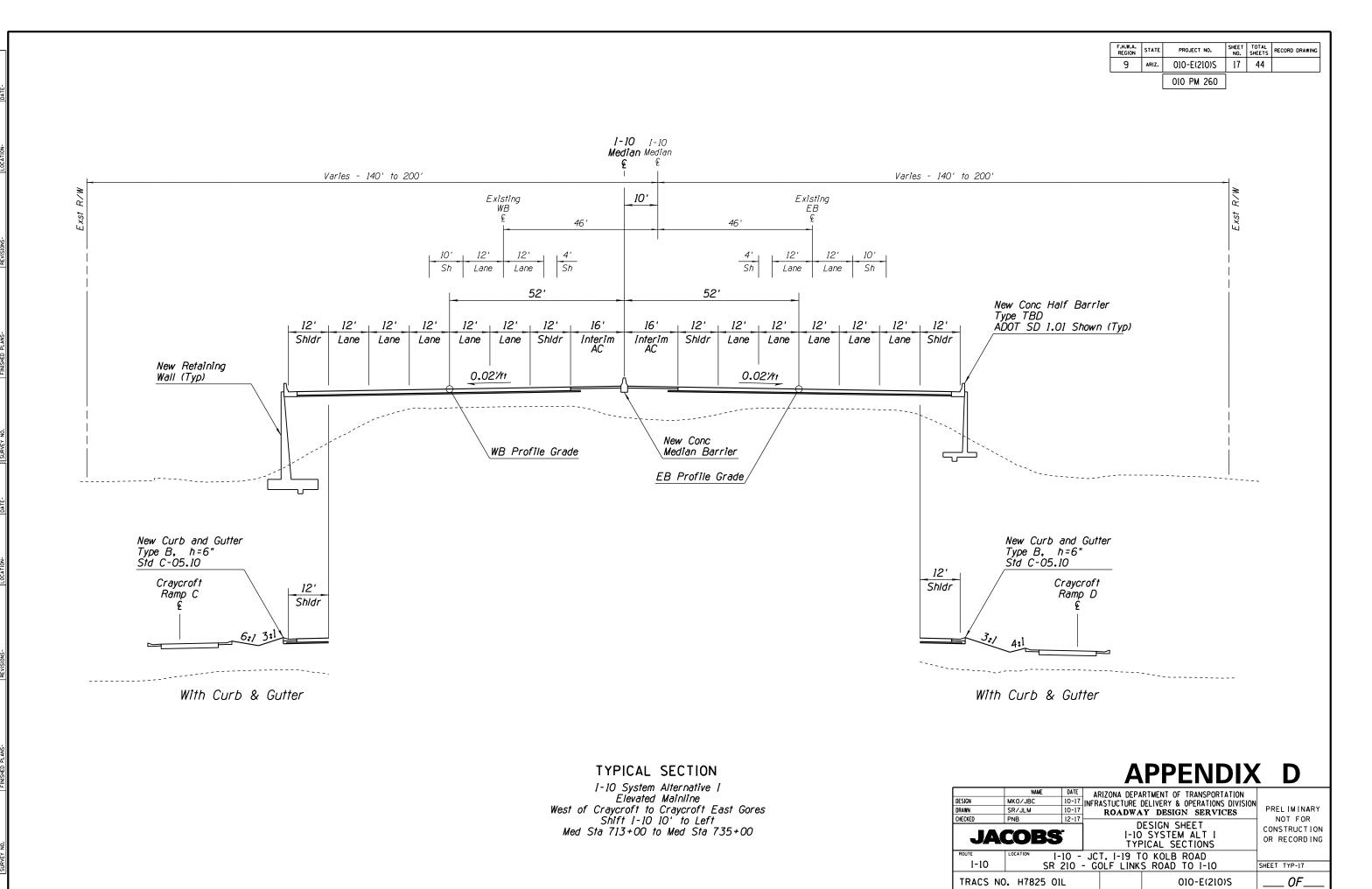


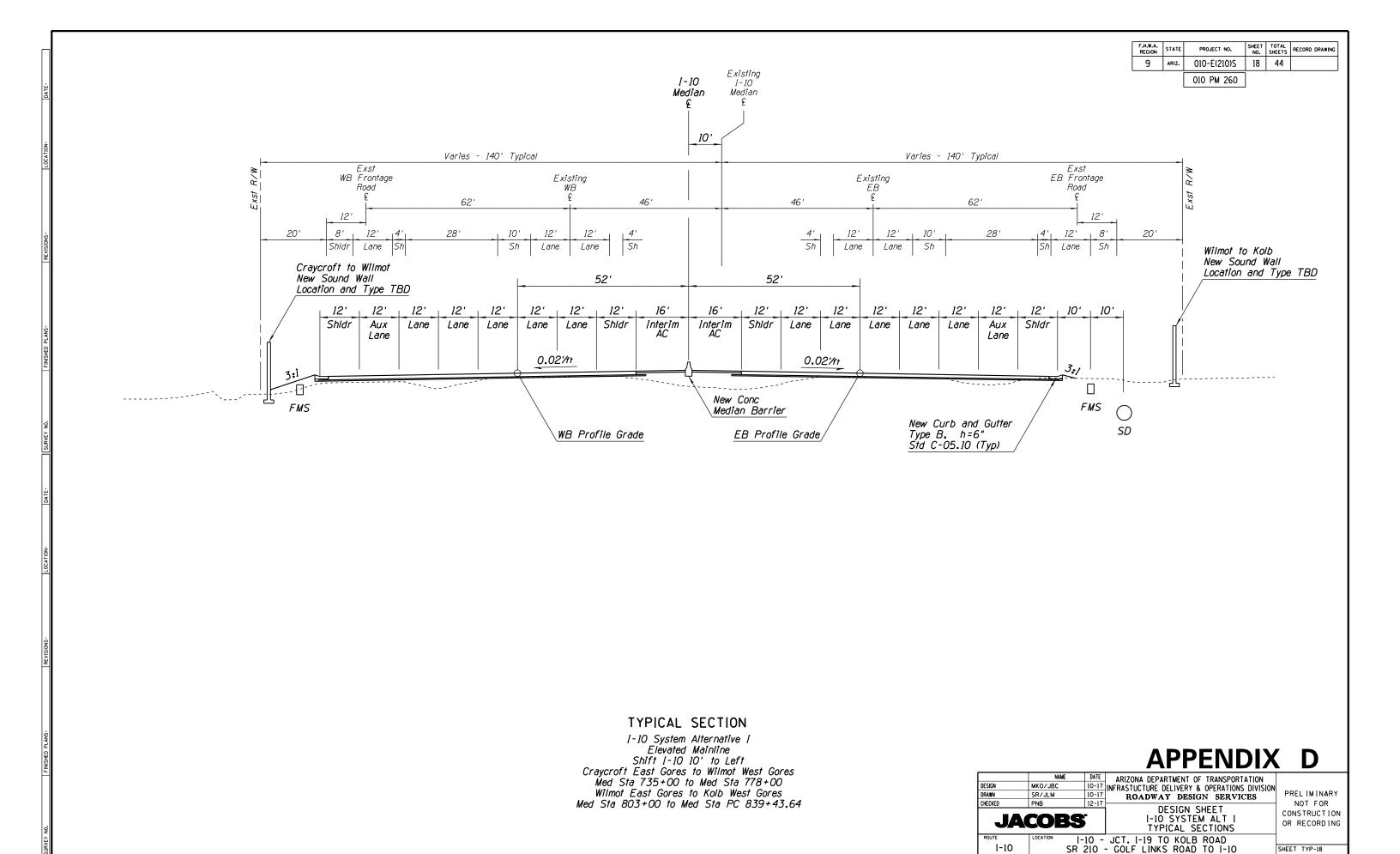




I-10 System Alternative I
Elevated Mainline
East of Valencia Rd to West of Craycroft Rd
Shift I-10 10' to Left
Med PT 688+55.65 to Med Sta 713+00

| | NAME | DATE | ARIZONA DEPARTMENT OF TRANSPORTATION | | |
|---------------------------------------|-------------|-------|---|---------------------------|--------------|
| DESIGN | MKO/JBC | 10-17 | INFRASTUCTURE | | |
| DRAWN | SR/JLM | 10-17 | INFRASTUCTURE DELIVERY & OPERATIONS DIVISION PRELIMINATION OF THE PROPERTY OF | PRELIMINARY | |
| CHECKED | PNB | 12-17 | - | NOT FOR | |
| JACOBS' | | | D 1-10 Tyf | CONSTRUCTION OR RECORDING | |
| ROUTE | | | | O KOLB ROAD | |
| I-10 SR 210 - GOLF LINKS ROAD TO I-10 | | | | | SHEET TYP-16 |
| TRACS | NO. H7825 O | L | | 010-E(210)S | OF |

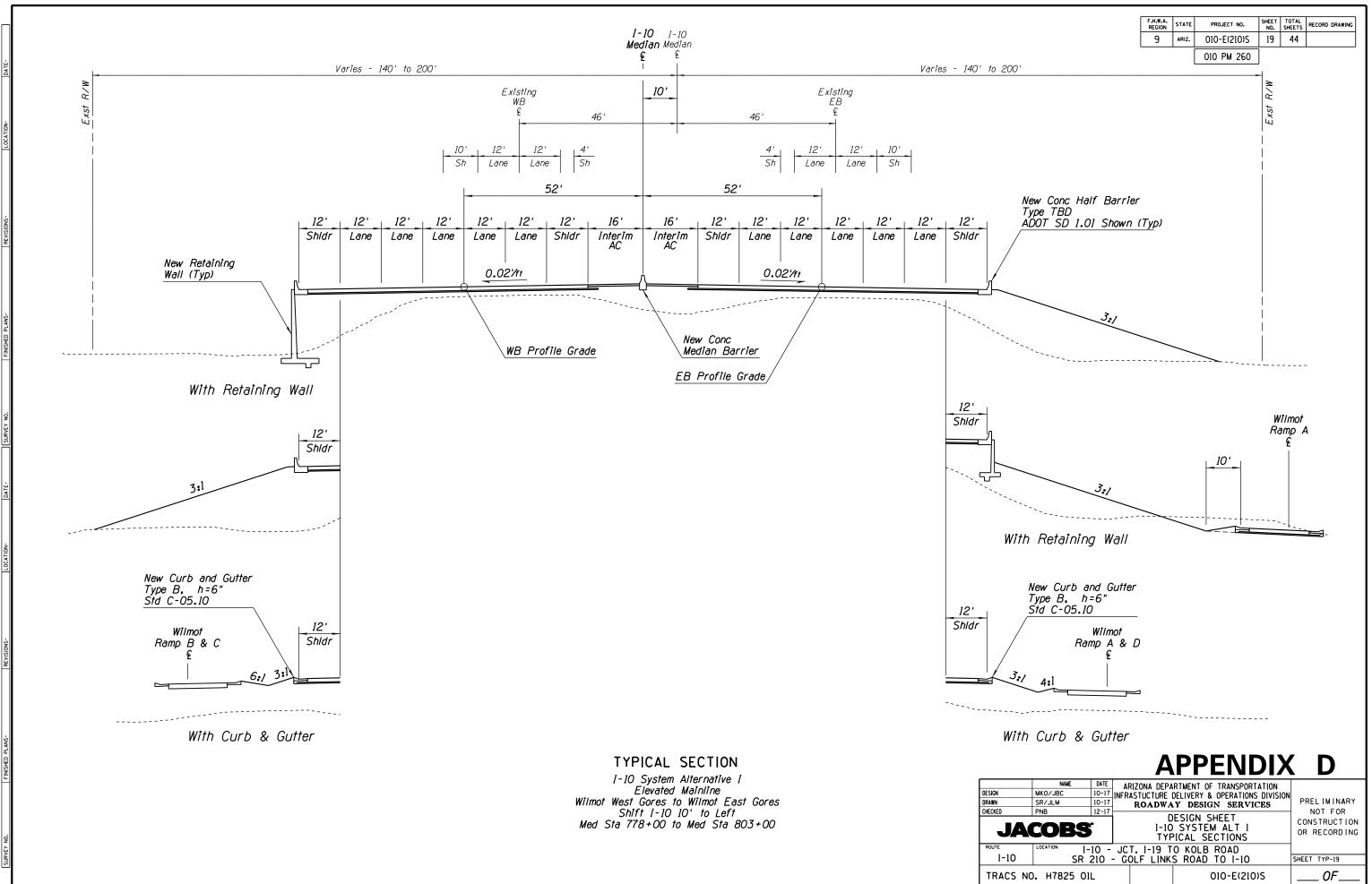


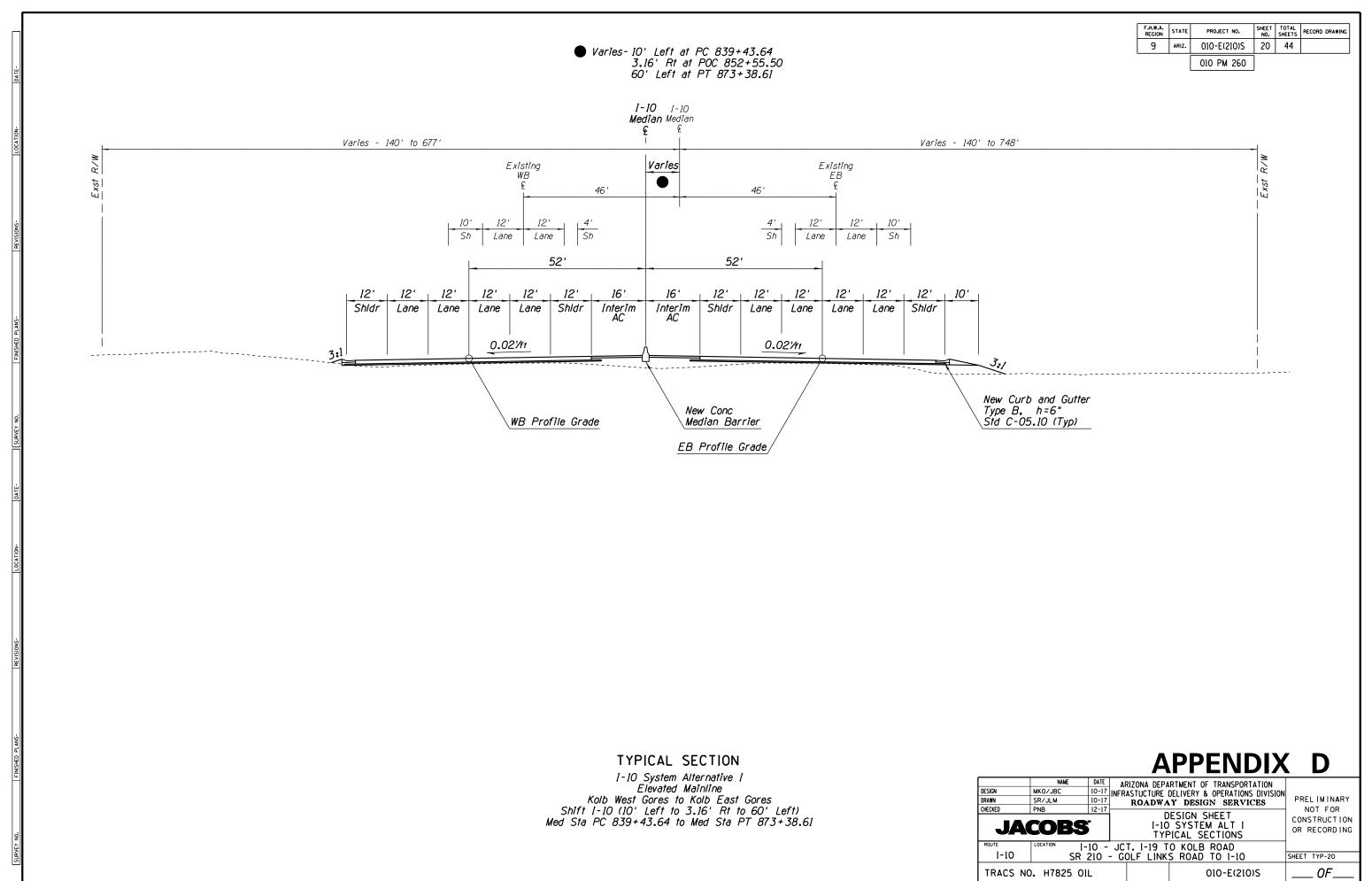


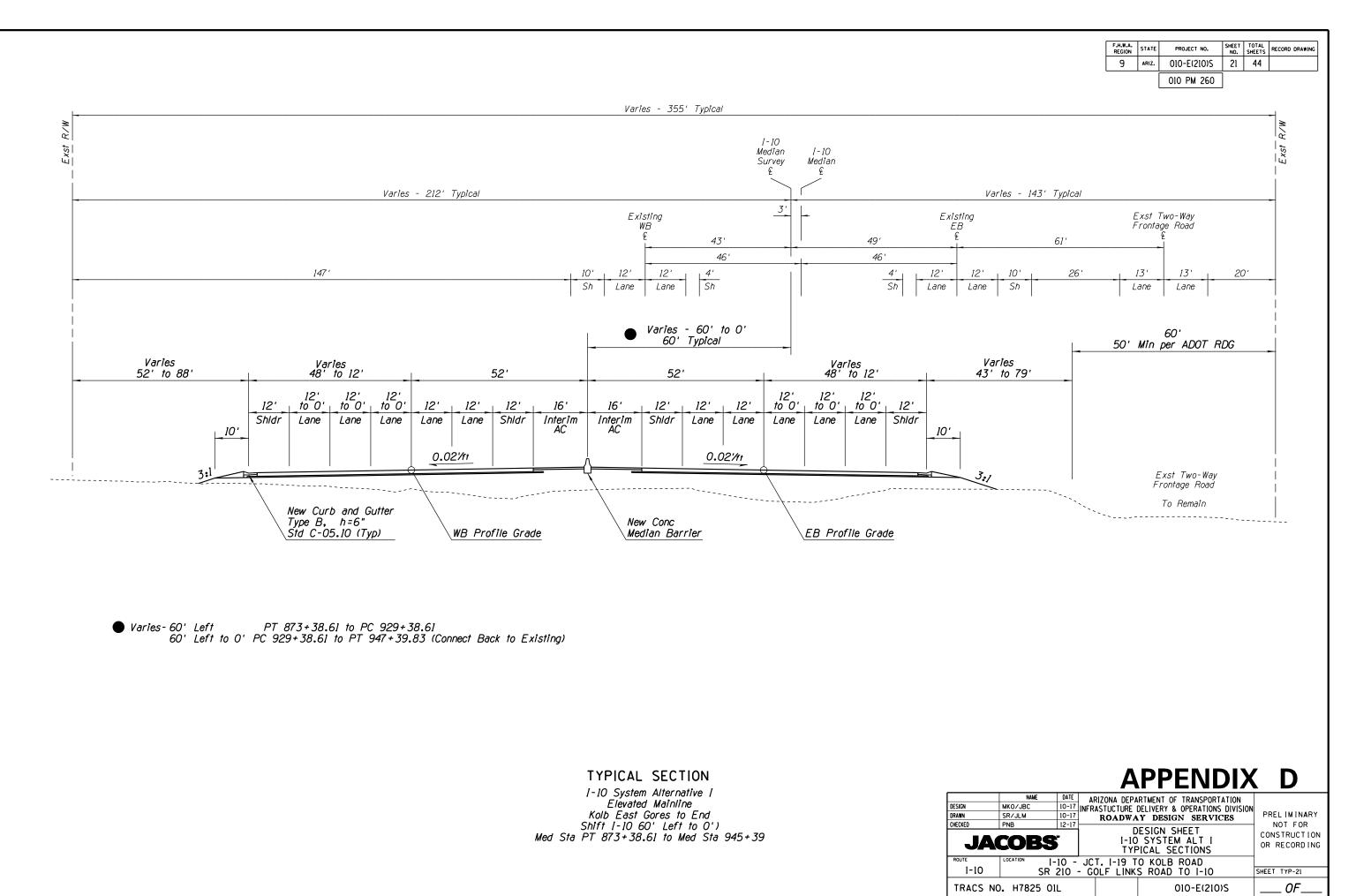
TRACS NO. H7825 OIL

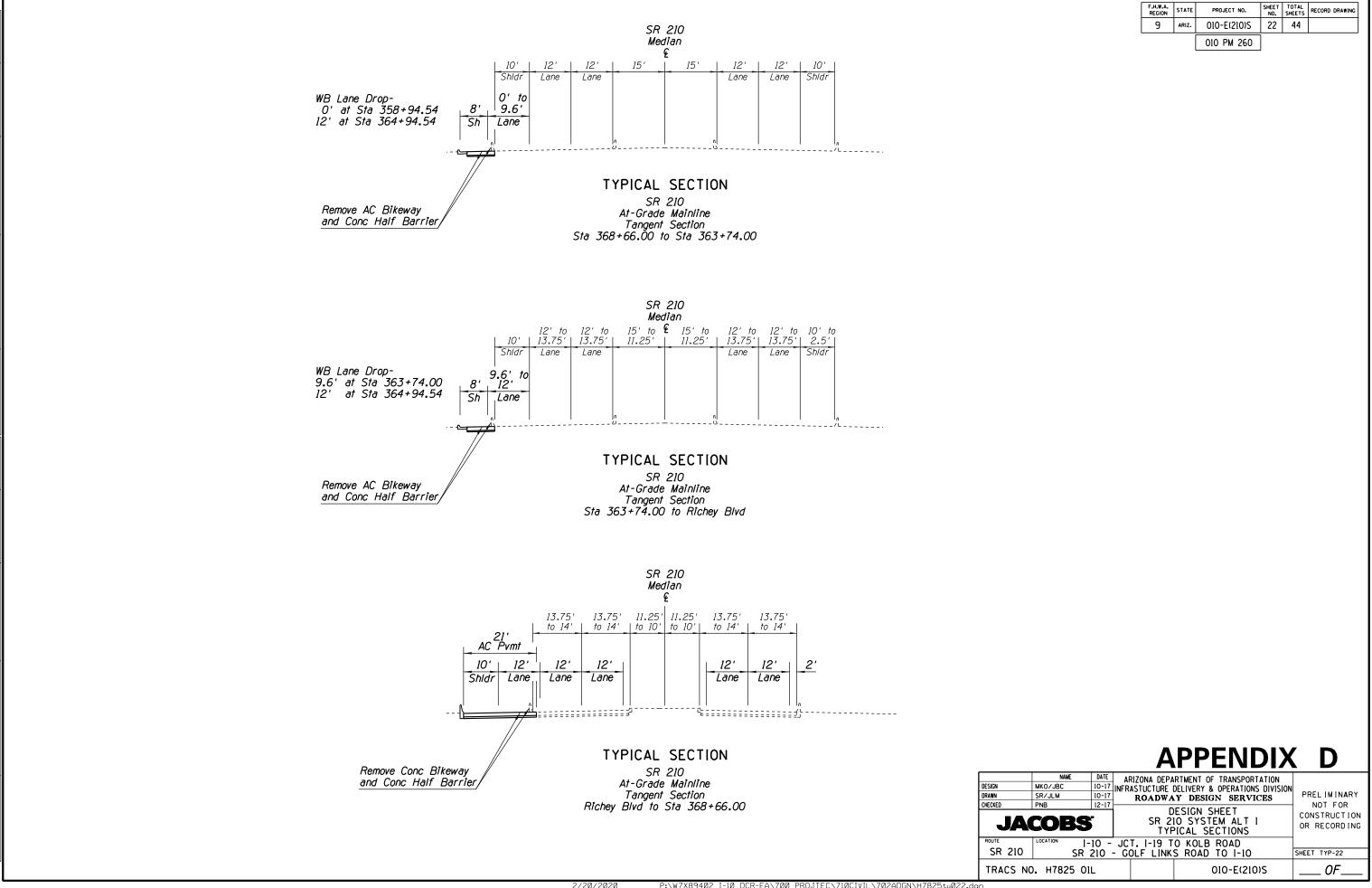
010-E(210)S

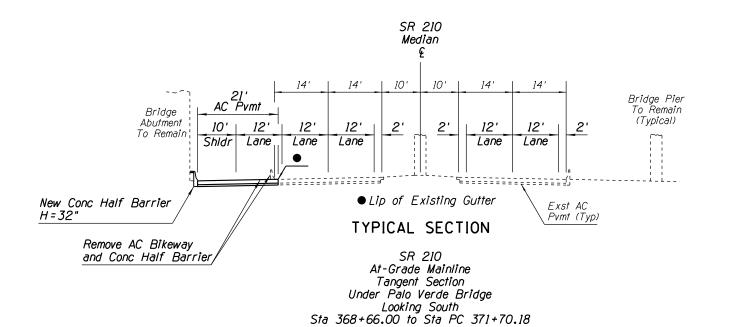
OF_

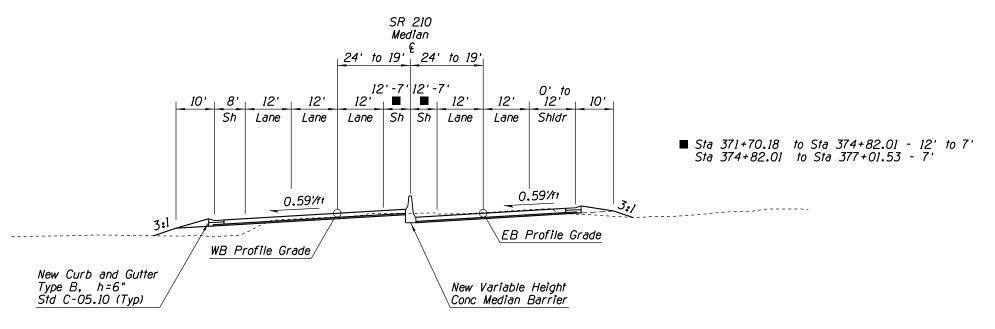








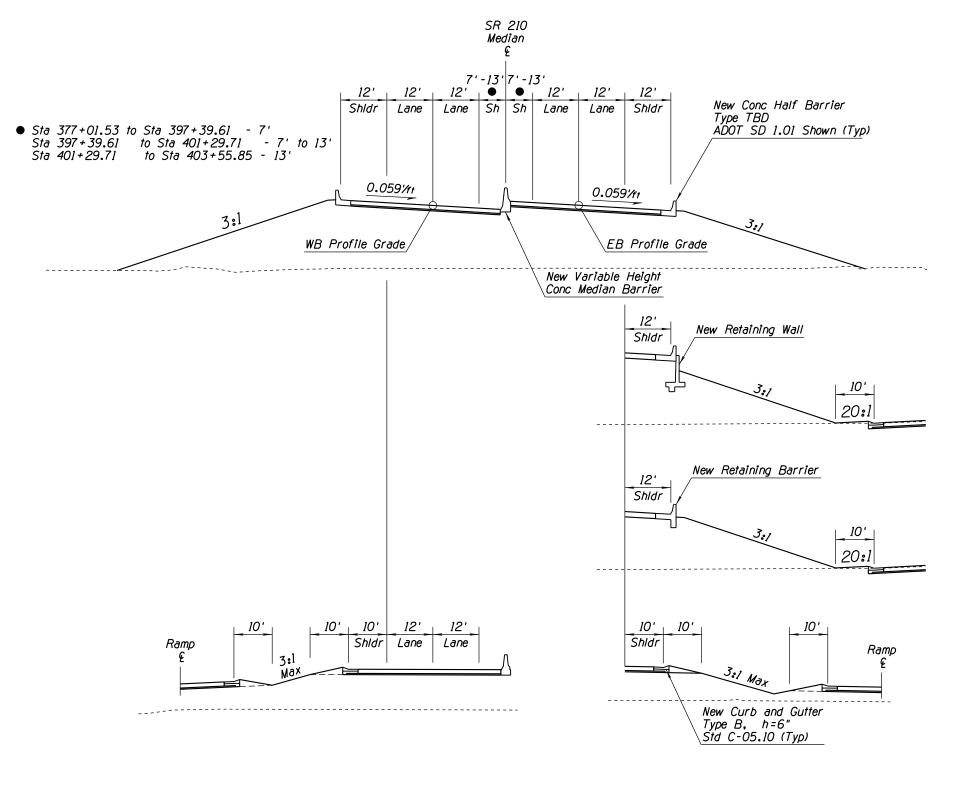




TYPICAL SECTION

SR 210
Elevated Mainline
Superelevated Section
Palo Verde Bridge to GL Ramp EN Gore
Sta PC 371+70.18 to Sta 377+01.53

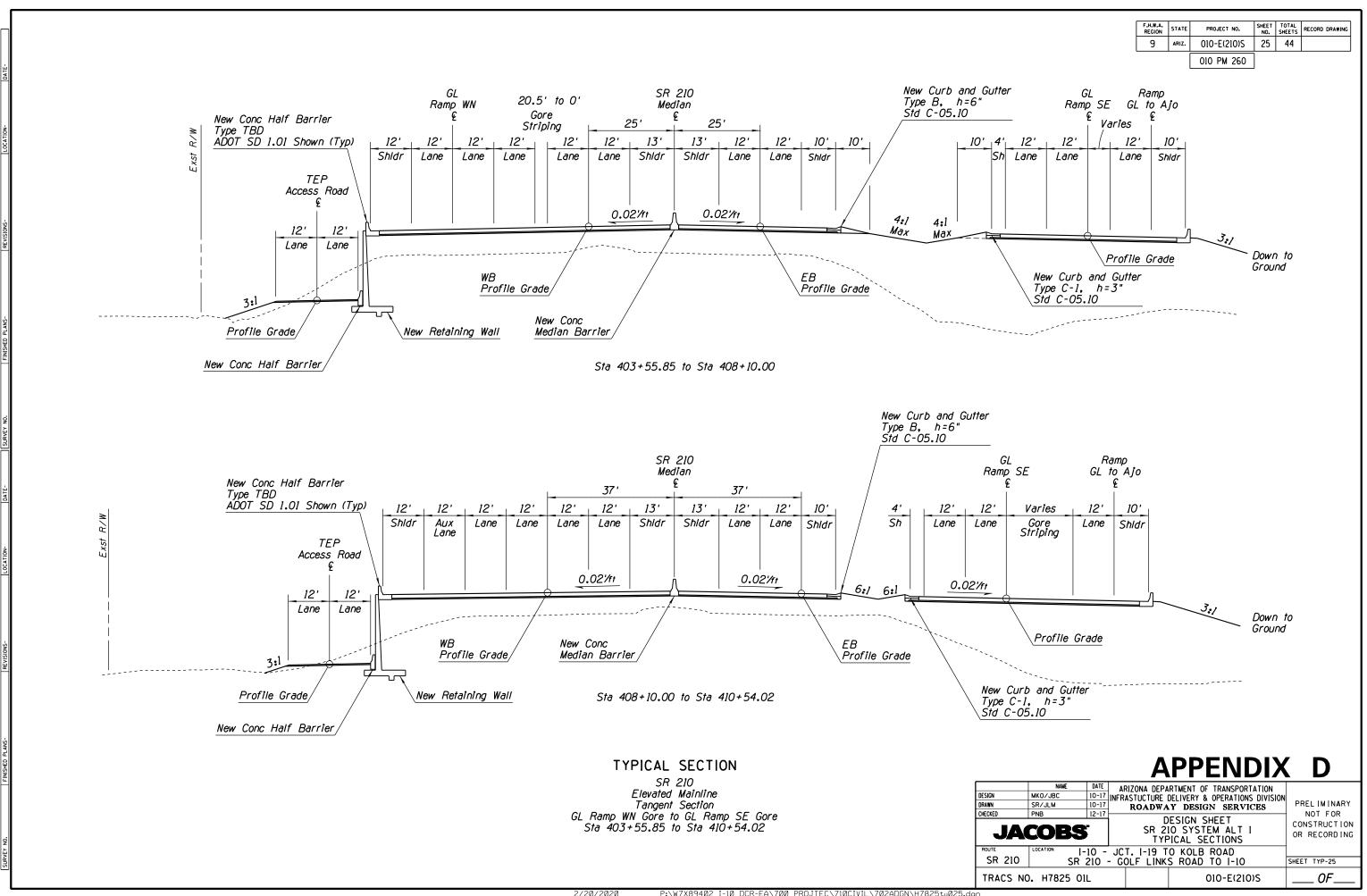
| | NAME | DATE | ARIZONA DEPA | RIMENT OF | TRANSPORTATION | | |
|---------------------|---|----------|--------------|---|---------------------|-----------------------------------|-------------|
| DESIGN | MK0/JBC | 10-17 IN | | | OPERATIONS DIVISION | ı | |
| DRAWN | SR/JLM | 10-17 | | | | ROADWAY DESIGN SERVICES PRELIMINA | PRELIMINARY |
| CHECKED | PNB | 12-17 | | NOT FOR | | | |
| JA | JACOBS | | | DESIGN SHEET SR 210 SYSTEM ALT I TYPICAL SECTIONS | | | |
| ROUTE | LOCATION | -10 - | JCT. I-19 T | O KOLB F | ROAD | | |
| SR 210 | SR 210 SR 210 - GOLF LINKS ROAD TO I-10 | | | | | | |
| TRACS NO. H7825 OIL | | | | 0 | 10-E(210)S | OF | |

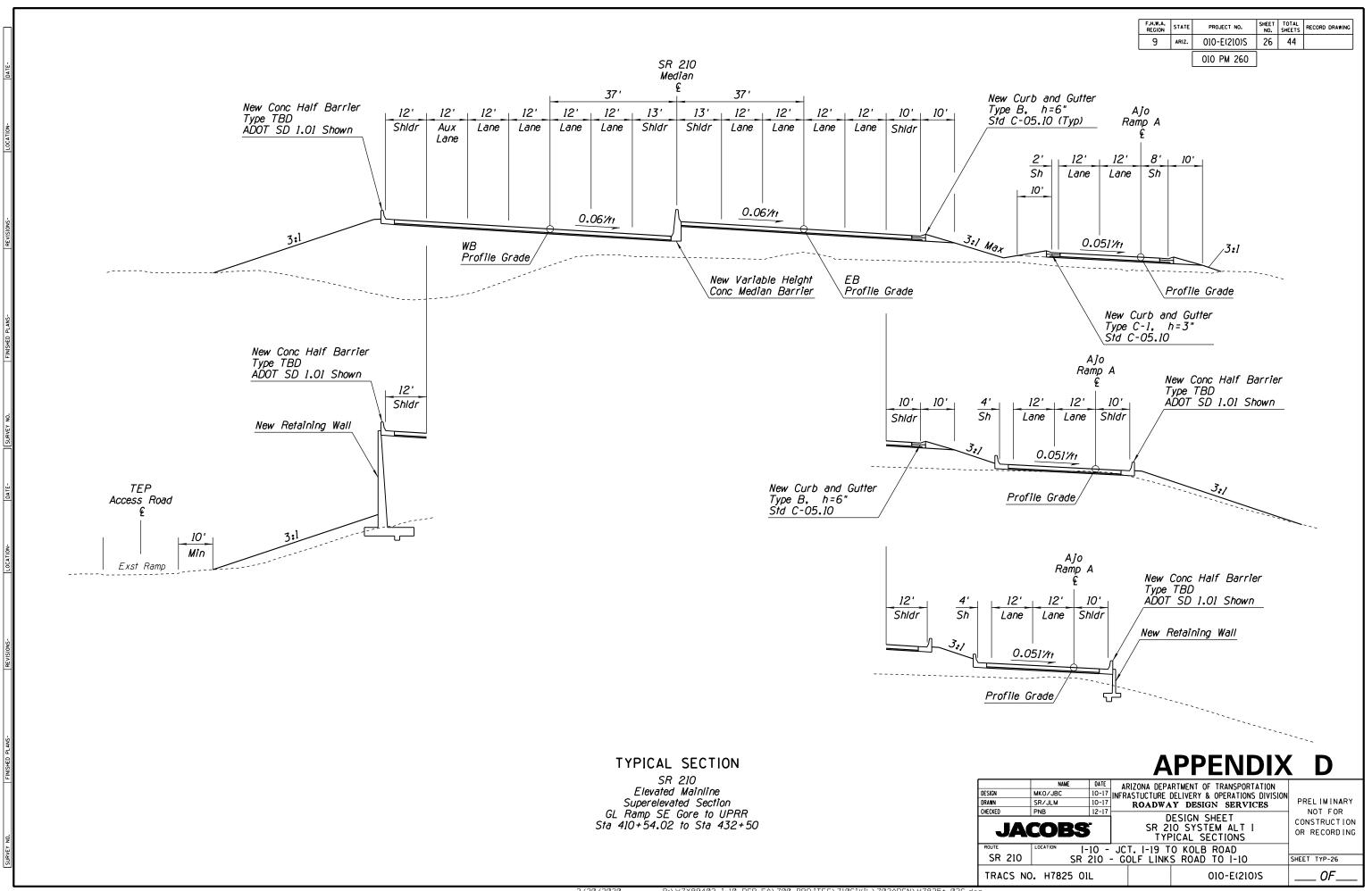


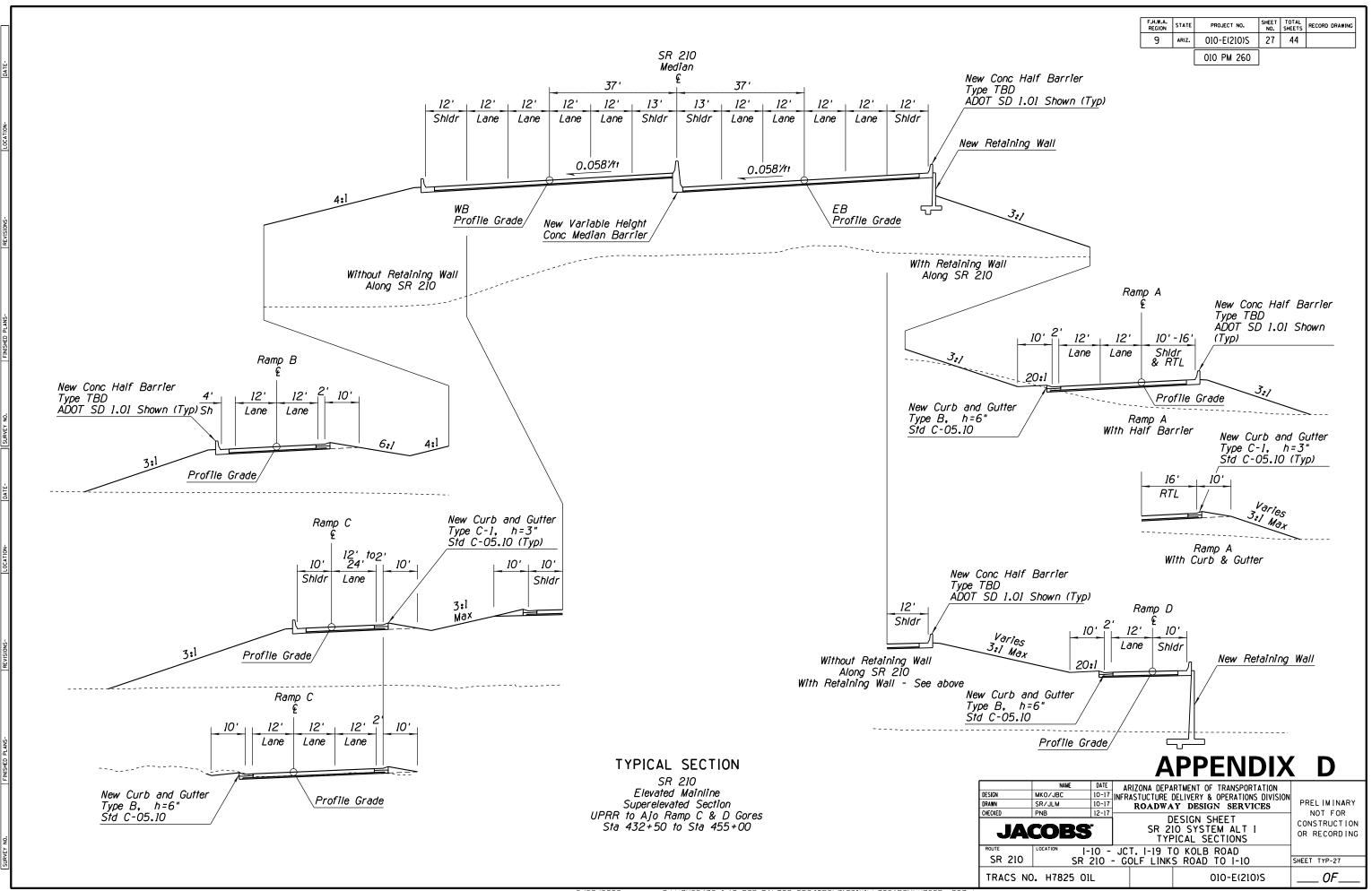
TYPICAL SECTION

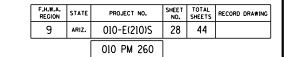
SR 210
Elevated Mainline
Superelevated Section
GL Ramp EN Gore to GL Ramp WN Gore
Sta 377+01.53 to Sta 403+55.85

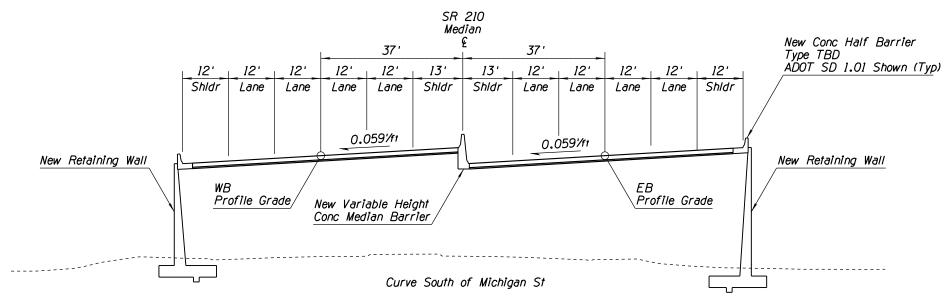
| _ | | | | | | | | | | |
|---|---|----------------------------------|------------------------|---|--------------------------------------|-----------|--|--|--|--|
| Į | DESIGN DRAWN CHECKED | NAME MKO/JBC SR/JLM PNB | DATE 10-17 10-17 | ARIZONA DEPARTMENT OF TRANSPORTATION NFRASTUCTURE DELIVERY & OPERATIONS DIVISIO ROADWAY DESIGN SERVICES | | | INFRASTUCTURE DELIVERY & OPERATIONS DIVISION | | | |
| ľ | | COBS | | SR 2 | ESIGN SHE 10 SYSTEM PICAL SECT | ALT I | CONSTRUCTION OR RECORDING | | | |
| Ī | SR 210 LOCATION I-10 - JCT. I-19 TO KOL | | | | | | SHEET TYP-24 | | | |
| Ī | TRACS NO | . H7825 OI | L | | 010 |)-E(210)S | OF | | | |

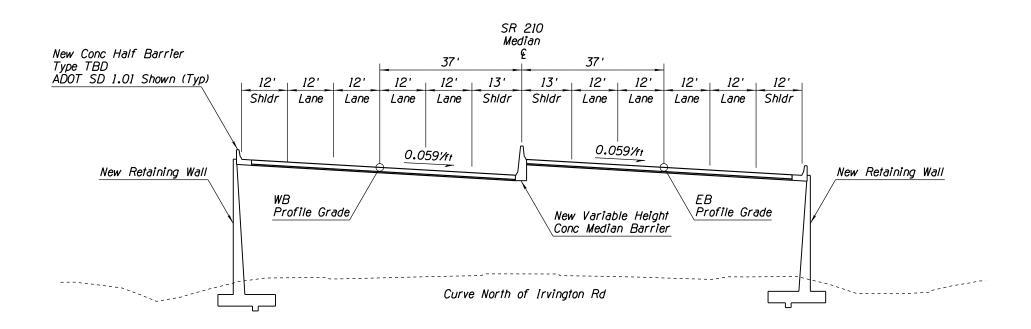






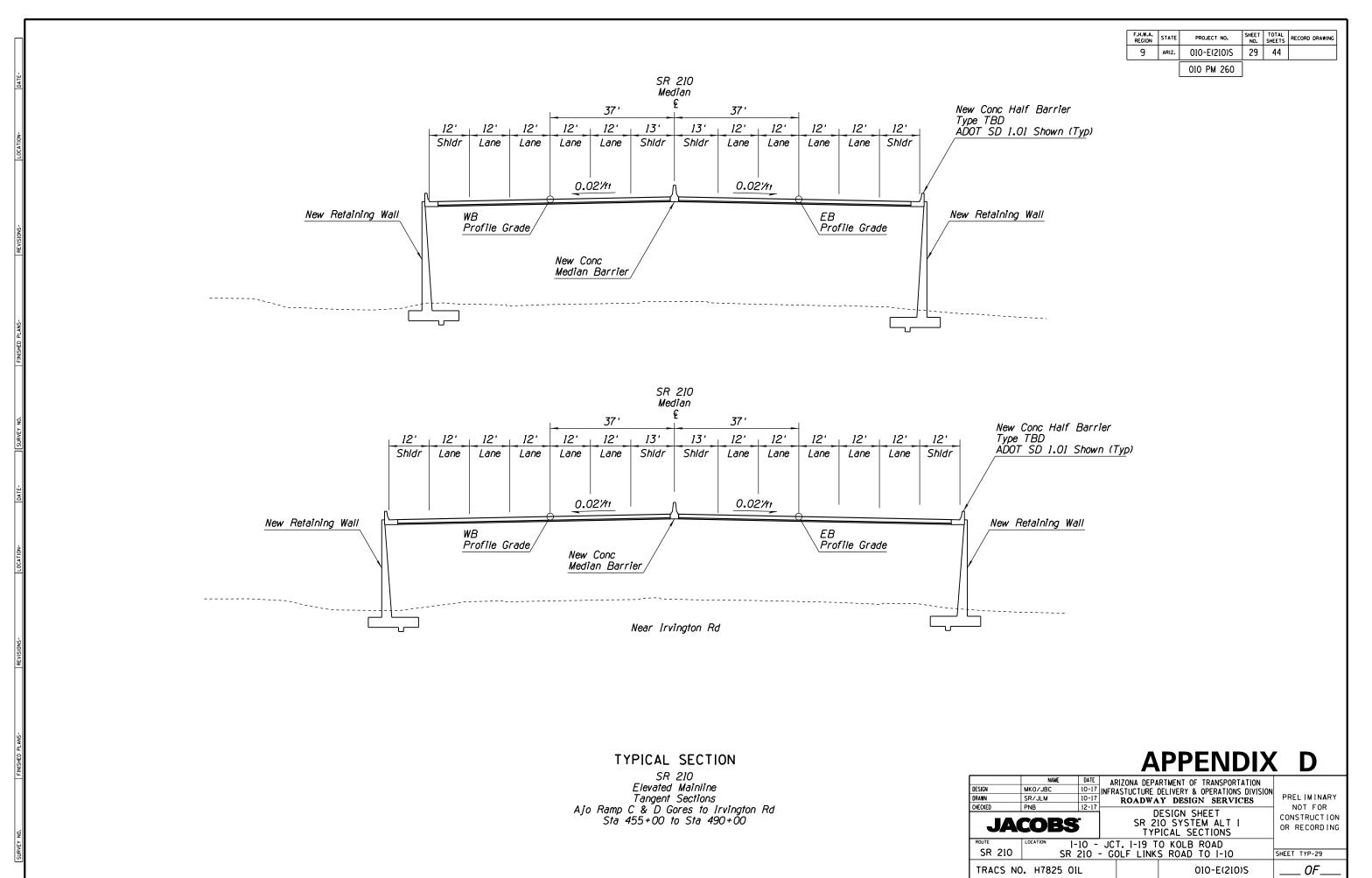


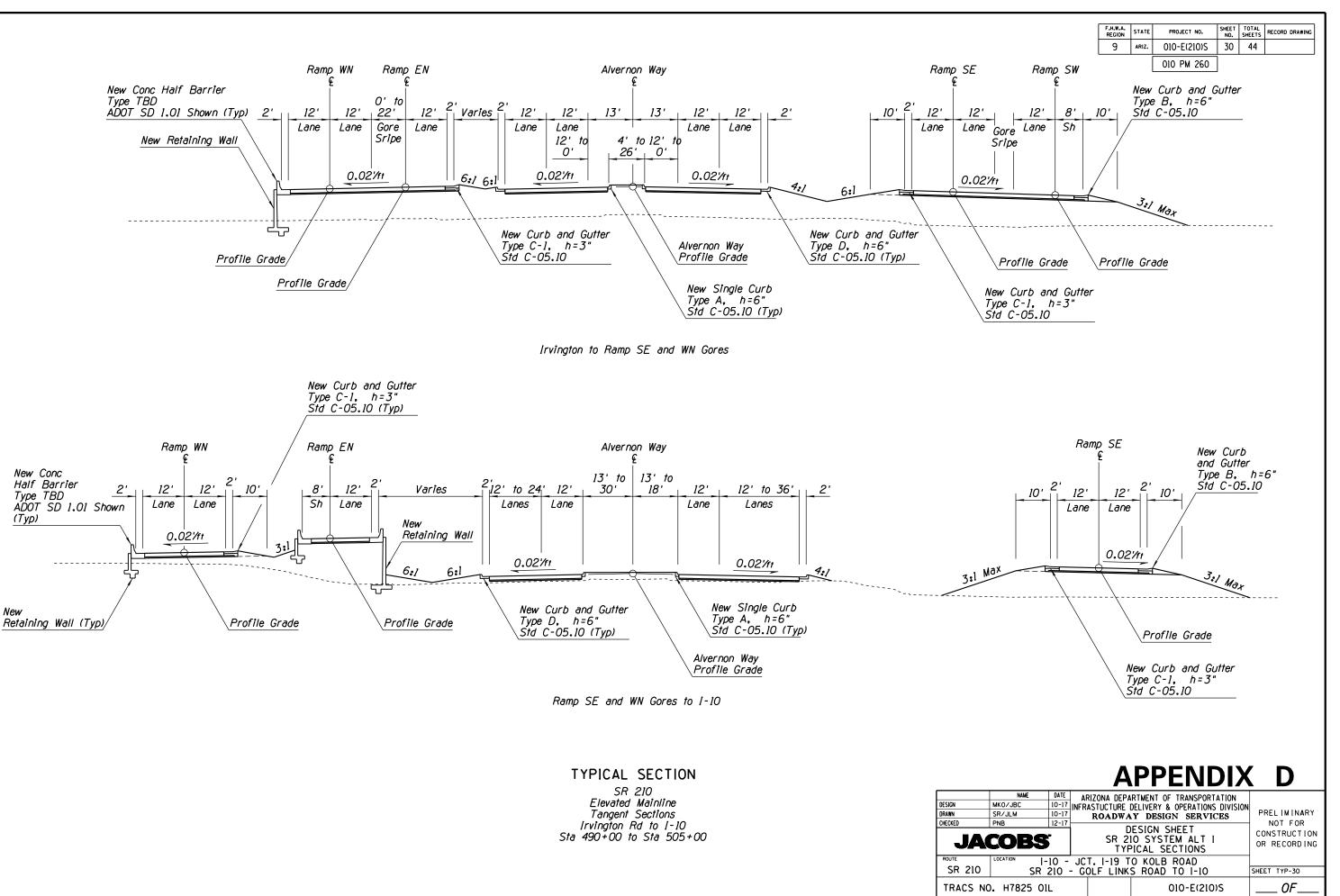




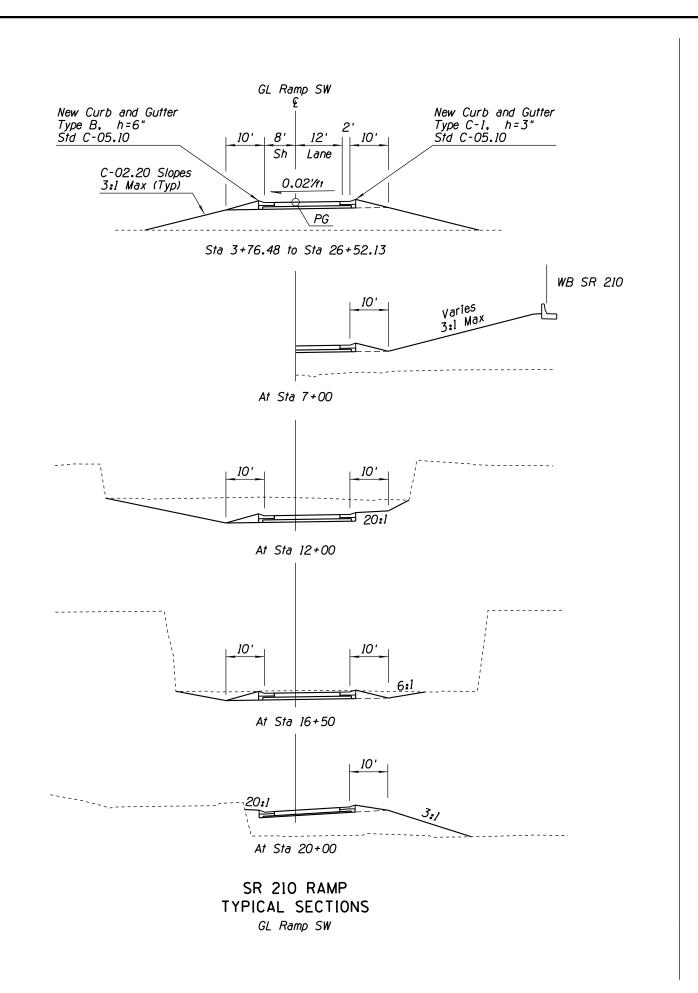
SR 210 Elevated Mainline Superelevated Sections Ajo Ramp C & D Gores to Irvington Rd

| | NAME | DATE | ARIZONA DEPA | RIMENT OF T | RANSPORTATION | | |
|---------|---|-------|---|-------------|---------------|-------------------------------------|--------------|
| DESIGN | MKO/JBC | 10-17 | | | | | |
| DRAWN | SR/JLM | 10-17 | INFRASTUCTURE DELIVERY & OPERATIONS DIVISION ROADWAY DESIGN SERVICES | | | ROADWAY DESIGN SERVICES PRELIMINARY | PREL IMINARY |
| CHECKED | PNB | 12-17 | | NOT FOR | | | |
| | ACOBS | 3 | DESIGN SHEET SR 210 SYSTEM ALT I TYPICAL SECTIONS | | | CONSTRUCTION OR RECORDING | |
| ROUTE | LOCATION | -10 - | JCT. I-19 T | O KOLB R | OAD | | |
| SR 210 | SR 210 SR 210 - GOLF LINKS ROAD TO I-10 | | | | | | |
| TRACS | NO. H7825 C |)IL | | 01 | 0-E(210)S | OF | |

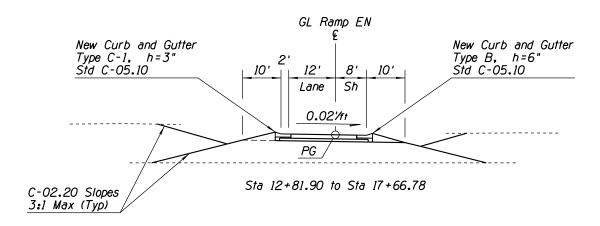


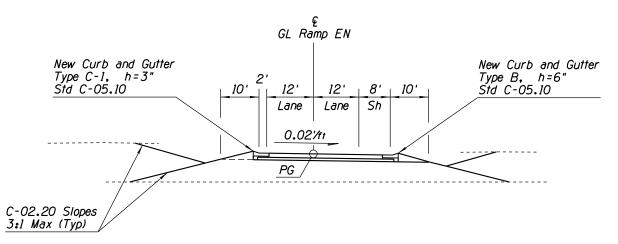


(Typ)



| F.H. | W.A. GION | STATE | PROJECT NO. | SHEET NO. | TOTAL SHEETS | RECORD DRAWING |
|------|--------------|-------|-------------|--------------|-----------------|----------------|
| | 9 | ARIZ. | 010-E(210)S | 31 | 44 | |
| | | | 010 PM 260 |] | | |

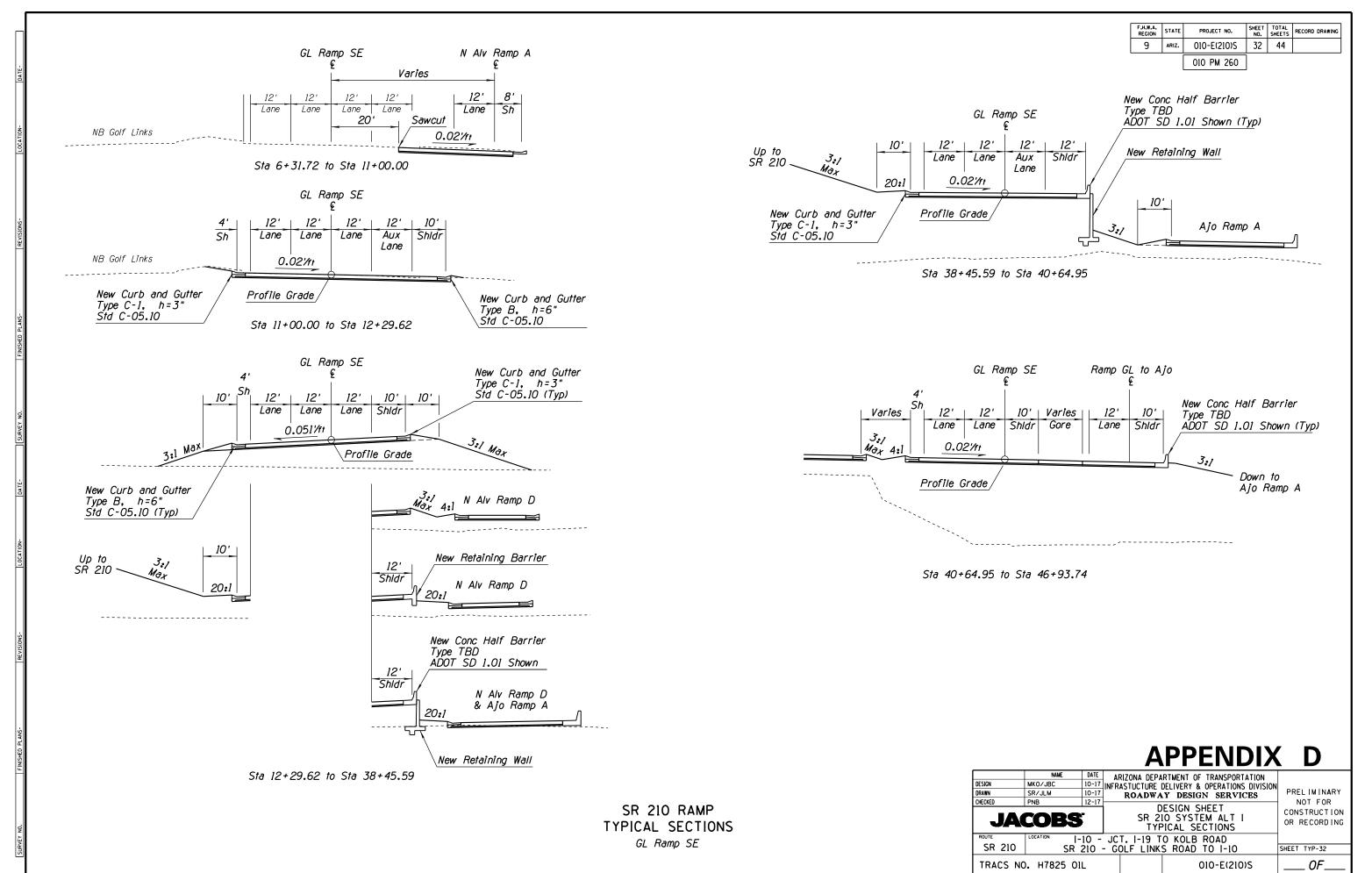


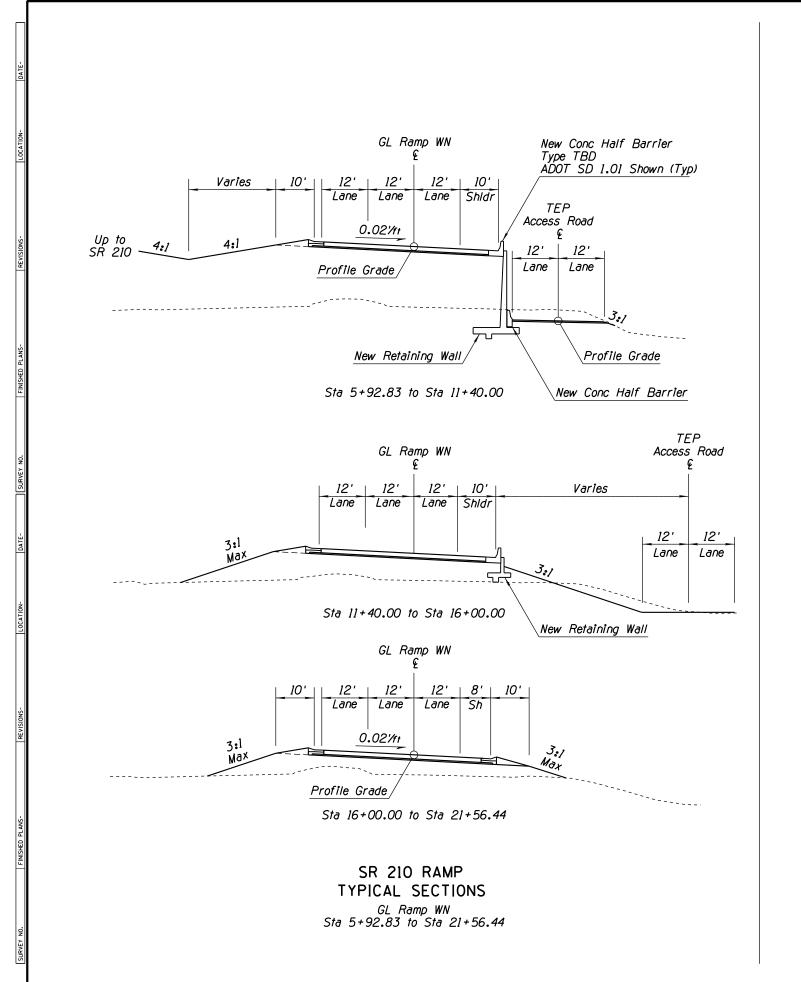


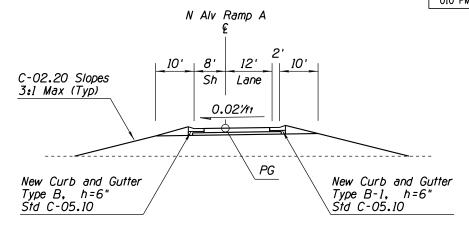
Sta 17+66.78 to Sta 43+69.00

SR 210 RAMP TYPICAL SECTIONS GL Ramp EN

| | NAME | DATE | ARIZONA DEPA | RTMENT OF TRANS | PORTATION | | |
|---------|---|-------|--------------|---|-----------|---------------|--|
| DESIGN | MKO/JBC | 10-17 | | DELIVERY & OPERA | | | |
| DRAWN | SR/JLM | 10-17 | | Y DESIGN SE | | PREL IM INARY | |
| CHECKED | PNB | 12-17 | | NOT FOR | | | |
| JA | JACOBS | | | DESIGN SHEET SR 210 SYSTEM ALT I TYPICAL SECTIONS | | | |
| ROUTE | | -10 - | JCT. I-19 T | O KOLB ROAD | | | |
| SR 210 | SR 210 SR 210 - GOLF LINKS ROAD TO 1-10 | | | | | | |
| TRACS | NO. H7825 O | lL | | 010-E | 210)S | OF | |



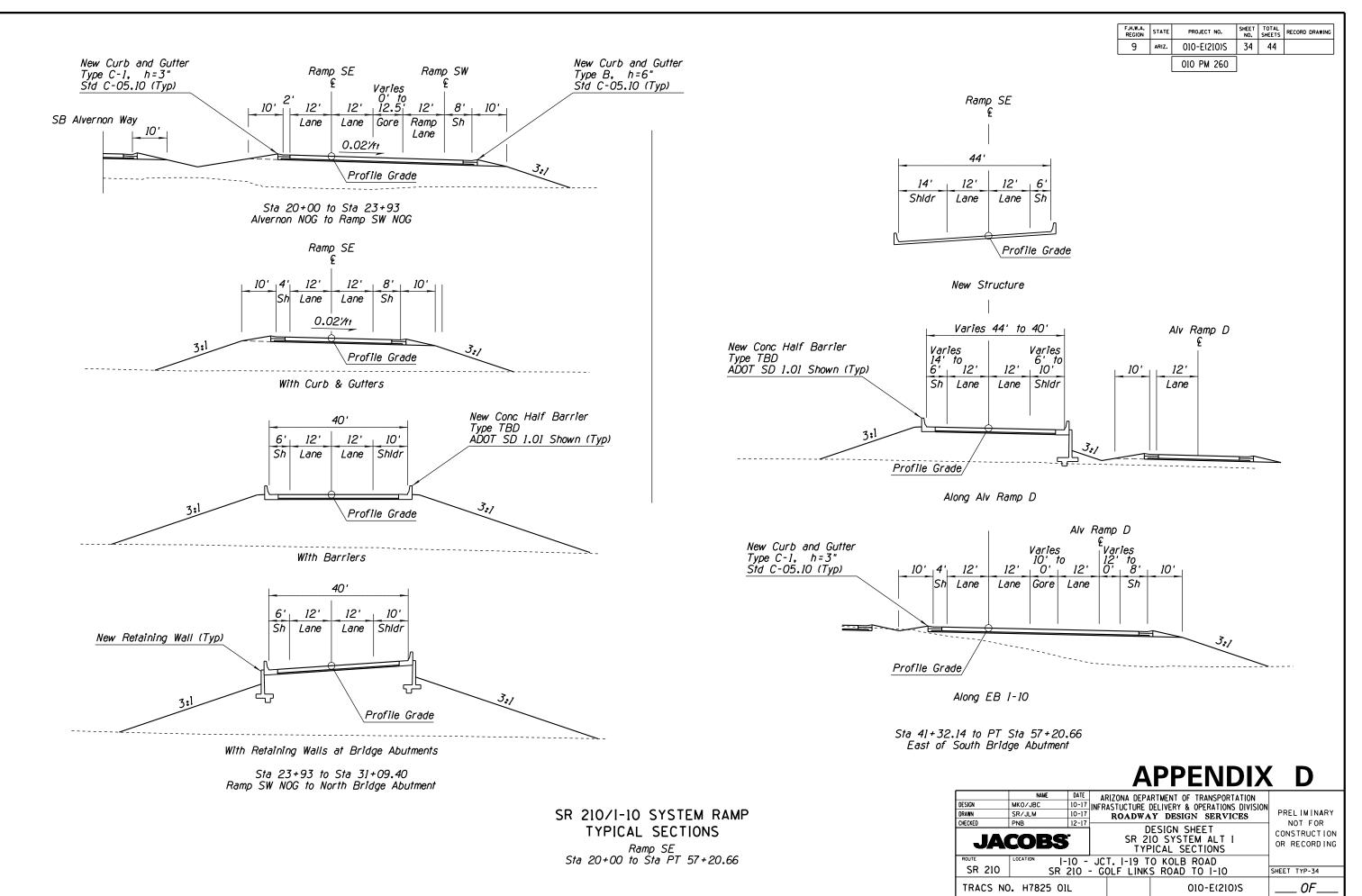


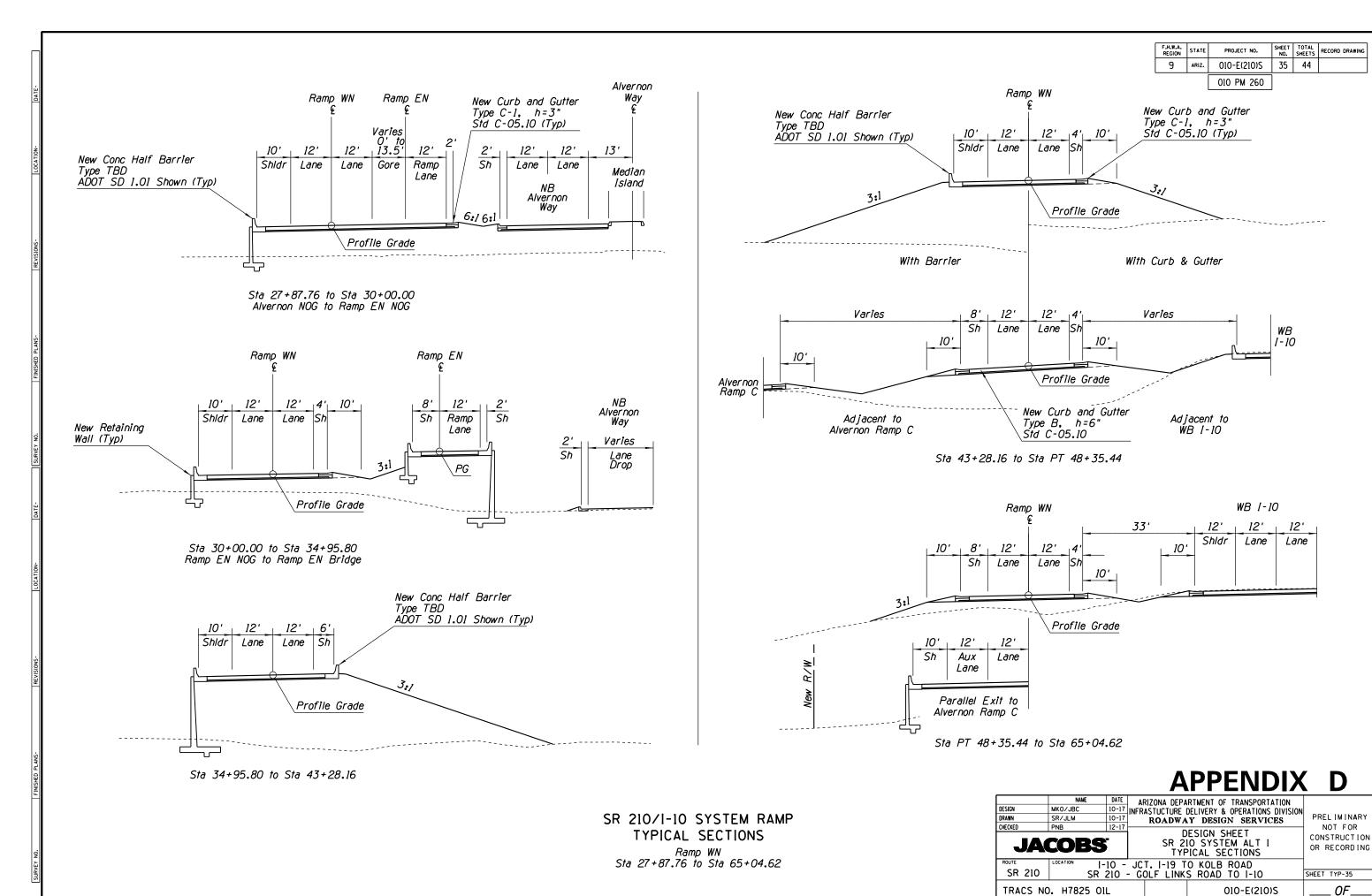


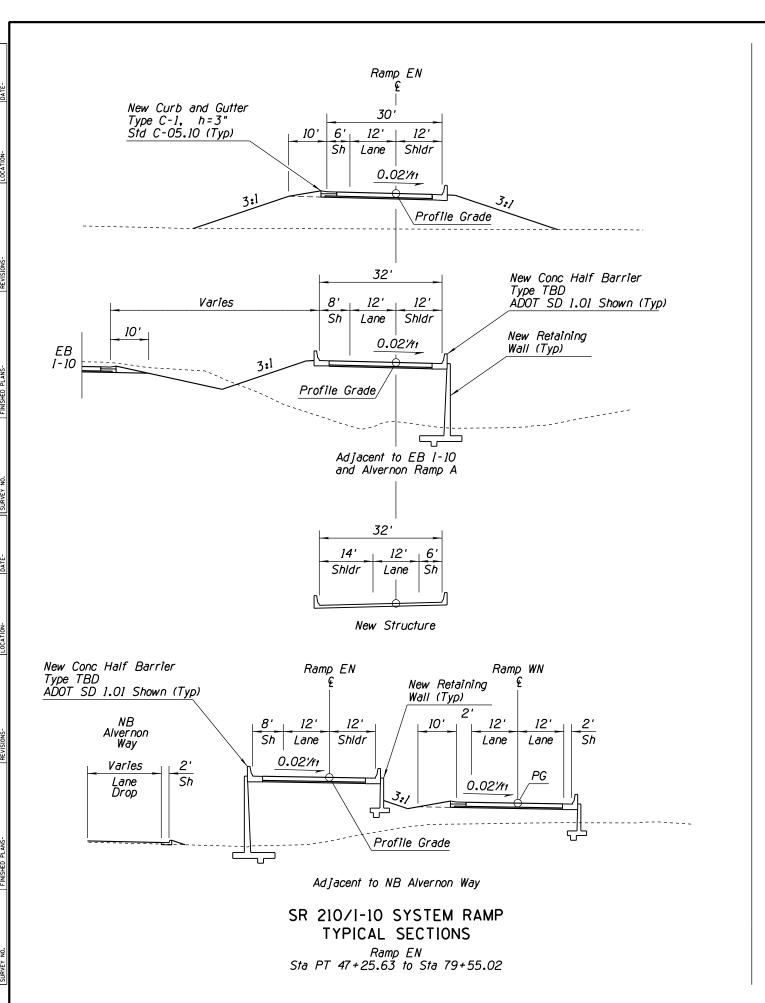
Sta 1+28.65 to Sta 2+32.57

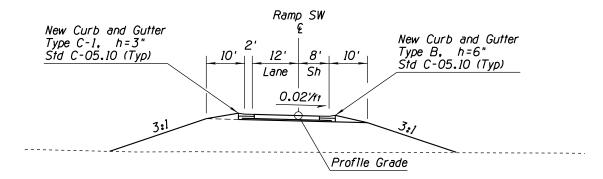
SR 210 RAMP TYPICAL SECTIONS N Alv Ramp A

| DESIGN DRAWN CHECKED | NAME MKO/JBC SR/JLM PNB COBS | 10-17 | ARIZONA DEPARTMENT OF TRANSPORTATION INFRASTUCTURE DELIVERY & OPERATIONS DIVISION ROADWAY DESIGN SERVICES DESIGN SHEET SR 210 SYSTEM ALT I TYPICAL SECTIONS | | PRELIMINARY NOT FOR CONSTRUCTION OR RECORDING | | |
|----------------------|------------------------------|-------|---|-------------|---|--|--|
| ROUTE | LOCATION - | 10 | JCT. I-19 T | O KOLB ROAD | | | |
| SR 210 | | | | | | | |
| TRACS N | O. H7825 OI | L | | 010-E(210)S | OF | | |





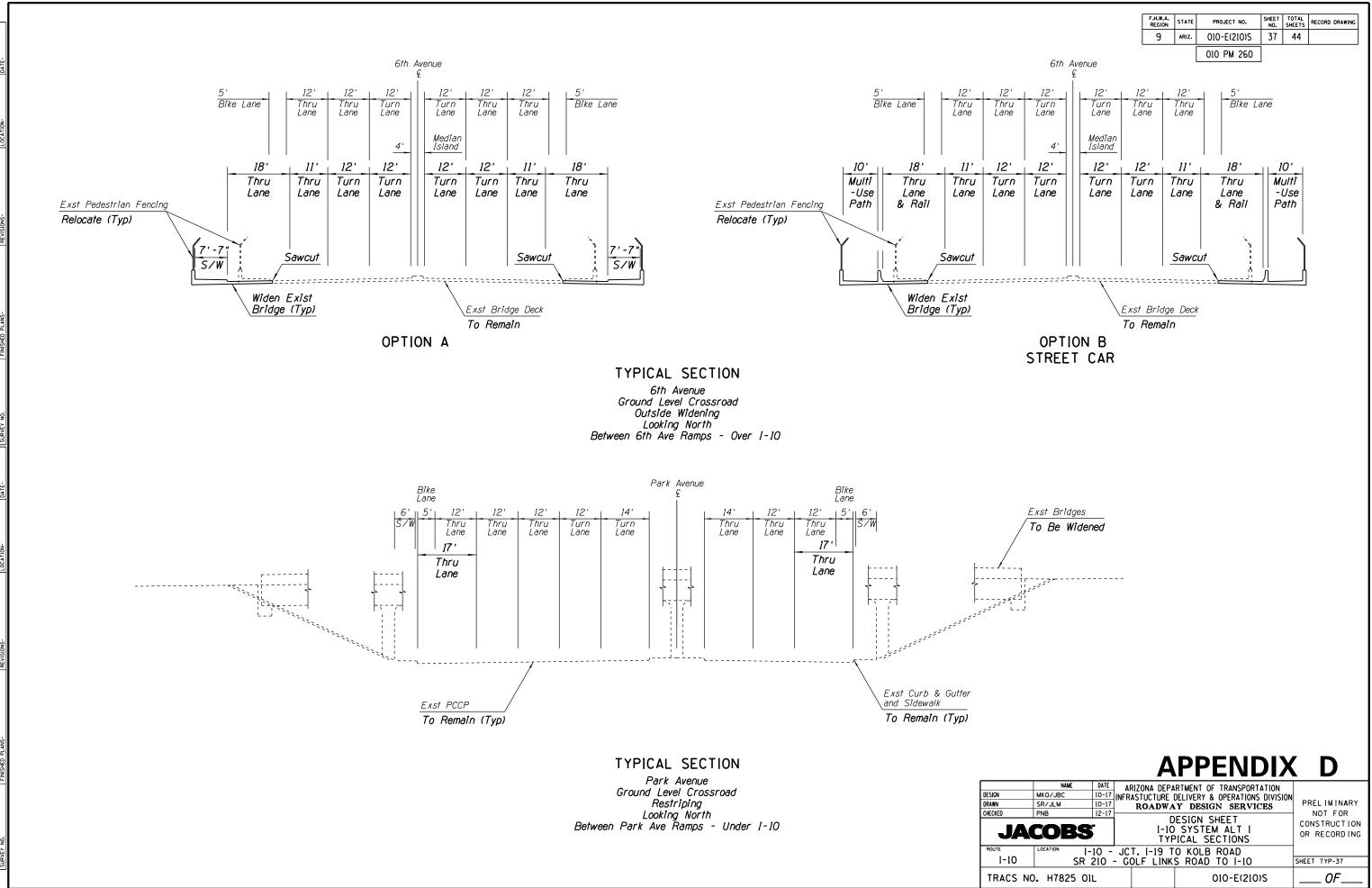


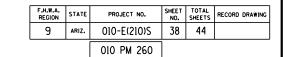


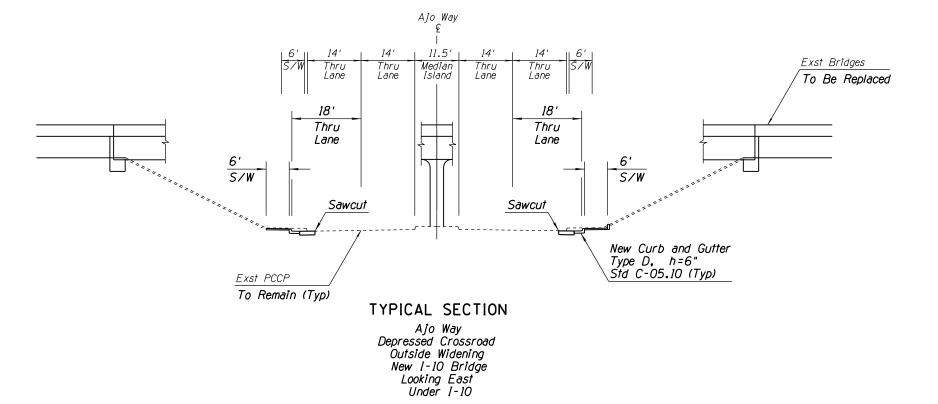
SR 210/I-10 SYSTEM RAMP TYPICAL SECTIONS

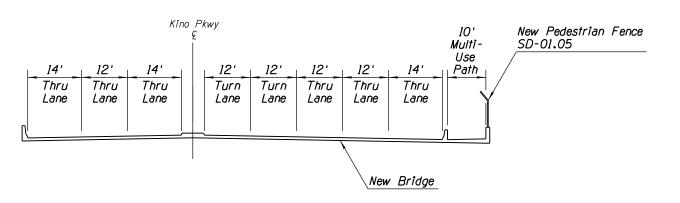
Ramp SW Sta PCC 10+00.00 to Sta PT 23+72.76

| | NAME | DATE | ARIZONA DEPARTMENT OF TRANSPORTATION | | | PREL IMINARY |
|---|-------------|----------|--|-------------|---------|---------------------------|
| DESIGN | MK0/JBC | 10-17 IN | INFRASTUCTURE DELIVERY & OPERATIONS DIVISION ROADWAY DESIGN SERVICES | | | |
| DRAWN | SR/JLM | 10-17 | | | | |
| CHECKED | PNB | 12-17 - | | | NOT FOR | |
| JACOBS | | | DESIGN SHEET SR 210 SYSTEM ALT I TYPICAL SECTIONS | | | CONSTRUCTION OR RECORDING |
| ROUTE | LOCATION [- | 10 | JCT. I-19 T | O KOLB ROAD | | |
| SR 210 SR 210 - GOLF LINKS ROAD TO 1-10 | | | | | | SHEET TYP-36 |
| TRACS NO. H7825 OIL | | | | 010-E(2 | 210)S | OF |



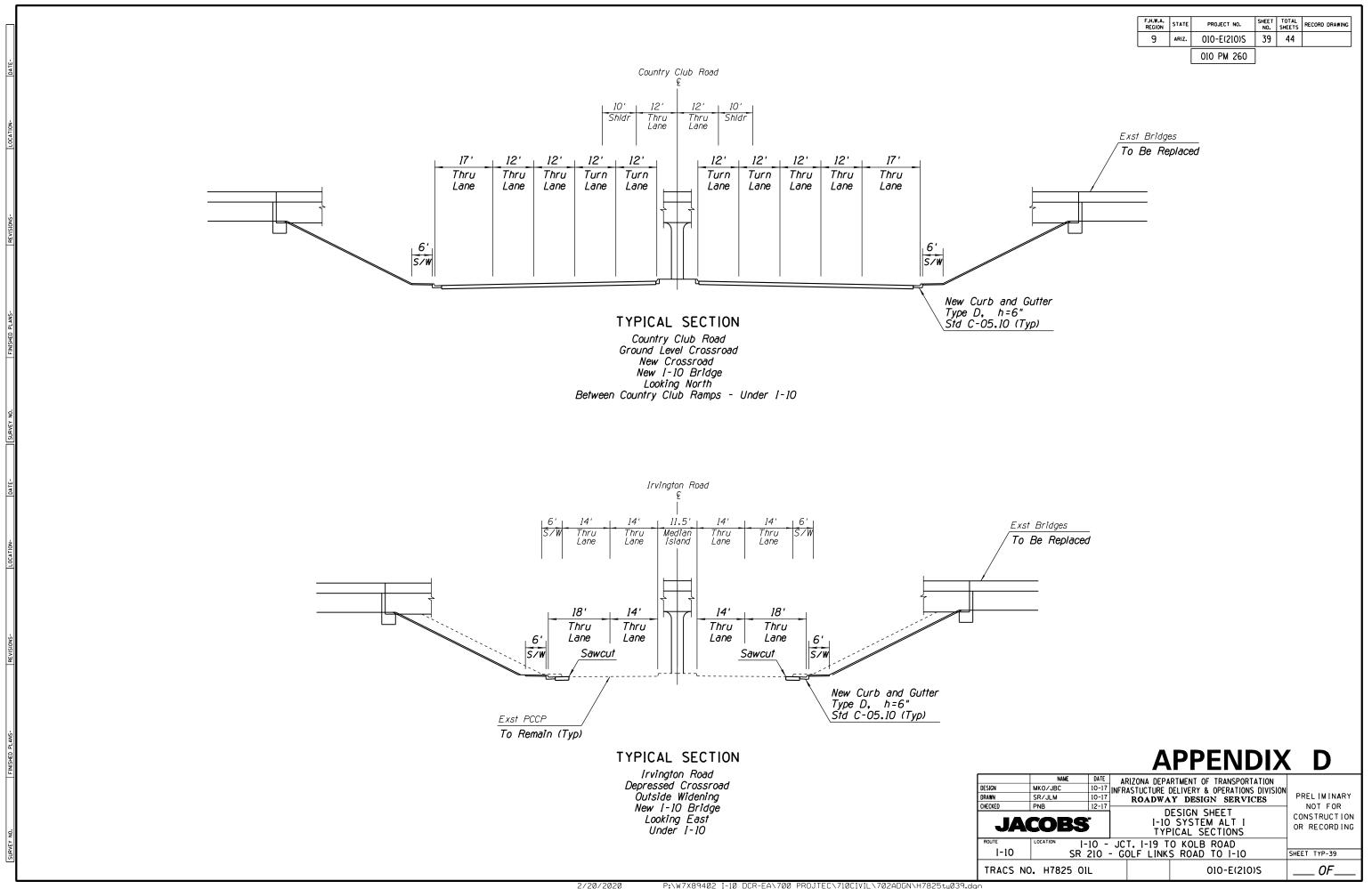


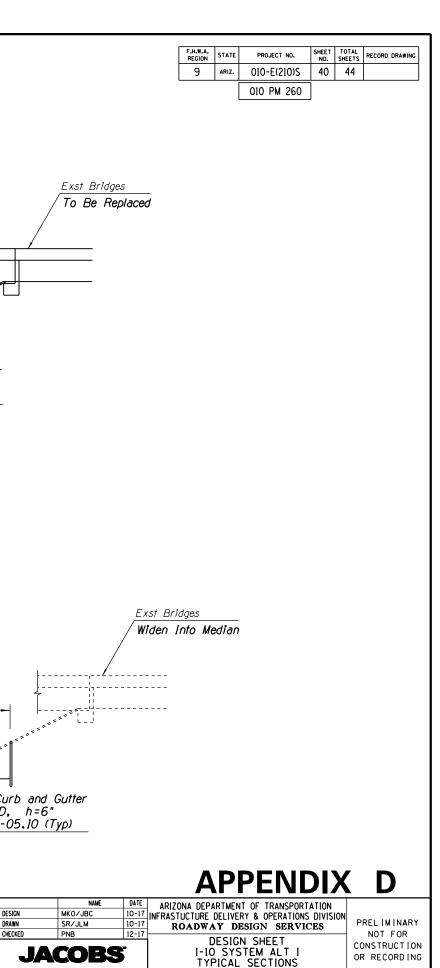




Kino Parkway Elevated Crossroad New Bridge Over I-10 Looking North Between Kino Pkwy Ramps - Over I-10

| | NAME | DATE | ARIZONA DEPA | RTMENT OF TRAN | SPORTATION | |
|---------------------|---|-------|---|-----------------|---|--------------|
| DESIGN | MKO/JBC | 10-17 | | DELIVERY & OPER | | |
| DRAWN | SR/JLM | 10-17 | ROADWAY DESIGN SERVICES | | PRELIMINARY NOT FOR CONSTRUCTION OR RECORDING | |
| CHECKED | PNB | 12-17 | | | | |
| | ACOBS | | DESIGN SHEET I-10 SYSTEM ALT I TYPICAL SECTIONS | | | |
| ROUTE | DUTE LOCATION I-10 - JCT. I-19 TO KOLB ROAD | | | | | |
| - 1 16 | | | | | | SHEET TYP-38 |
| TRACS NO. H7825 OIL | | | | 010-6 | E(210)S | OF |





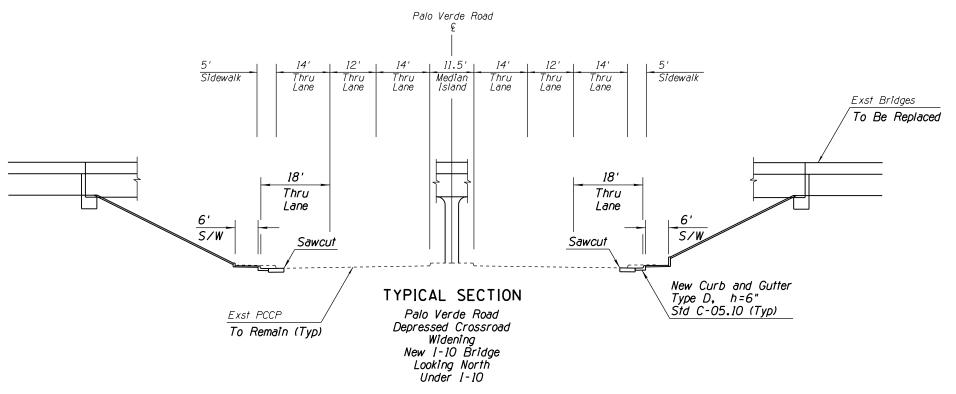
I-10 - JCT. I-19 TO KOLB ROAD SR 210 - GOLF LINKS ROAD TO I-10

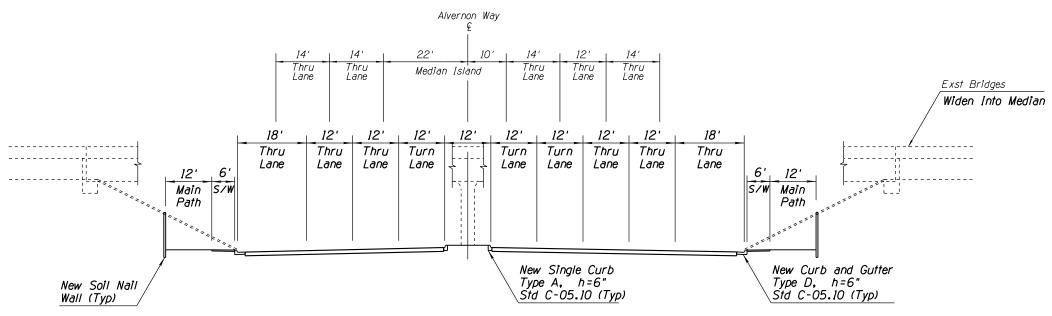
010-E(210)S

TRACS NO. H7825 OIL

SHEET TYP-40

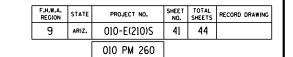
OF_

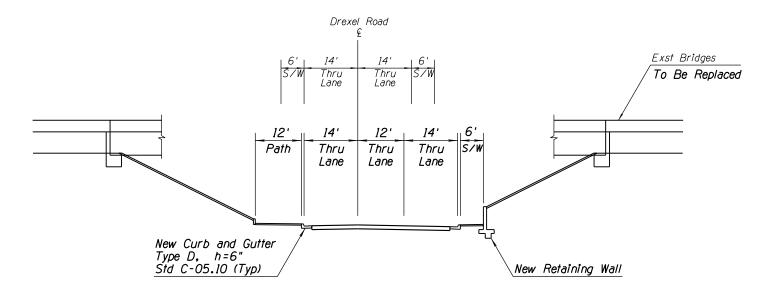




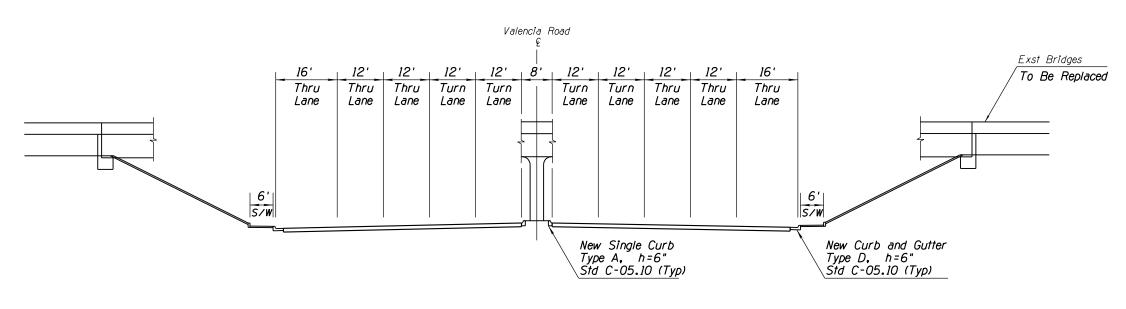
TYPICAL SECTION

Alvernon Way Ground Level Crossroad New Crossroad Widen I-10 Bridge Into Median Looking North Under I-10





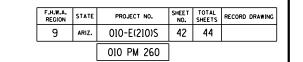
Drexel Road Ground Level Crossroad New Crossroad New I-10 Bridges Looking East Under I-10

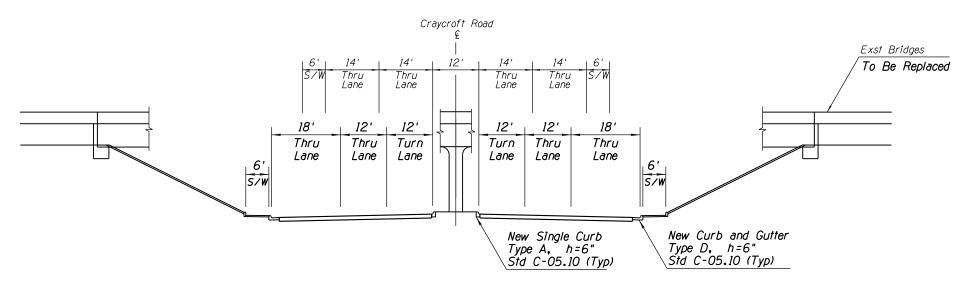


TYPICAL SECTION

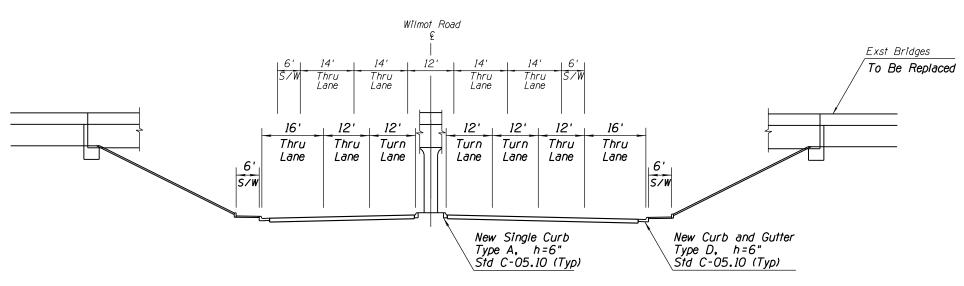
Valencia Road Ground Level Crossroad New Crossroad New I-10 Bridges Looking East Under I-10

| | | | | I I LIVE | / | | |
|----------------------|-------------------------------|---------------------------------|---|------------------------------|------------------|--|--|
| DESIGN DRAWN CHECKED | MKO/JBC SR/JLM PNB | DATE 10-17 10-17 12-17 | ARIZONA DEPARTMENT OF TRANSPORTATION FRASTUCTURE DELIVERY & OPERATIONS DIVISION ROADWAY DESIGN SERVICES | | ION PREL IMINARY | | |
| | ACOBS | | D I-10 TYF | CONSTRUCTION OR RECORDING | | | |
| I-10 | I-IU - JCI. I-I9 IO KOLB ROAD | | | | | | |
| TRACS | NO. H7825 01 | L | | 010-E(210)S | OF | | |





Craycroft Road Ground Level Crossroad New Crossroad New I-10 Bridges Looking North Under I-10



TYPICAL SECTION

Wilmot Road Ground Level Crossroad New Crossroad New I-10 Bridges Looking North Under I-10

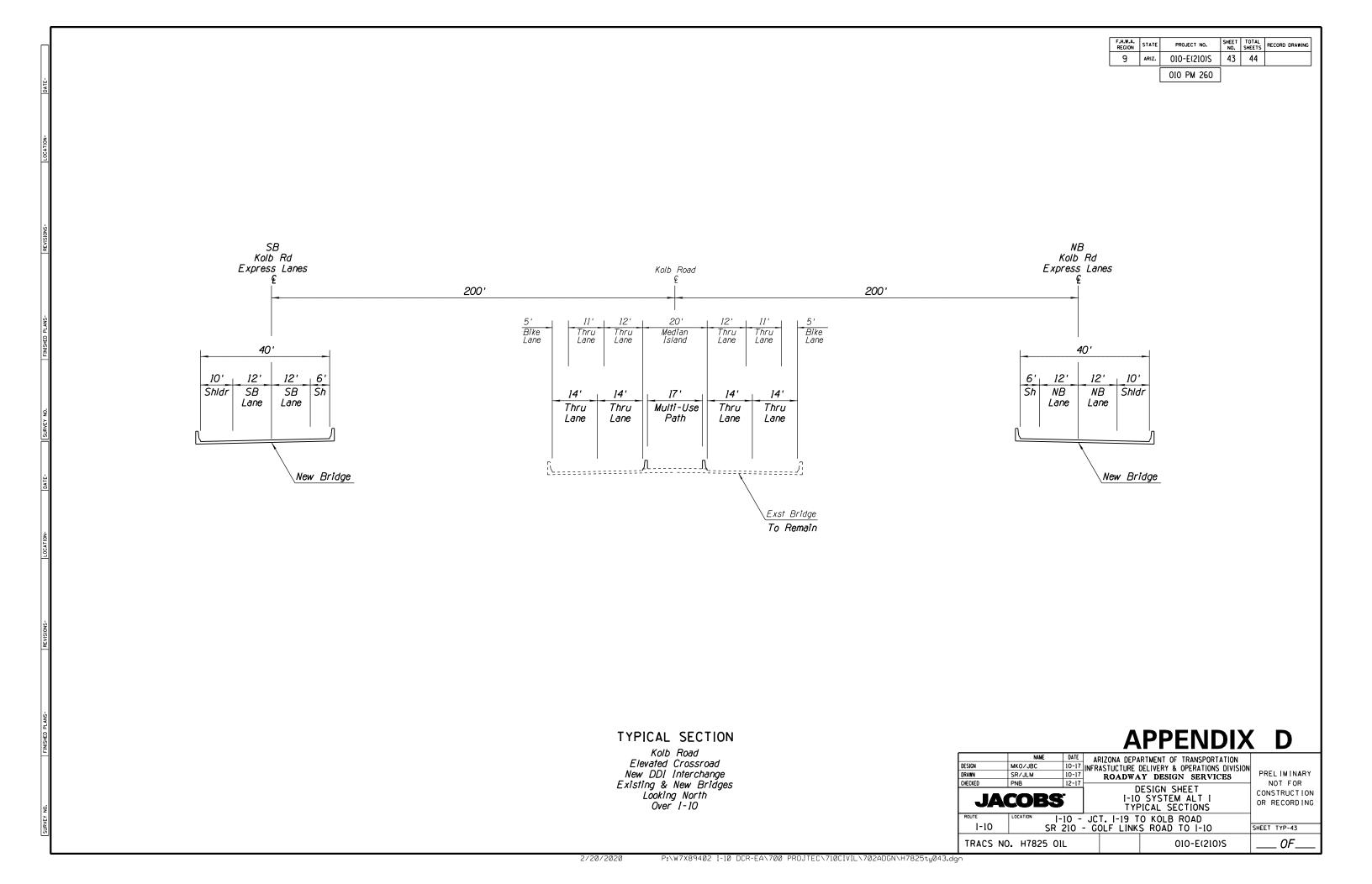
APPENDIX D

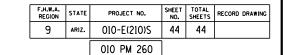
010-E(210)S

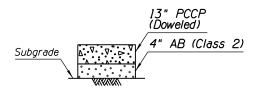
OF_

| | | | 2 | |
|---------|-------------|-----------|---|------------------------------|
| | NAME | DATE | ARIZONA DEPARTMENT OF TRANSPORTATION | |
| DESIGN | MKO/JBC | 10-17 | INFRASTUCTURE DELIVERY & OPERATIONS DIVISION | |
| DRAWN | SR/JLM | 10-17 | ROADWAY DESIGN SERVICES | PREL IMINARY |
| CHECKED | PNB | 12-17 | | NOT FOR |
| | ACOE | BS | DESIGN SHEET I-10 SYSTEM ALT I TYPICAL SECTIONS | CONSTRUCTION OR RECORDING |
| ROUTE | LOCATION | I-10 - | JCT. I-19 TO KOLB ROAD | |
| 1-10 | | SR 210 | - GOLF LINKS ROAD TO I-10 | SHEET TYP-42 |

TRACS NO. H7825 OIL

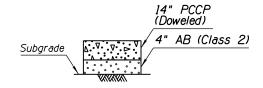






Total Thickness = 17"
SECTION NO. 1

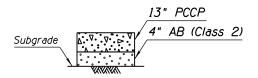
I-10 Mainline (I-19 TI to SR 210)



Total Thickness = 18"

SECTION NO. 2

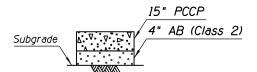
I-10 Mainline (SR 210 to Kolb TI)



Total Thickness = 17"

SECTION NO. 3

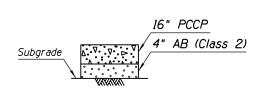
SR 210 Mainline & Ramps



Total Thickness = 19"

SECTION NO. 4

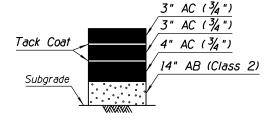
I-10 Ramps (I-19 TI to Kino TI)



Total Thickness = 20"

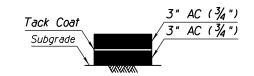
SECTION NO. 5

I-10 Ramps (Kino TI to Kolb TI)



Total Thickness = 24"

SECTION NO. 6



Total Thickness = 6"

SECTION NO. 7

I-10 Interim AC

ALTERNATIVE I - PAVEMENT STRUCTURAL SECTIONS

| DESIGN DRAWN | MKO/JBC SR/JLM | 10-17 | ARIZONA DEPA INFRASTUCTURE I ROADWA | PRELIMINARY NOT FOR | |
|--------------------|-------------------|-------|---|------------------------------|----|
| JACOBS 12-17 | | | I-10 PAVEMENT | CONSTRUCTION OR RECORDING | |
| ROUTE | SHEET TYP-44 | | | | |
| TRACS NO H7825 OIL | | | | 010-F(210)S | OF |